Development Consent

Section 4.38 of the Environmental Planning & Assessment Act 1979

The Independent Planning Commission of NSW grants consent to the development application referred to in Schedule 1, subject to the conditions in Schedules 2 to 4.

These conditions are required to:

- prevent, minimise and/or offset any adverse environmental impacts of the development;
- set standards and performance measures for acceptable environmental performance; and
- provide for the ongoing environmental management of the development.

Member of the Commission	Member of the Commission	Member of the Commission	
Sydney	2020		
SCHEDULE 1			
Application Number:	SSD 9874		
Applicant:	FRV Services Australia Pty Ltd		
Consent Authority:	Independent Planning Commission		
Land:	See Appendix 2		
Development:	Walla Walla Solar Farm	Walla Walla Solar Farm	

TABLE OF CONTENTS

DEFINITIONS	3
SCHEDULE 2	5
ADMINISTRATIVE CONDITIONS	5
	5
Obligation to Minimise Harm to the Environment Terms of Consent	ว 5
Upgrading of Solar Panels and Ancillary Infrastructure	5
Structural Adequacy	5
Demolition	5
Protection of Public Infrastructure	5
Operation of Plant and Equipment	6
Subdivision	6
Community Enhancement	6
SCHEDULE 3	7
ENVIRONMENTAL CONDITIONS - GENERAL	7
Batteries	7
Transport	7
Landscaping	8
Land Management	9
Biodiversity	9
Amenity	10
Heritage	11
Soil and Water	11
Hazards	12
Waste	13
Accommodation and Employment Strategy	13
Decommissioning and Rehabilitation	13
SCHEDULE 4	14
ENVIRONMENTAL MANAGEMENT AND REPORTING	14
Environmental Management	14
Notifications	14
Independent Environmental Audit	15
Access to Information	15
APPENDIX 1: GENERAL LAYOUT OF DEVELOPMENT	17
APPENDIX 2: SCHEDULE OF LANDS	18
APPENDIX 3: GENERAL TERMS OF VPA OFFER	19
APPENDIX 4 SUBDIVISION PLAN	20
APPENDIX 5: OVER-DIMENSIONAL AND HEAVY VEHICLE ACCESS ROUTE RESTRICTIONS	21
APPENDIX 6: ABORIGINAL HERITAGE ITEMS	22

Aboriginal stakeholders registered for cultural heritage consultation for the Aboriginal stakeholders development Ancillary infrastructure All project infrastructure with the exception of solar panels, including but not limited to collector substations, switching stations, permanent offices, battery storage and site compounds, electricity transmission lines and internal roads. Applicant FRV Services Australia Pty Ltd, or any person who seeks to carry out the development approved under this consent Battery storage Large scale energy storage system Biodiversity Conservation Division within the Department Cessation of operations Operation of the development has ceased for a continuous period of 12 months Conditions of this consent Conditions contained in Schedules 1 to 4 inclusive Construction The construction of the development, including but not limited to, the carrying out of any earthworks on site and the construction of solar panels and any ancillary infrastructure (but excludes road upgrades or maintenance works to the public road network, building/road dilapidation surveys, installation of fencing, artefact survey and/or salvage, overhead line safety marking and geotechnical drilling and/or surveying) Council Greater Hume Shire Council Decommissioning The removal of solar panels and ancillary infrastructure and/or rehabilitation of the site Department Department of Planning, Industry and Environment Development The development as described in the EIS **Development footprint** The area within the site on which the components of the project will be constructed (shown in Appendix 1) **DPIE** Water Water Group within the Department The Environmental Impact Statement for Walla Walla Solar Farm dated October 2019, the Submissions Report dated 1 April 2020, the Amendment Report dated 1 April 2020, additional information provided by the Applicant to the Department dated 27 April 2020, 26 May 2020 and 11 September 2020. EP&A Act Environmental Planning and Assessment Act 1979 **EP&A Regulation** Environmental Planning and Assessment Regulation 2000 Feasible Feasible relates to engineering considerations and what is practical to build or implement FRNSW Fire and Rescue NSW Heavy vehicle A vehicle that has a combined Gross Vehicle Mass or Aggregate Trailer Mass of more than 4.5 tonnes Heritage NSW Heritage NSW division within Department of Premier and Cabinet Heritage item An item as defined under the Heritage Act 1977 and/or an Aboriginal Object or Aboriginal Place as defined under the National Parks and Wildlife Act 1974 Incident A set of circumstances that causes or threatens to cause material harm to the environment Material harm Is harm that: involves actual or potential harm to the health or safety of human beings or to ecosystems that is not trivial: or results in actual or potential loss or property damage of an amount, or amounts in aggregate, exceeding \$10,000 (such loss includes the reasonable costs and expenses that would be incurred in taking all reasonable and practicable measures to prevent, mitigate or make good harm to the environment Minister Minister for Planning and Public Spaces, or delegate Implement all reasonable and feasible mitigation measures to reduce the Minimise impacts of the development Non-compliance An occurrence, set of circumstances or development that is a breach of this consent but is not an incident Operation The operation of the development, but does not include commissioning, trials of equipment or the use of temporary facilities Over-dimensional vehicle Over-mass and/or over-size/length vehicles POEO Act Protection of the Environment Operations Act 1997 Public infrastructure Linear and related infrastructure that provides services to the general public, such as roads, railways, water supply, drainage, sewerage, gas supply, electricity, telephone, telecommunications, irrigation channels, drainage channels

DEFINITIONS

BCD

EIS

Reasonable

Rehabilitation

RFS Secretary Site Temporary facilities

TfNSW Upgrading

Vehicle movement VPA Reasonable relates to the application of judgement in arriving at a decision, taking into account: mitigation benefits, cost of mitigation versus benefits provided, community views and the nature and extent of potential improvements The restoration of land disturbed by the development to a good condition, to ensure it is safe, stable and non-polluting Rural Fire Service Secretary of the Department, or nominee As shown in Appendix 1 and listed in Appendix 2

Temporary facilities used for the construction, upgrading and/or decommissioning of the development, including but not limited to temporary site offices and compounds, materials storage compounds, maintenance workshops, material stockpiles, laydown areas and parking spaces Transport for New South Wales

The augmentation and/or replacement of solar panels and ancillary infrastructure on site (excluding maintenance) in accordance with the conditions of this consent

One vehicle entering and leaving the site Voluntary Planning Agreement

NSW Government Planning, Industry and Environment

SCHEDULE 2 ADMINISTRATIVE CONDITIONS

OBLIGATION TO MINIMISE HARM TO THE ENVIRONMENT

1. In meeting the specific environmental performance criteria established under this consent, the Applicant must implement all reasonable and feasible measures to prevent and/or minimise any material harm to the environment that may result from the construction, operation, upgrading or decommissioning of the development.

TERMS OF CONSENT

- 2. The Applicant must carry out the development:
 - (a) generally in accordance with the EIS; and
 - (b) in accordance with the conditions of this consent.

Note: The general layout of the development is shown in Appendix 1.

- 3. If there is any inconsistency between the above documents, the most recent document must prevail to the extent of the inconsistency. However, the conditions of this consent must prevail to the extent of any inconsistency.
- 4. The Applicant must comply with any requirement/s of the Secretary arising from the Department's assessment of:
 - (a) any strategies, plans or correspondence that are submitted in accordance with this consent;
 - (b) any reports, reviews or audits commissioned by the Department regarding compliance with this consent; and
 - (c) the implementation of any actions or measures contained in these documents.

UPGRADING OF SOLAR PANELS AND ANCILLARY INFRASTRUCTURE

5. The Applicant may upgrade the solar panels and ancillary infrastructure on site provided these upgrades remain within the approved development footprint of the site. Prior to carrying out any such upgrades, the Applicant must provide revised layout plans and project details of the development to the Secretary incorporating the proposed upgrades.

STRUCTURAL ADEQUACY

6. The Applicant must ensure that all new buildings and structures, and any alterations or additions to existing buildings and structures, are constructed in accordance with the relevant requirements of the *Building Code of Australia*.

Notes:

- Under Part 6 of the EP&A Act, the Applicant is required to obtain construction and occupation certificates for the development.
- Part 8 of the EP&A Regulation sets out the requirements for the certification of the development.

DEMOLITION

7. The Applicant must ensure that all demolition work on site is carried out in accordance with Australian Standard AS 2601-2001: The Demolition of Structures, or its latest version.

PROTECTION OF PUBLIC INFRASTRUCTURE

- 8. Unless the Applicant and the applicable authority agree otherwise, the Applicant must:
 - (a) repair, or pay the full costs associated with repairing, any public infrastructure that is damaged by the development; and
 - (b) relocate, or pay the full costs associated with relocating, any public infrastructure that needs to be relocated as a result of the development.

This condition does not apply to the upgrade and maintenance of the road network, which is expressly provided for in the conditions of this consent.

OPERATION OF PLANT AND EQUIPMENT

- 9. The Applicant must ensure that all plant and equipment used on site, or in connection with the development, is:
 - (a) maintained in a proper and efficient condition; and
 - (b) operated in a proper and efficient manner.

SUBDIVISION

10. The Applicant may subdivide the site as identified in Appendix 4 and in accordance with the requirements of the EP&A Act and EP&A Regulation.

Notes:

- Under Part 6 of the EP&A Act, the Applicant is required to obtain a subdivision certificate for a plan of subdivision.
- Division 6.4 of Part 6 of the EP&A Act sets out the application requirements for subdivision certificates.

COMMUNITY ENHANCEMENT

- 11. Prior to commencement of construction, unless otherwise agreed by the Secretary, the Applicant must enter into a VPA with Council in accordance with:
 - (a) Division 7.1 of Part 7 of the EP&A Act; and
 - (b) the terms of the letter of offer dated 11 September 2020, summarised in Appendix 3.

SCHEDULE 3 ENVIRONMENTAL CONDITIONS – GENERAL

BATTERIES

Battery Storage Restriction

1. Battery storage is not permitted on the project site.

Note: This condition does not prevent the Applicant from seeking to lodge a separate development application or modify this consent to permit battery storage in the future.

TRANSPORT

Over-Dimensional and Heavy Vehicle Restrictions

- 2. The Applicant must ensure that the:
 - (a) development does not generate more than:
 - · 45 heavy vehicle movements a day during construction, upgrading and decommissioning;
 - 9 over-dimensional vehicle movements during construction, upgrading and decommissioning; and
 - 5 heavy vehicle movements a day during operations;
 - on the public road network; and
 - (b) length of any vehicles (excluding over-dimensional vehicles) used for the development does not exceed 26 metres,

unless the Secretary agrees otherwise.

3. The Applicant must keep accurate records of the number of over-dimensional and heavy vehicles entering or leaving the site each day for the duration of the project.

Access Route

4. All over-dimensional and heavy vehicles associated with the development must travel to and from the site via Olympic Highway and Benambra Road, as identified in the figure in Appendix 5.

Note: The Applicant is required to obtain relevant permits under the Heavy Vehicle National Law (NSW) for the use of over-dimensional vehicles on the road network.

Site Access

- 5. All vehicles associated with the development must enter and exit the site via the Main Access point on Benambra Road, as identified in Appendix 1.
- 6. Over-dimensional vehicles transporting substation components may also use the Substation Access point on Benambra Road, as identified in Appendix 1.

Road Upgrades

- 7. Unless the Secretary agrees otherwise, prior to commencing construction the Applicant must construct:
 - (a) the Main Access point and Substation Access point on Benambra Road, as identified in Appendix
 1, with Rural Property Access type treatments and to cater for the largest vehicle accessing the site;
 - (b) four vehicle crossing access points on Schneiders Road, as identified in Appendix 1;
 - (c) the access points stipulated in (a) and (b) above:
 - in accordance with the Austroads Guide to Road Design (as amended by TfNSW supplements); and
 - to the satisfaction of Council.

Road Maintenance

- 8. The Applicant must:
 - (a) undertake an independent dilapidation survey to assess the:
 - existing condition of Benambra Road and Schneiders Road on the transport route, prior to construction, upgrading or decommissioning works; and
 - condition of Benambra Road and Schneiders Road on the transport route, following construction, upgrading or decommissioning works;
 - (b) repair Benambra Road and Schneiders Road on the transport route if dilapidation surveys identify that the road has been damaged during construction, upgrading or decommissioning works;

in consultation with the relevant roads authority, to the satisfaction of the Secretary.

Operating Conditions

- 9. The Applicant must ensure:
 - (a) the internal roads are constructed as all-weather roads;
 - (b) there is sufficient parking on site for all vehicles, and no parking occurs on the public road network in the vicinity of the site;
 - (c) the capacity of the existing roadside drainage network is not reduced;
 - (d) all vehicles are loaded and unloaded on site, and enter and leave the site in a forward direction; and
 - (e) development-related vehicles leaving the site are in a clean condition to minimise dirt being tracked onto the sealed public road network.

Traffic Management Plan

- 10. Prior to commencing construction, the Applicant must prepare a Traffic Management Plan for the development in consultation with TfNSW, Council and Hurricane Hill Hardrock Quarry, and to the satisfaction of the Secretary in writing. This plan must include:
 - (a) details of the transport route to be used for all development-related traffic;
 - (b) details of the road upgrade works required by condition 7 of Schedule 3 of this consent;
 - (c) details of the measures that would be implemented to minimise traffic impacts during construction, upgrading or decommissioning works, including:
 - details of the dilapidation surveys required by condition 8 of Schedule 3 of this consent
 - temporary traffic controls, including detours and signage;
 - notifying the local community about development-related traffic impacts;
 - procedures for receiving and addressing complaints from the community about developmentrelated traffic;
 - minimising potential cumulative traffic impacts with other State significant development projects in the area, including other nearby solar farms and Hurricane Hill Quarry;
 - minimising potential for conflict with school buses and other road users as far as practicable, including preventing queuing on the public road network;
 - minimising dirt tracked onto the public road network from development-related traffic;
 - details of the employee shuttle bus service, including pick-up and drop-off points and associated parking arrangements for construction workers, and measures to encourage employee use of this service;
 - encouraging car-pooling or ride sharing by employees;
 - scheduling of haulage vehicle movements to minimise convoy length or platoons;
 - responding to local climate conditions that may affect road safety such as fog, dust, wet weather and flooding;
 - responding to any emergency repair or maintenance requirements; and
 - a traffic management system for managing over-dimensional vehicles;
 - (d) a driver's code of conduct that addresses:
 - driver fatigue;
 - procedures to ensure that drivers adhere to the designated transport routes and speed limits; and
 - procedures to ensure that drivers implement safe driving practices;
 - (e) a program to ensure drivers working on the development receive suitable training on the code of conduct and any other relevant obligations under the Traffic Management Plan.

Following the Secretary's approval, the Applicant must implement the Traffic Management Plan.

LANDSCAPING

Vegetation Buffer

- 11. The Applicant must establish and maintain a vegetation buffer (landscape screening) at the locations outlined in the figure in Appendix 1 to the satisfaction of the Secretary. The landscape screening must:
 - (a) be planted prior to commencing construction;
 - (b) be comprised of species that are endemic to the area;
 - (c) minimise views from receivers R1a, R1b, R2 and R5a within 3 years of commencing operations;
 - (d) be designed and maintained in accordance with RFS's *Planning for Bushfire Protection 2019* (or equivalent); and
 - (e) be properly maintained with appropriate weed management,

unless the Secretary agrees otherwise.

Landscaping Plan

- 12. Prior to commencing construction, the Applicant must prepare a detailed Landscaping Plan for the development in consultation with receivers R1a, R1b, R2 and R5a, to the satisfaction of the Secretary in writing. This plan must include:
 - (a) a description of measures that would be implemented to ensure that the vegetated buffers achieve the objectives of condition 11 (a) (e), above;
 - (b) a program to monitor and report the effectiveness of these measures; and
 - (c) details of who would be responsible for monitoring, reviewing and implementing the plan; and timeframes for the completion of actions.

Following the Secretary's approval, the Applicant must implement the Landscaping Plan.

LAND MANAGEMENT

- 13. The Applicant must maintain the agricultural land capability of the site, including:
 - (a) establishing the ground cover of the site within 3 months following completion of any construction or upgrading;
 - (b) properly maintaining the ground cover with appropriate perennial species and weed management; and
 - (c) maintaining grazing within the development footprint, where practicable, unless the Secretary agrees otherwise.

BIODIVERSITY

Vegetation Clearance

14. The Applicant must not clear any native vegetation or fauna habitat located outside the approved disturbance areas described in the EIS.

Biodiversity Offsets

15. Prior to commencing construction, the Applicant must retire biodiversity credits of a number and class specified in Table 1 and Table 2 below, unless the Secretary agrees otherwise.

The retirement of these credits must be carried out in accordance with the *NSW Biodiversity Offsets Scheme* and can be achieved by:

- (a) acquiring or retiring 'biodiversity credits' within the meaning of the *Biodiversity Conservation Act* 2016;
- (b) making payments into an offset fund that has been developed by the NSW Government; or
- (c) funding a biodiversity conservation action that benefits the entity impacted and is listed in the ancillary rules of the biodiversity offset scheme.

 Table 1: Ecosystem Credit Requirements

Vegetation Community	PCT ID	Credits Required
River Red Gum herbaceous grassy very tall open forest wetland	5	28
Western Grey Box tall grassy woodland	76	298
Blakely's Red Gum – Yellow Box grassy tall woodland	277	13
Riparian Blakely's Red Gum – box – shrub – sedge – grass tall open forest	278	2

Table 2: Species Credit Requirements

Species Credit Species	Credits Required
Squirrel Glider (Petaurus norfolcensis)	182
Little Eagle (Hieraatus morphnoides)	135
Southern Myotis (Myotis macropus)	97
Pine Donkey Orchid (Diurus tricolor)	77

Biodiversity Management Plan

- 16. Prior to commencing construction, the Applicant must prepare a Biodiversity Management Plan for the development in consultation with BCD, and to the satisfaction of the Secretary in writing. This plan must:
 - (a) include a description of the measures and timeframes that would be implemented for:
 - protecting vegetation and fauna habitat outside the approved disturbance areas;
 - managing the remnant vegetation and fauna habitat on site;
 - minimising clearing and avoiding unnecessary disturbance of vegetation that is associated with the construction and operation of the development;

- minimising the impacts to fauna on site and implementing fauna management protocols;
- avoiding the removal of hollow-bearing trees during spring to avoid the main breeding period for hollow-dependent fauna;
- rehabilitating and revegetating temporary disturbance areas with species that are endemic to the area;
- maximising the salvage of vegetative and soil resources within the approved disturbance area for beneficial reuse in the enhancement or the rehabilitation of the site; and
- controlling weeds, feral pests and pathogens;
- (b) include a program to monitor and report on the effectiveness of mitigation measures; and
- (c) include details of who would be responsible for monitoring, reviewing and implementing the plan.

Following the Secretary's approval, the Applicant must implement the Biodiversity Management Plan.

Note: If the biodiversity credits are retired via a Biodiversity Stewardship Agreement, then the Biodiversity Management Plan does not need to include any of the matters that are covered under the Biodiversity Stewardship Agreement.

AMENITY

Construction, Upgrading and Decommissioning Hours

- 17. Unless the Secretary agrees otherwise, the Applicant may only undertake road upgrades, construction, upgrading or decommissioning activities between:
 - (a) 7 am to 6 pm Monday to Friday;
 - (b) 8 am to 1 pm Saturdays; and
 - (c) at no time on Sundays and NSW public holidays.

The following construction, upgrading or decommissioning activities may be undertaken outside these hours without the approval of the Secretary:

- activities that are inaudible at non-associated receivers;
- the delivery of materials as requested by the NSW Police Force or other authorities for safety reasons; or
- emergency work to avoid the loss of life, property and/or material harm to the environment.

Noise

18. The Applicant must minimise the noise generated by any construction, upgrading or decommissioning activities on site in accordance with the best practice requirements outlined in the *Interim Construction Noise Guideline* (DECC, 2009), or its latest version.

Dust

19. The Applicant must minimise the dust generated by the development.

Visual

- 20. The Applicant must:
 - (a) minimise the off-site visual impacts of the development, including the potential for any glare or reflection;
 - (b) ensure the visual appearance of all ancillary infrastructure (including paint colours) blends in as far as possible with the surrounding landscape; and
 - (c) not mount any advertising signs or logos on site, except where this is required for identification or safety purposes.

Lighting

- 21. The Applicant must:
 - (a) minimise the off-site lighting impacts of the development; and
 - (b) ensure that any external lighting associated with the development:
 - is installed as low intensity lighting (except where required for safety or emergency purposes);
 - does not shine above the horizontal; and
 - complies with Australian/New Zealand Standard AS/NZS 4282:2019 Control of Obtrusive Effects of Outdoor Lighting, or its latest version.

HERITAGE

Protection of Heritage Items

22. The Applicant must ensure the development does not cause any direct or indirect impacts on the Aboriginal heritage items identified in Table 1 of Appendix 6 or any Aboriginal heritage items located outside the approved development footprint.

Prior to carrying out any development that could directly or indirectly impact the heritage items identified in Table 2 of Appendix 6, the Applicant must salvage and relocate the item/s that would be impacted to a suitable alternative location, in accordance with the *Code of Practice for Archaeological Investigation of Aboriginal Objects in NSW* (DECCW, 2010), or its latest version.

Note: The location of the Aboriginal heritage items referred to in this condition are shown in the figure in Appendix 6.

Heritage Management Plan

- 23. Prior to carrying out any development that could directly or indirectly impact the heritage items identified in Appendix 6, the Applicant must prepare a Heritage Management Plan for the development to the satisfaction of the Secretary in writing. This plan must:
 - (a) be prepared by suitably qualified and experienced persons whose appointment has been endorsed by the Secretary in writing;
 - (b) be prepared in consultation with Heritage NSW and Aboriginal Stakeholders;
 - (c) include a description of the measures that would be implemented for:
 - protecting the Aboriginal heritage items identified in Table 1 of Appendix 6 or items located outside the approved development footprint, including fencing off the Aboriginal heritage items prior to carrying out any development that could directly or indirectly impact the heritage items identified in Table 2 of Appendix 6;
 - salvaging and relocating the Aboriginal heritage items located within the approved development footprint, as identified in Table 2 of Appendix 6;
 - a contingency plan and reporting procedure if:
 - previously unidentified heritage items are found; or
 - Aboriginal skeletal material is discovered;
 - ensuring workers on site receive suitable heritage inductions prior to carrying out any development on site, and that records are kept of these inductions; and
 - ongoing consultation with Aboriginal stakeholders during the implementation of the plan; and
 - (d) include a program to monitor and report on the effectiveness of these measures and any heritage impacts of the project.

Following the Secretary's approval, the Applicant must implement the Heritage Management Plan.

SOIL AND WATER

Water Supply

24. The Applicant must ensure that it has sufficient water for all stages of the development, and if necessary, adjust the scale of the development to match its available water supply.

Note: Under the Water Act 1912 and/or the Water Management Act 2000, the Applicant is required to obtain the necessary water licences for the development.

Water Pollution

25. The Applicant must ensure that the development does not cause any water pollution, as defined under Section 120 of the POEO Act.

Operating Conditions

- 26. The Applicant must:
 - (a) minimise any soil erosion associated with the construction, upgrading or decommissioning of the development in accordance with the relevant requirements in the *Managing Urban Stormwater: Soils and Construction* (Landcom, 2004) manual, or its latest version;
 - (b) ensure the solar panels and ancillary infrastructure (including security fencing) are designed, constructed and maintained to reduce impacts on surface water, localised flooding and groundwater at the site;
 - (c) ensure the solar panels and ancillary infrastructure are designed, constructed and maintained to avoid causing any erosion on site; and
 - (d) ensure all works are undertaken in accordance with the *Guidelines for Controlled Activities on Waterfront Land* (NRAR, 2018), or its latest version, unless DPIE Water agrees otherwise.

HAZARDS

Safety Management Study required

27. Prior to commencing the construction, unless the Secretary agrees otherwise, the Applicant must prepare a Safety Management Study for the development, in consultation with the owner of the gas pipeline and to the satisfaction of the Secretary. The study must include an assessment of potential electrical hazards, and must be consistent with the *Australian Standard 2885 for Pipelines – Gas and Liquid Petroleum* and *Australian Standard 4853-2012 – Electrical Hazards on Metallic Pipelines.*

Following the Secretary's approval, the Applicant must implement the measures described in the Safety Management Study.

Storage and Handling of Dangerous Goods

- 28. The Applicant must store and handle all chemicals, fuels and oils used on-site in accordance with:
 - (a) the requirements of all relevant Australian Standards; and
 - (b) the NSW EPA's Storing and Handling of Liquids: Environmental Protection Participants Handbook if the chemicals are liquids.

In the event of an inconsistency between the requirements listed from (a) to (b) above, the most stringent requirement must prevail to the extent of the inconsistency.

Operating Conditions

- 29. The Applicant must:
 - (a) minimise the fire risks of the development, including managing vegetation fuel loads on-site;
 - (b) ensure that the development:
 - includes at least a 10 metre defendable space around the perimeter of the solar array area that permits unobstructed vehicle access;
 - manages the defendable space and solar array areas as an Asset Protection Zone;
 - complies with the relevant asset protection requirements in the RFS's *Planning for Bushfire Protection 2019 (or equivalent)* and *Standards for Asset Protection Zones;*
 - is suitably equipped to respond to any fires on site including provision of a 40,000 litre water supply tank fitted with a 65 mm Storz fitting and a FRNSW compatible suction connection located adjacent to an internal access road;
 - (c) assist the RFS and emergency services as much as practicable if there is a fire in the vicinity of the site; and
 - (d) notify the relevant local emergency management committee following construction of the development, and prior to commencing operations.

Emergency Plan

- 30. Prior to commencing construction, the Applicant must develop and implement a comprehensive Emergency Plan and detailed emergency procedures for the development, to the satisfaction of FRNSW and the RFS. The Applicant must keep two copies of the plan on-site in a prominent position adjacent to the site entry points at all times. The plan must:
 - (a) be consistent with the RFS's *Planning for Bushfire Protection 2019* (or equivalent);
 - (b) identify the fire risks and hazards and detailed measures for the development to prevent or mitigate fires igniting;
 - (c) list works that should not be carried out during a total fire ban
 - (d) include availability of fire suppression equipment, access and water;
 - (e) include procedures for the storage and maintenance of any flammable materials;
 - (f) detail access provisions for emergency vehicles and contact details for both a primary and alternative site contact who may be reached 24/7 in the event of an emergency;
 - (g) include a figure showing site infrastructure, Asset Protection Zone and the on-site water supply tank;
 - (h) include location of hazards (physical, chemical and electrical) that may impact on fire fighting operations and procedures to manage identified hazards during fire fighting operations;
 - (i) include details of the location, management and maintenance of the Asset Protection Zone and who is responsible for the maintenance and management of the Asset Protection Zone;
 - (j) include bushfire emergency management planning; and
 - (k) include details of the how RFS would be notified, and procedures that would be implemented, in the event that:
 - there is a fire on-site or in the vicinity of the site;
 - there are any activities on site that would have the potential to ignite surrounding vegetation; or
 - there are any proposed activities to be carried out during a bushfire danger period.

Following approval, the Applicant must implement the Emergency Plan.

WASTE

- 31. The Applicant must:
 - (a) minimise the waste generated by the development;
 - (b) classify all waste generated on site in accordance with the EPA's *Waste Classification Guidelines* 2014 (or its latest version);
 - (c) store and handle all waste on site in accordance with its classification;
 - (d) not receive or dispose of any waste on site; and
 - (e) remove all waste from the site as soon as practicable, and ensure it is reused, recycled or sent to an appropriately licensed waste facility for disposal.

ACCOMMODATION AND EMPLOYMENT STRATEGY

- 32. Prior to commencing construction, the Applicant must prepare an Accommodation and Employment Strategy for the development in consultation with Council, and to the satisfaction of the Secretary. This strategy must:
 - (a) propose measures to ensure there is sufficient accommodation for the workforce associated with the development;
 - (b) consider the cumulative impacts associated with other State significant development projects in the area;
 - (c) investigate options for prioritising the employment of local workers for the construction and operation of the development, where feasible; and
 - (d) include a program to monitor and review the effectiveness of the strategy over the life of the development, including regular monitoring and review during construction.

Following the Secretary's approval, the Applicant must implement the Accommodation and Employment Strategy.

DECOMMISSIONING AND REHABILITATION

33. Within 18 months of the cessation of operations, unless the Secretary agrees otherwise, the Applicant must rehabilitate the site to the satisfaction of the Secretary. This rehabilitation must comply with the objectives in Table 3.

Table 5. Renabilitation Objectives	
Feature	Objective
Site	 Safe, stable and non-polluting Minimise the visual impact of any above ground ancillary infrastructure agreed to be retained for an alternative use
Solar farm infrastructure	 To be decommissioned and removed, unless the Secretary agrees otherwise
Land use	 Restore land capability to pre-existing use (at least Class 4 Land Capability)
Community	Ensure public safety at all times.

Table 3: Rehabilitation Objectives

SCHEDULE 4 ENVIRONMENTAL MANAGEMENT AND REPORTING

ENVIRONMENTAL MANAGEMENT

Environmental Management Strategy

- 1. Prior to commencing construction, the Applicant must prepare an Environmental Management Strategy for the development to the satisfaction of the Secretary. This strategy must:
 - (a) provide the strategic framework for environmental management of the development;
 - (b) identify the statutory approvals that apply to the development;
 - (c) describe the role, responsibility, authority and accountability of all key personnel involved in the environmental management of the development;
 - (d) describe the procedures that would be implemented to:
 - keep the local community and relevant agencies informed about the operation and environmental performance of the development;
 - receive, handle, respond to, and record complaints;
 - resolve any disputes that may arise;
 - respond to any non-compliance;
 - respond to emergencies; and
 - (e) include:
 - references to any plans approved under the conditions of this consent; and
 - a clear plan depicting all the monitoring to be carried out in relation to the development.

Following the Secretary's approval, the Applicant must implement the Environmental Management Strategy.

Revision of Strategies, Plans and Programs

- 2. The Applicant must:
 - (a) update the strategies, plans or programs required under this consent to the satisfaction of the Secretary prior to carrying out any upgrading or decommissioning activities on site; and
 - (b) review and, if necessary, revise the strategies, plans or programs required under this consent to the satisfaction of the Secretary within 1 month of the:
 - submission of an incident report under condition 7 of Schedule 4;
 - submission of an audit report under condition 9 of Schedule 4; or
 - any modification to the conditions of this consent.

Updating and Staging of Strategies, Plans or Programs

3. With the approval of the Secretary, the Applicant may submit any strategy, plan or program required by this consent on a progressive basis.

To ensure the strategies, plans or programs under the conditions of this consent are updated on a regular basis, the Applicant may at any time submit revised strategies, plans or programs to the Secretary for approval.

With the agreement of the Secretary, the Applicant may prepare any revised strategy, plan or program without undertaking consultation with all the parties referred to under the relevant condition of this consent.

Notes:

- While any strategy, plan or program may be submitted on a progressive basis, the Applicant must ensure that all development being carried out on site is covered by suitable strategies, plans or programs at all times.
- If the submission of any strategy, plan or program is to be staged, then the relevant strategy, plan or program must clearly describe the specific stage to which the strategy, plan or program applies, the relationship of this stage to any future stages, and the trigger for updating the strategy, plan or program.

NOTIFICATIONS

Notification of Department

4. Prior to commencing the construction, operations, upgrading or decommissioning of the development or the cessation of operations, the Applicant must notify the Department in writing via the Major Projects website portal of the date of commencement, or cessation, of the relevant phase.

If any of these phases of the development are to be staged, then the Applicant must notify the Department in writing prior to commencing the relevant stage, and clearly identify the development that would be carried out during the relevant stage.

Final Layout Plans

5. Prior to commencing construction, the Applicant must submit detailed plans of the final layout of the development to the Department via the Major Projects website, including details on the siting of solar panels and ancillary infrastructure, via the Major Projects website.

Work as Executed Plans

6. Prior to commencing operations, or following the upgrades of any solar panels or ancillary infrastructure, the Applicant must submit work as executed plans of the development to the Department via the Major Projects website.

Incident Notification

7. The Department must be notified in writing via the Major Projects website portal immediately after the Applicant becomes aware of an incident. The notification must identify the development (including the development application number and the name of the development if it has one), and set out the location and nature of the incident.

Non-Compliance Notification

8. The Department must be notified via the Major Projects website portal within 7 days after the Applicant becomes aware of any non-compliance with the conditions of this consent. The notification must identify the development and the application number for it, set out the condition of consent that the development is non-compliant with, the way in which it does not comply and the reasons for the non- compliance (if known) and what actions have been done, or will be, undertaken to address the non- compliance.

INDEPENDENT ENVIRONMENTAL AUDIT

- 9. The Applicant must commission and pay the full cost of Independent Environmental Audits of the development. The audits must:
 - (a) be prepared in accordance with the relevant *Independent Audit Post Approval* requirements (DPIE 2020);
 - (b) be led and conducted by a suitably qualified, experienced and independent expert/s whose appointment has been endorsed by the Secretary;
 - (c) be prepared, unless otherwise agreed by the Secretary:
 - (i) within 3 months of commencing construction;
 - (ii) within 3 months of commencement of operations; and
 - (iii) as directed by the Secretary;
 - (d) be carried out in consultation with the relevant agencies;
 - (e) assess whether the development complies with the relevant requirements in this consent, and any strategy, plan or program required under this consent; and
 - (f) recommend appropriate measures or actions to improve the environmental performance of the development and any strategy, plan or program required under this consent.

Within 3 months of commencing an Independent Environmental Audit, or unless otherwise agreed by the Secretary, a copy of the audit report must be submitted to the Secretary, and any other NSW agency that requests it, together with a response to any recommendations contained in the audit report, and a timetable for the implementation of the recommendations.

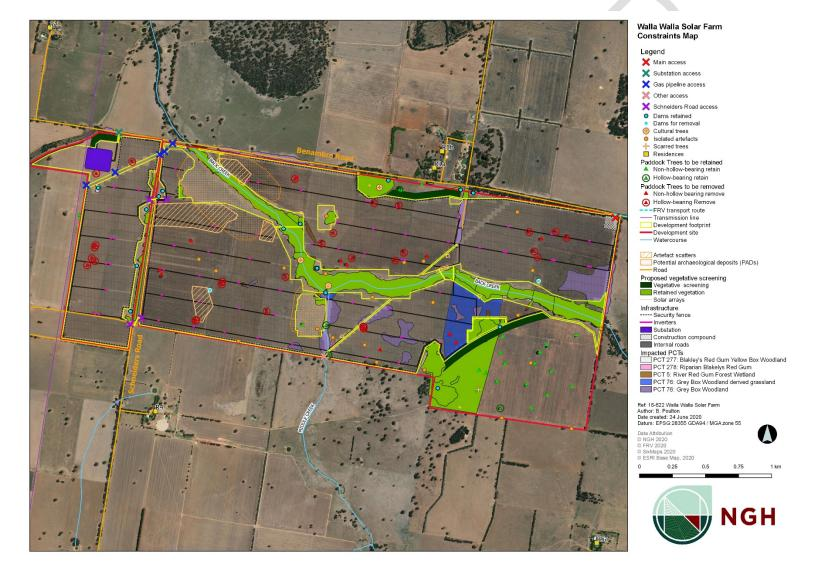
The recommendations of the Independent Environmental Audit must be implemented to the satisfaction of the Secretary.

ACCESS TO INFORMATION

- 10. The Applicant must:
 - (a) make the following information publicly available on its website as relevant to the stage of the development:
 - the EIS;
 - the final layout plans for the development;
 - current statutory approvals for the development;
 - approved strategies, plans or programs required under the conditions of this consent;
 - the proposed staging plans for the development if the construction, operation or decommissioning of the development is to be staged;
 - how complaints about the development can be made;
 - a complaints register;
 - compliance reports;

- any independent environmental audit, and the Applicant's response to the recommendations in any audit; and •
- any other matter required by the Secretary; and keep this information up to date.
- (b)

APPENDIX 1: GENERAL LAYOUT OF DEVELOPMENT



APPENDIX 2: SCHEDULE OF LANDS

Lot Number	Deposit Plan (DP)
16	
17	
20	
21	
87	753735
88	100100
89	
108	
109	
118	
3	253113
1	1069452
1	933189
А	376389

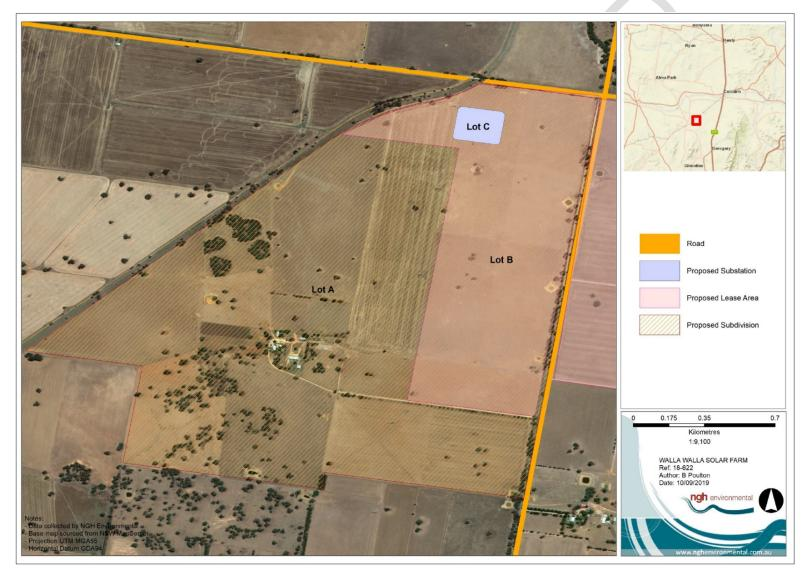
Note: The project site will also be taken to include any crown land and road reserves contained within the project site.

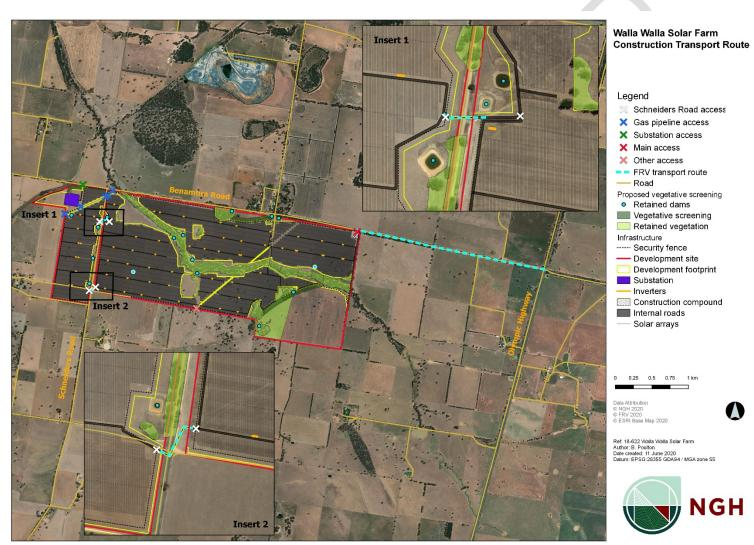
APPENDIX 3: GENERAL TERMS OF THE APPLICANT'S VPA OFFER

The VPA must include provisions for the payment, collection, management and distribution of the contributions under the agreement, with a focus on funding community enhancement in the area surrounding the project site.

Council	Payment Details
Greater Hume Shire Council	Lump sum payment of \$700,000, to be paid at the commencement of construction of the project. Additionally, an annual contribution of \$50,000 for community projects (adjusted annually for a 2% CPI increase from the date of financial close of the first stage of the development) for 30 years, commencing on the date on which the development begins 'operation' and ceasing when the development is 'decommissioned' in accordance with the definitions within this consent.

APPENDIX 4 SUBDIVISION PLAN





APPENDIX 5: OVER-DIMENSIONAL AND HEAVY VEHICLE ACCESS ROUTE RESTRICTIONS

APPENDIX 6: ABORIGINAL HERITAGE ITEMS

Table 1: Aboriginal heritage items - avoid impacts

Item name	Item Name
Walla Walla SF AFT 6	Walla Walla SF IF 20
Walla Walla SF AFT 7	Walla Solar Farm 495495
Walla Walla SF IF 1	Walla Solar Farm 497946
Walla Walla SF IF 4	Walla Solar Farm 496602
Walla Walla SF IF 7	Walla Solar Farm 497199
Walla Walla SF IF 9	Walla Solar Farm 496812
Walla Walla SF IF 13	Walla Walla PAD 1
Walla Walla SF IF 14	Walla Walla PAD 2
Walla Walla SF IF 15	
* Refer to the Figure in this Appendix to identify items Table 2: Aboriginal heritage items – salvage	
Item name	Item Name

Item name	Item Name
Walla Walla SF AFT 1	Walla Walla SF IF 6
Walla Walla SF AFT 2	Walla Walla SF IF 8
Walla Walla SF AFT 3	Walla Walla SF IF 10
Walla Walla SF AFT 4	Walla Walla SF IF 11
Walla Walla SF AFT 5	Walla Walla SF IF 12
Walla Walla SF AFT 8	Walla Walla SF IF 16
Walla Walla SF AFT 9	Walla Walla SF IF 17
Walla Walla SF AFT 10	Walla Walla SF IF 18
Walla Walla SF AFT 11	Walla Walla SF IF 19
Walla Walla SF IF 2	Walla Walla SF IF 21
Walla Walla SF IF 3	Walla Walla SF IF 22
Walla Walla SF IF 5	Walla Walla SF IF 23

* Only items located within the development footprint are to be salvaged (refer to the Figure in this Appendix to identify items)

K

