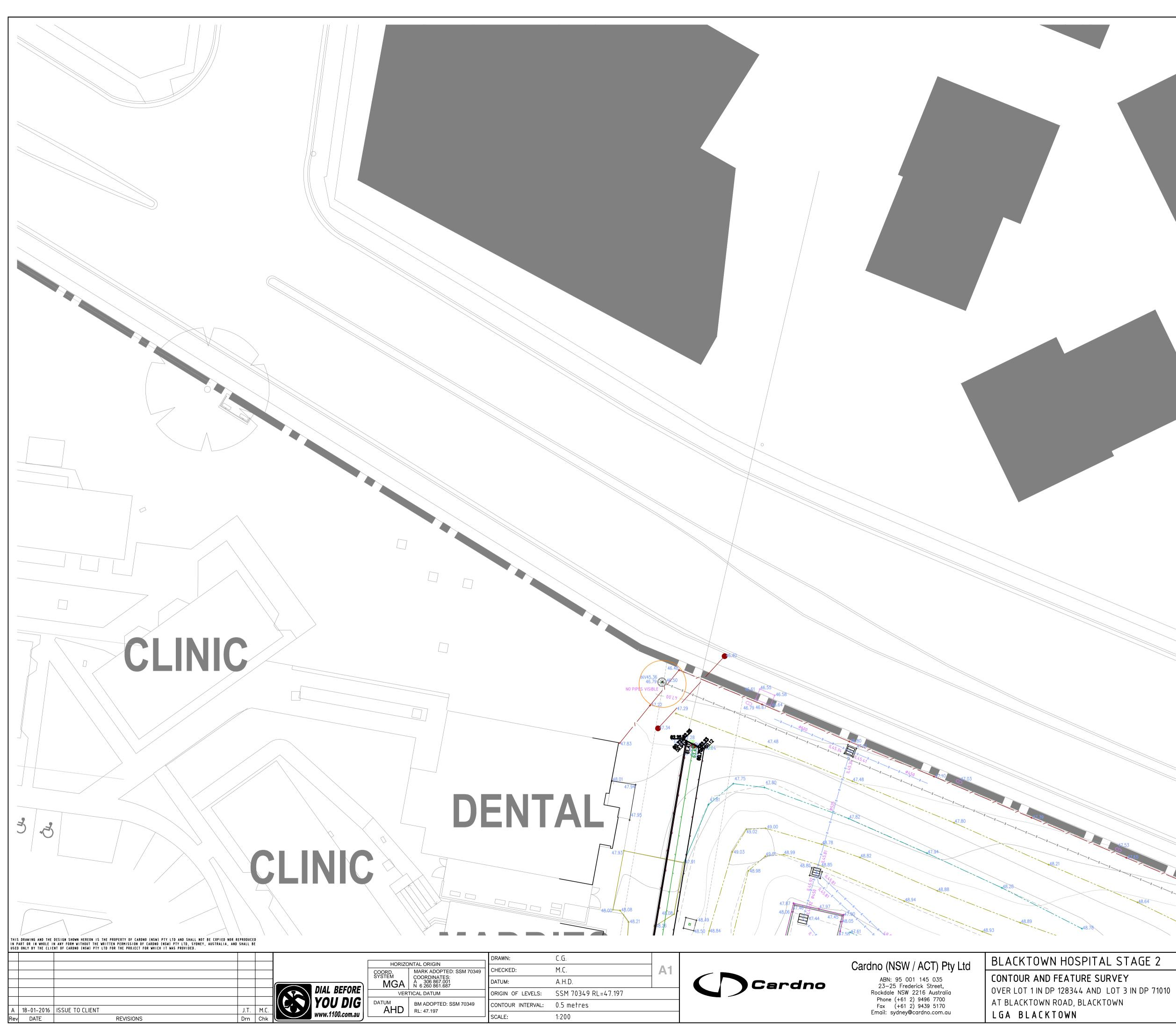


	GENERAL NOTES:				
	1. NO BOUNDARY SURVEY				
	ANY CONSTRUCTION IS	S NOT A "SURVEY" AS DEFINED B PLANNED IT WOULD BE ADVISAB ERMINE THE BOUNDARY DIMENSIO	LE TO CARRY OUT FURTHER	!. IF	
		MPROVEMENTS TO BOUNDARIES / RIES ARE CRITICAL THEY SHOULD THER SURVEY.			
		SHOWN HEREON ARE DIAGRAMMA METER, HEIGHT AND SPREAD OF		ARE	
		EON ARE INDICATIVE ONLY AND A IALLER, PREFERENCE SHOULD BE			
	6. THESE NOTES FORM AN	INTEGRAL PART OF THIS PLAN.			
	 HAS BEEN TR DRAWING. 2. THE TRANSF BLOCK. 3. THE BLOCK IS DATA_XXXXX 4. XXXXXXXXXXXXXXXXXXXXXXXXXXXXXXXXXXXX	AD MODEL CONTAINS RANSFERRED FROM A ERRED INFORMATION S NAMED AS FOLLOW (XXXX_YY - DENOTES THE DRAW S THE REVISION OF T	NOTHER CARDNO I IS CONTAINED IN A S - VING NUMBER		
	\supset				
					/
55					
			,		
ERVICES NOTES AVE BEEN PREPARED AS A GUIDE FO	R KNOWN SERVICES W	/ITHIN THE SITE. ALL INFOR	MATION HAS BEEN OB	TAINED	
AVAILABLE PLANS AND BY APPLYING DE ONLY.	ELECTRONIC DETECTION	ON METHODS. AS A RESUL	T THIS INFORMATION SI	HOULD	
ES SHOWN ON THIS PLAN ARE TO B					
ND ACCURACY ARE NOT TO BE PRES VICES SEARCH, INCLUDING ALL 'DIAI NECESSARY PRIOR TO COMMENCIN SERVICES BE VISUALLY VERIFIED BE APPLIED WHEN UNDERTAKING W NON-TRACEABLE UTILITIES MAY BE STABLISH THE EXACT LOCATION OF	L BEFORE YOU DIG' SEF G ANY DESIGN, DEMO /ORKS IN AREAS WHER PRESENT.	LITION, CONSTRUCTION OF RE SERVICES ARE NOT SHOW	R EXCÁVATION WORKS. NN TO EXIST AS UNKNO	IT IS DWN,	
L BEFORE YOU DIG. DHERE TO ANY STATE LEGISLATIVE R ION SHOWN HEREON MAY VARY DU	EQUIREMENTS REGAR	DING DUTY OF CARE AND S	SAFE DIGGING REQUIRE	MENTS.	
ON BETWEEN TRACED SERVICES HAS ARCH). THESE LINES ARE INDICATIV IN TO SERVICE LINES ARE AS MARKE TION, DEMOLITION OR CONSTRUCT	JOINED THE MARKS PA E ONLY OF THE POSITIO D BY THE UNDERGROU	AINTED ON THE GROUND E ON OF THE UNDERGROUNE IND LOCATOR AND ARE AP	BY THE UNDERGROUND D SERVICE BELOW. PROXIMATE ONLY.	,	
ATED PRIOR TO ANY WORKS. IDERGROUND LOCATORS CONTRACT CE LINES AND HENCE THEY HAVE NO	FUAL OBLIGATIONS WI	TH TELSTRA THEY ARE NOT			
SHOWN ON THE PLAN) DENOTES AP ES OR OTHER AVAILABLE PLANS.	PROXIMATE POSITION	I OF SERVICE OBTAINED FR		ЫĞ	
TES ARE AN INTEGRAL PART OF THE			MADEL TO DE TRACED		
	1				
_ STAGE 2	،م	ATE: 18-01-2016	SHEE	T 1 0F	10

DAIE: DRAWING No:

830116973507



LINETYPE LEGEND

	DRAIN LINE
	FIRE SERVICE
	GAS
	U/G HIGH VOLTAGE ELEC
	U/G ELECTRICAL
	OVERHEAD ELECTRICAL
<u> </u>	OVERHEAD CABLE
	SEWER
	WATER MAIN
	WATER SERVICE
	BOTTOM BANK
	TOP BANK
	FENCE
	MAJOR CONTOUR
	MINOR CONTOUR

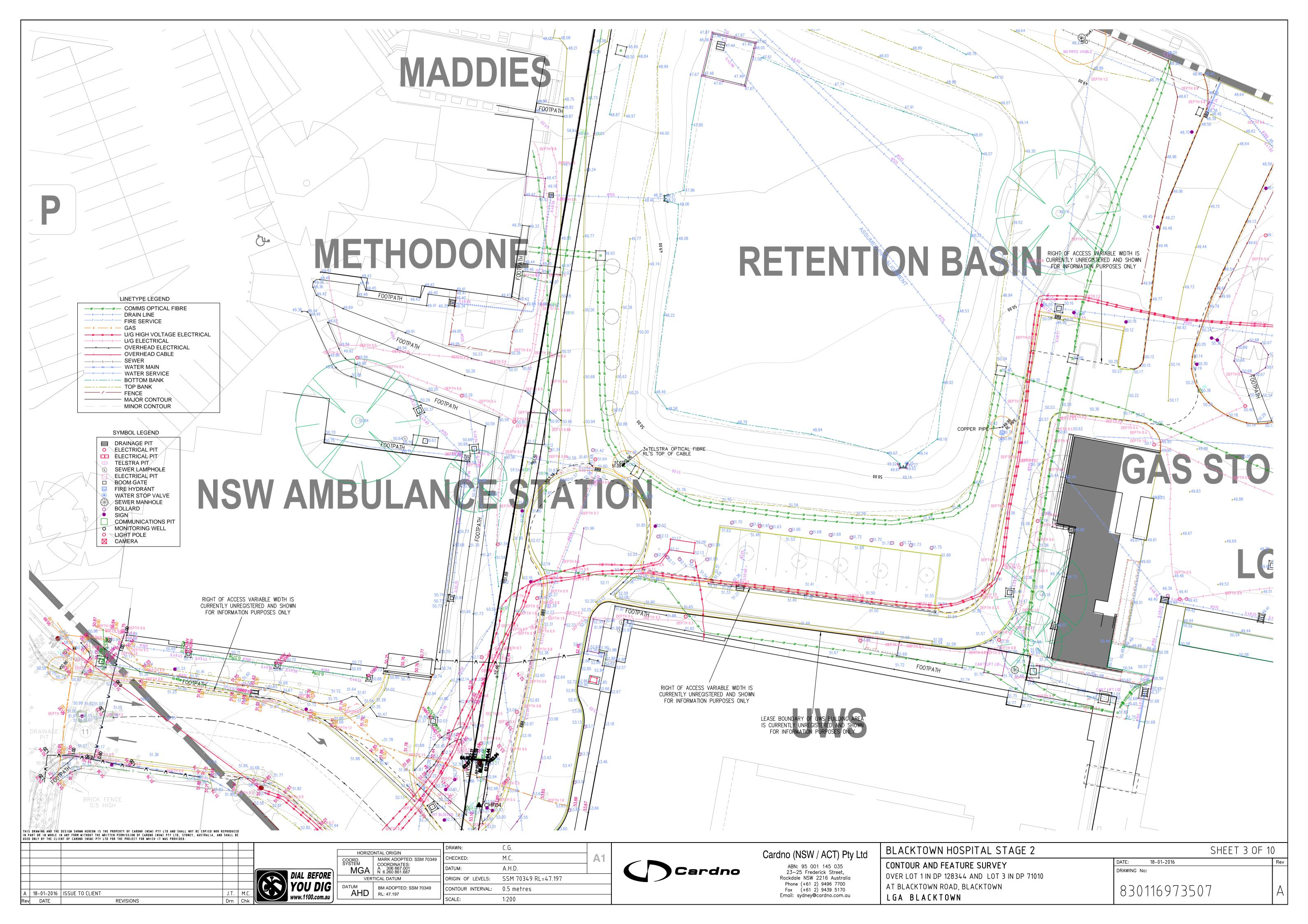
SYMBOL LEGEND

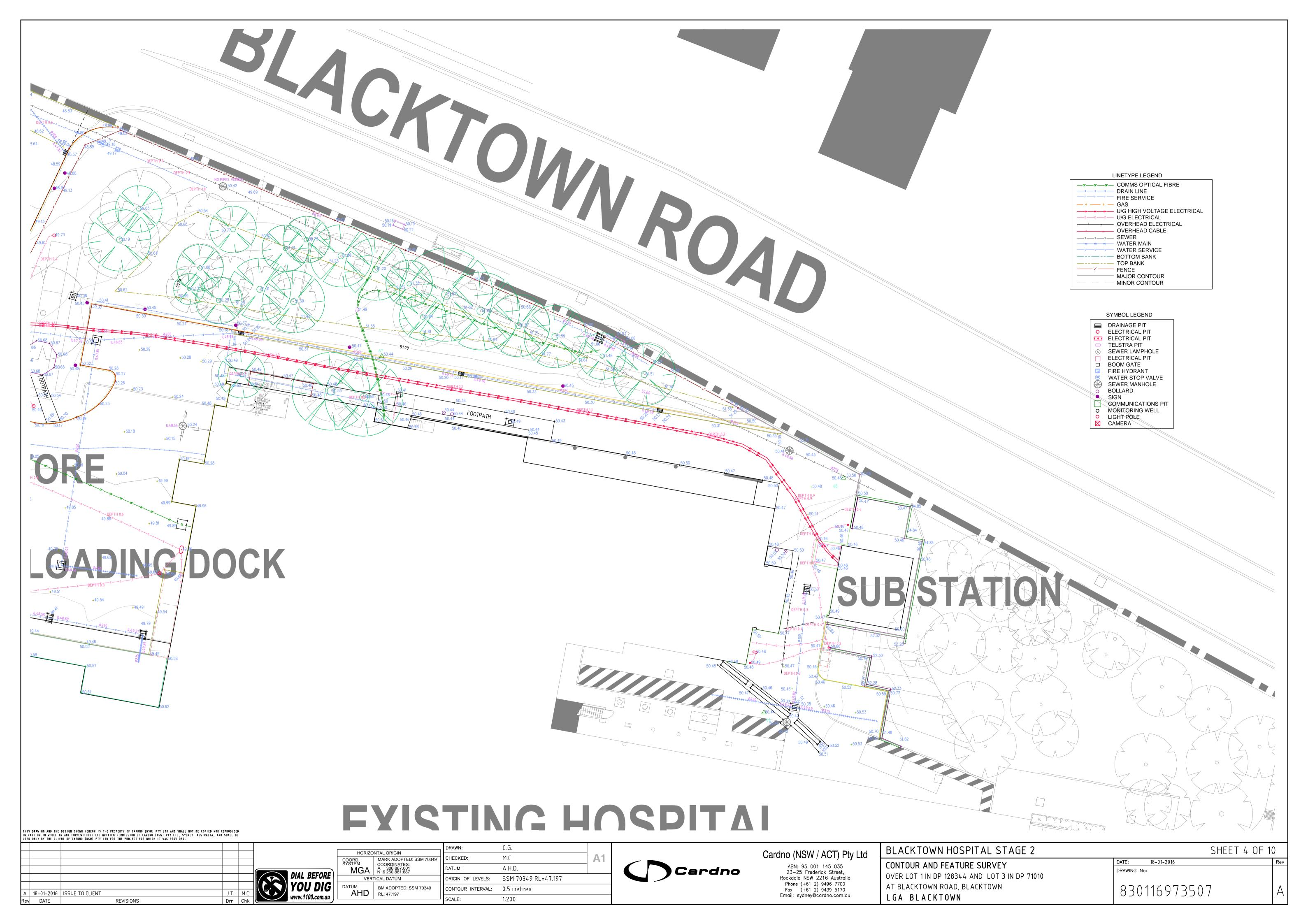
	STIVIDOL LEGEND
	DRAINAGE PIT ELECTRICAL PIT
E E I	ELECTRICAL PIT
$\overline{}$	TELSTRA PIT
S	SEWER LAMPHOLE
	ELECTRICAL PIT
	BOOM GATE
20	FIRE HYDRANT
	WATER STOP VALVE
\bigotimes	SEWER MANHOLE
0	BOLLARD
	SIGN
	COMMUNICATIONS P
0	MONITORING WELL
0	LIGHT POLE
\boxtimes	CAMERA

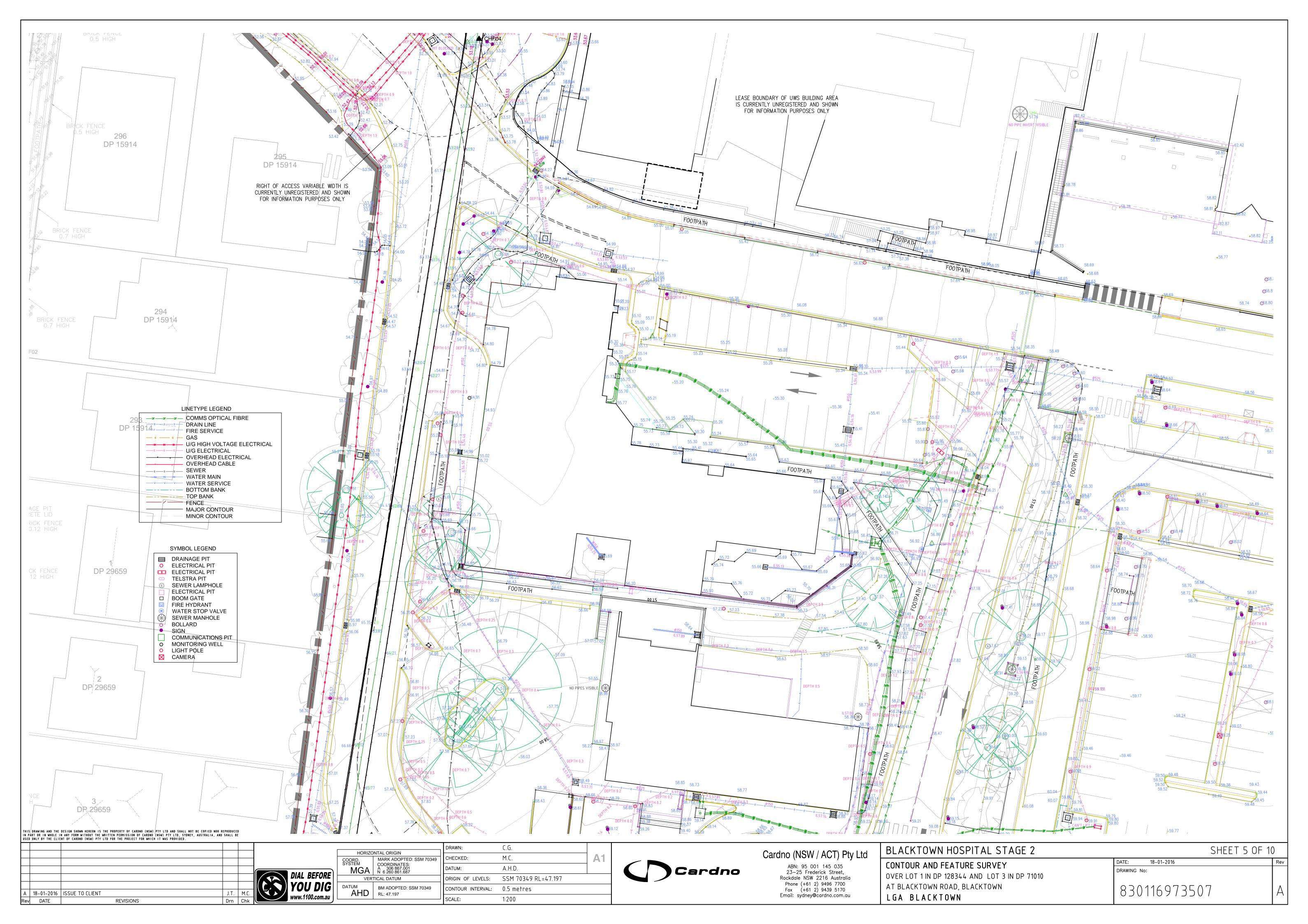
18-01-2016 DATE: DRAWING No:

830116973507

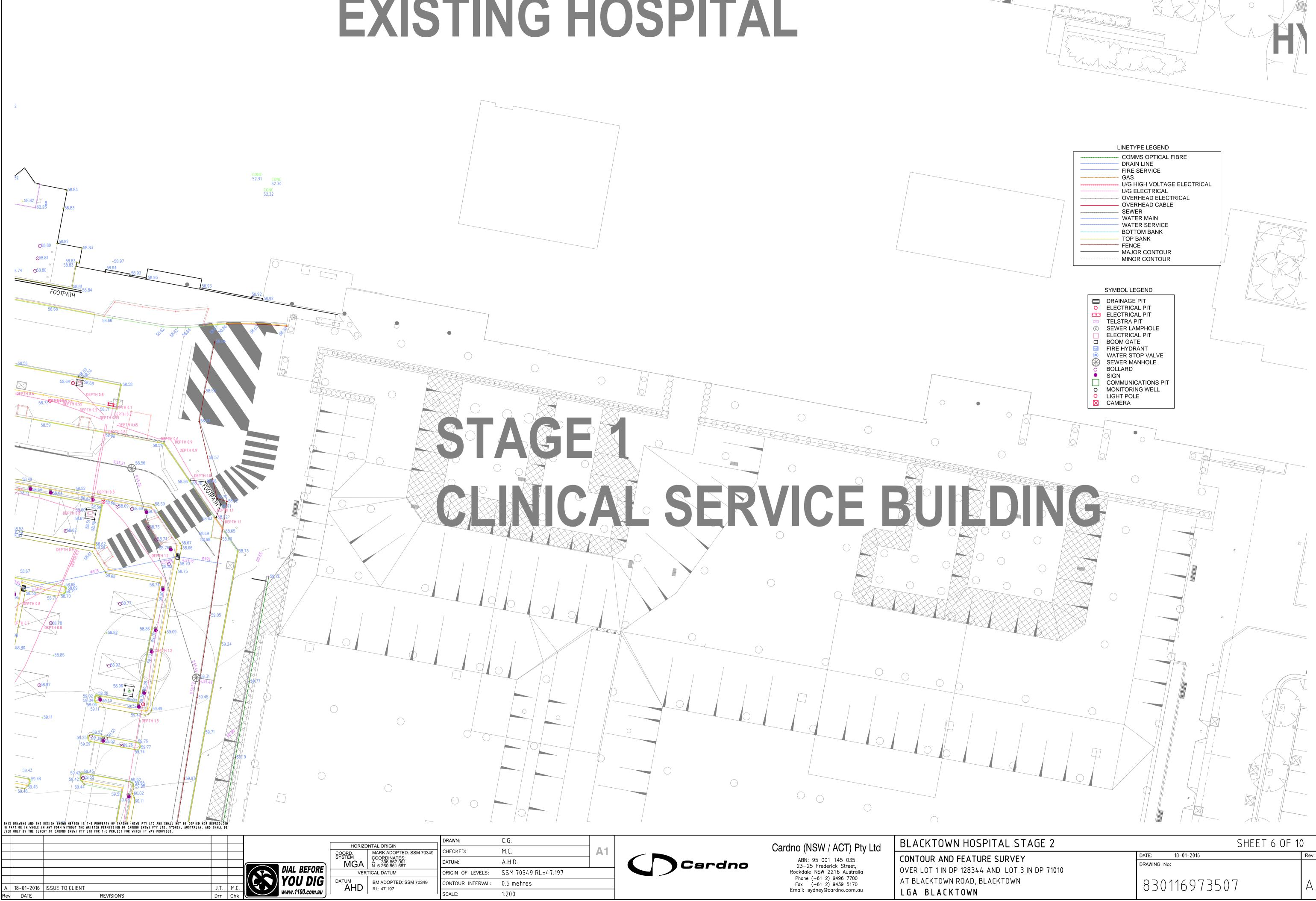
SHEET 2 OF 10

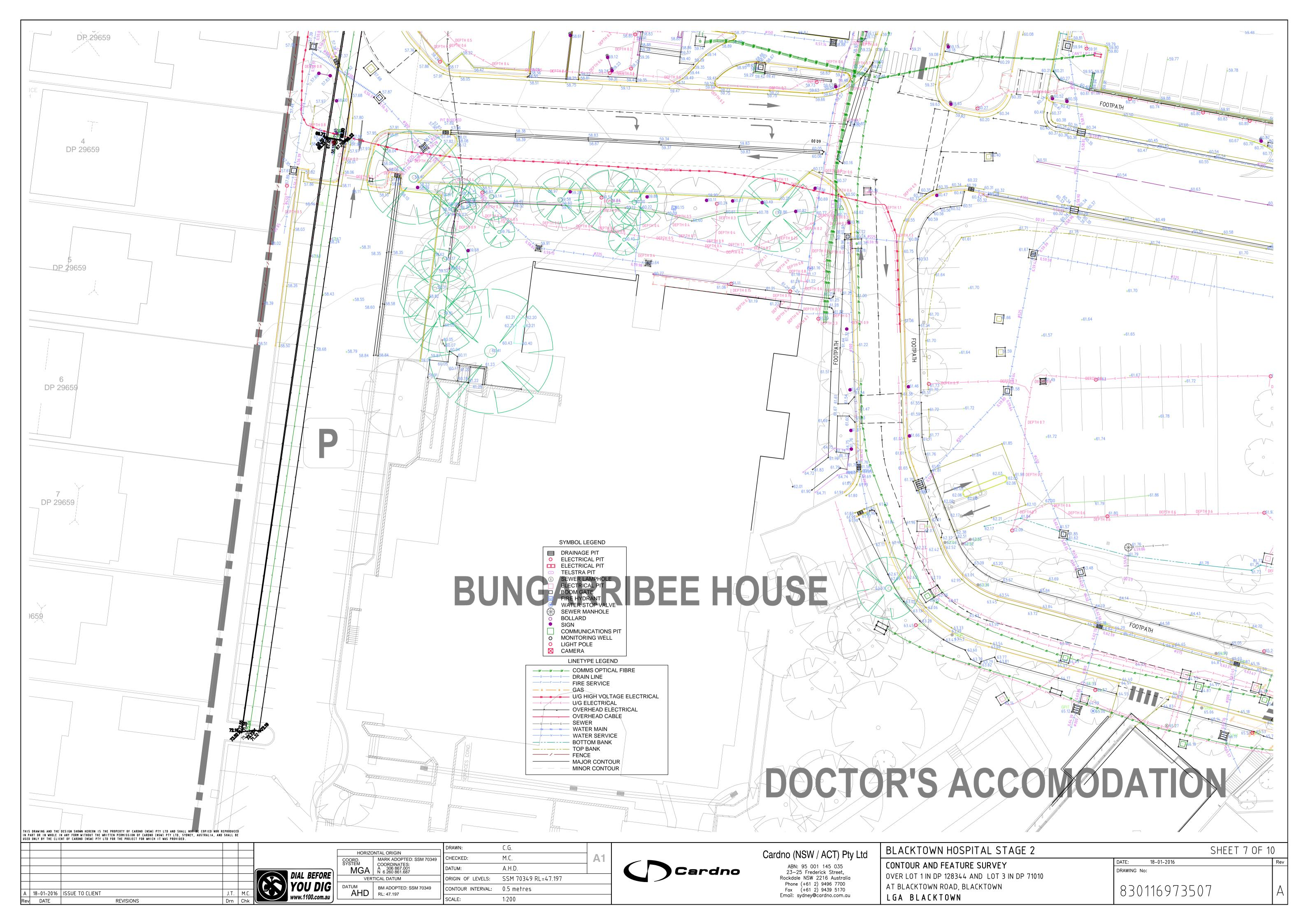


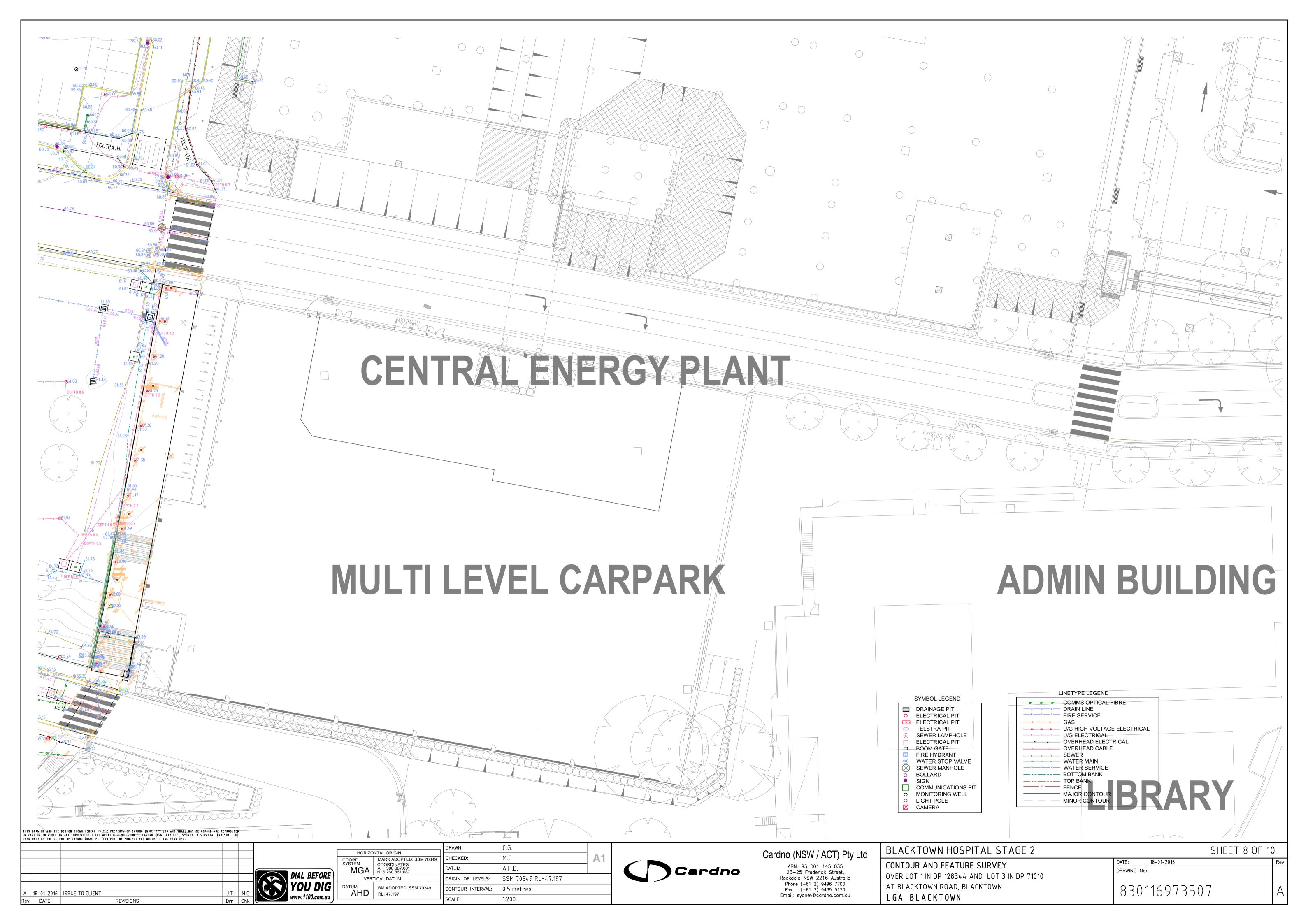


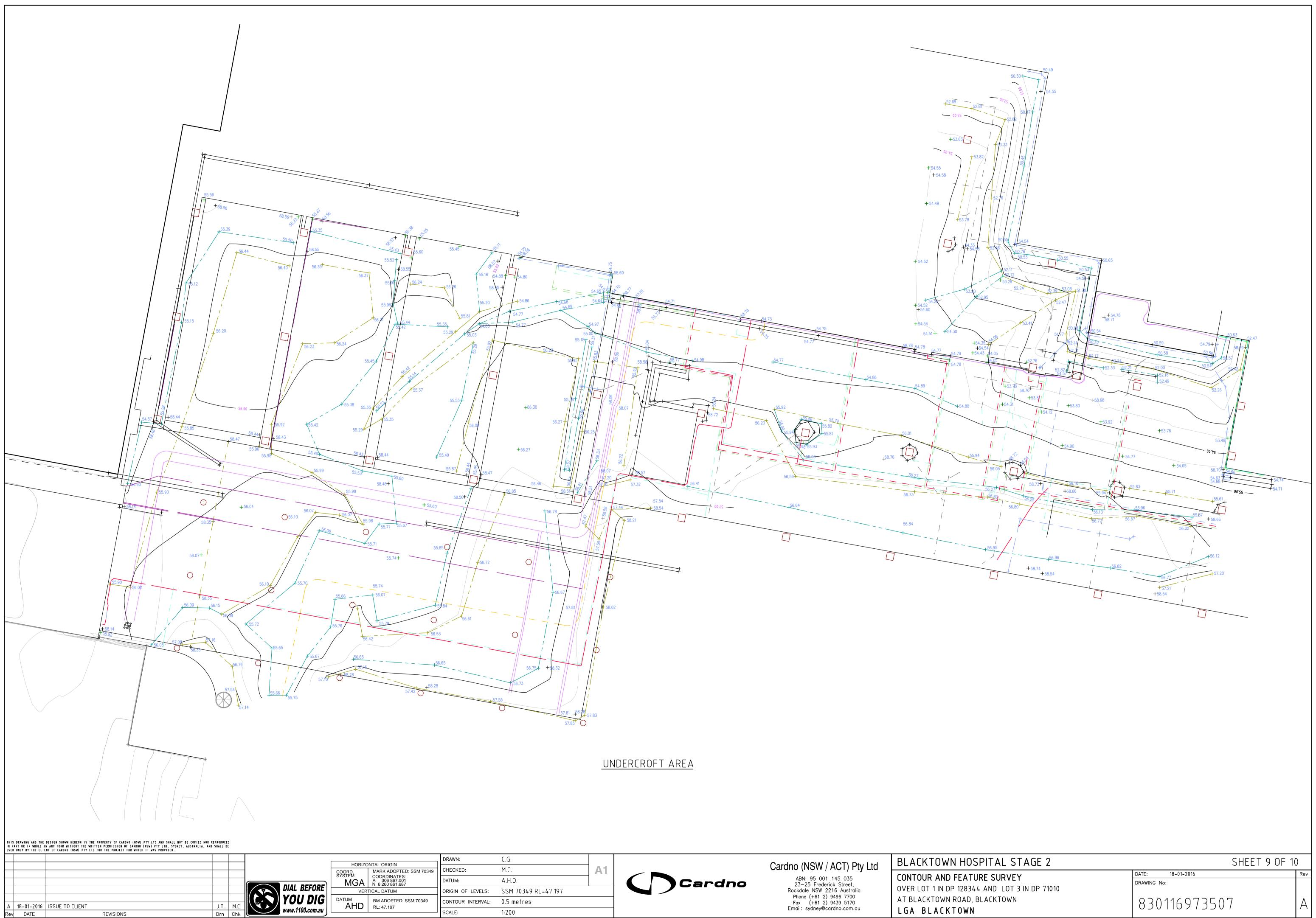


EXISTING HOSPITAL









SYMBOL LEGEND DRAINAGE PIT • ELECTRICAL PIT ELECTRICAL PIT • TELSTRA PIT • SEWER LAMPHOLE ELECTRICAL PIT • BOOM GATE • FIRE HYDRANT • WATER STOP VALVE • SEWER MANHOLE • BOLLARD • SIGN • COMMUNICATIONS PI • MONITORING WELL • LIGHT POLE • CAMERA		 U/G HIGH VOLTAGE ELECTRICAL U/G ELECTRICAL OVERHEAD ELECTRICAL OVERHEAD CABLE 		
THIS DRAWING AND THE DESIGN SHOWN HEREON IS THE PROPERTY OF CARDNO (NSW) IN PART OR IN WHOLE IN ANY FORM WITHOUT THE WRITTEN PERMISSION OF CARDNO USED ONLY BY THE CLIENT OF CARDNO (NSW) PTY LTD FOR THE PROJECT FOR WHICH	SW) PTY LTD, SYDNEY, AUSTRALIA, AND SHALL BE		HORIZONTAL ORIGIN COORD. MARK ADOPTED: S SYSTEM COORDINATES: A 306 867.001 N 6 260 861.687	DRAWN: SM 70349 DRAWN: CHECKED: DATUM:
		M.C.	DATUM AHD RL: 47.197	ORIGIN OF LEVELS: 170349 CONTOUR INTERVAL:

