

KEY PLAN (LDA-005 LDA-002 LDA-003 LDA-004 ·----

LEGEND



Proposed Canopy Tree Planting (Refer to Indicative Plant Schedule)

Existing tree to be retained where reasonable, practical and feasible to do so Existing tree identified for removal

- - Site Boundary
- – – Building Set Back
 - Proposed Landscape Area

Existing Drainage Channel

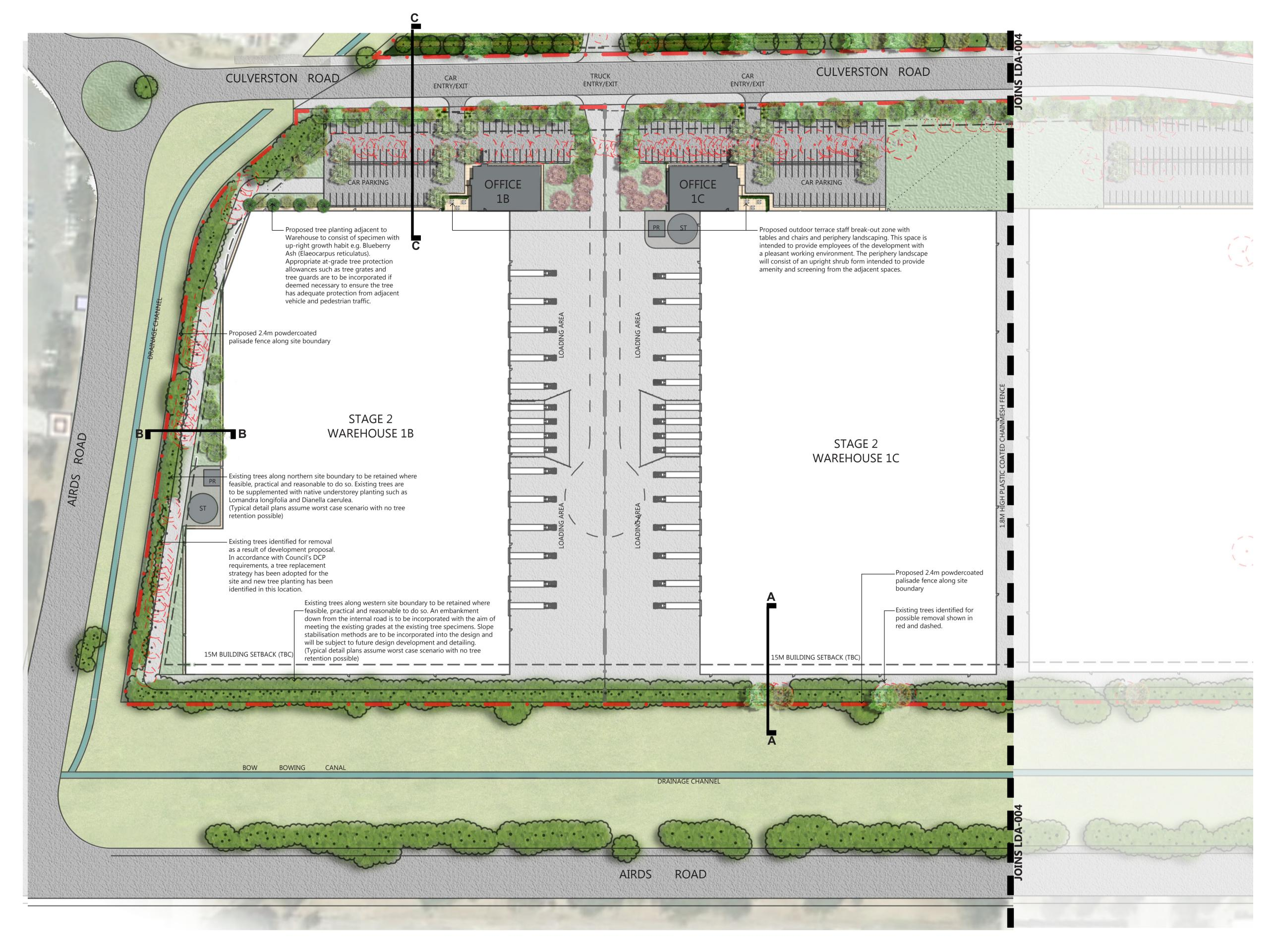


Proposed Services

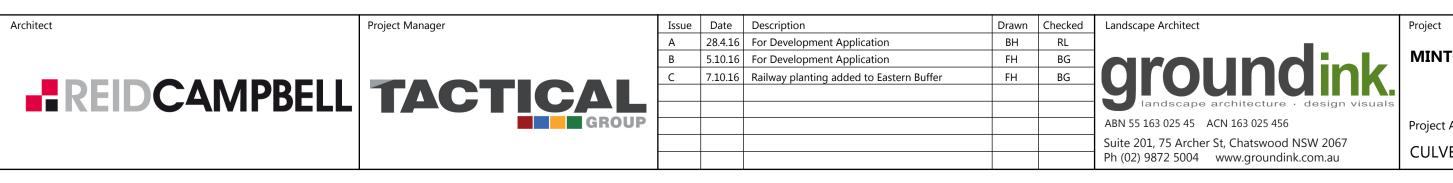
Indicative Truck Parking

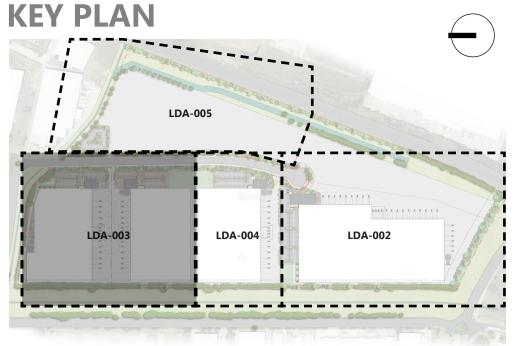
FOR DEVELOPMENT APPLICATION

t	Date	Revision	Job Number	Drawing Number	
NTO INDUSTRIAL DEVELOPMENT	7.10.2016	В	20160104	LDA-002	
	Scale			North	
	1:750 @ A1 (1:15	\bigcirc			
	0 5 10 20 30 40 50m I I I I I I I I I I I I				
ct Address	Drawing Name				
VERSTON ROAD, MINTO NSW	STAGE 1 LANDSCAPE PLAN				



This drawing and design is subject to Ground Ink Pty Ltd copyright and may not be reproduced without written consent. Verify all dimensions on site prior to commencing work. Report all discrepancies to the project manager, prior to construction. Figured dimensions to be taken in preference to scaled drawings. Drawings made to larger scales and those particulars of the work shall take precedence over drawings made to smaller scale and those for general purposes. All work is to conform to relevant australian standards and other codes as applicable, together with other authorities' requirements and regulations.





LEGEND



Proposed Canopy Tree Planting (Refer to Indicative Plant Schedule)

Existing tree to be retained where reasonable, practical and feasible to do so Existing tree identified for removal

- – Site Boundary
- – – Building Set Back
 - Proposed Landscape Area
- Existing Drainage Channel



Proposed Services

Indicative Truck Parking

FOR DEVELOPMENT APPLICATION

7.10.2016 B 20160104 LDA-003 Scale North 1:750 @ A1 (1:1500 @ A3) Image: Compare the second se	t	Date	Revision	Job Number	Drawing Number	
Scale North 1:750 @ A1 (1:1500 @ A3) 0 0 5 10 20 30 40 50m I I I I I I I I I Drawing Name Drawing Name Drawing Name Drawing Name Drawing Name Drawing Name	ITO INDUSTRIAL DEVELOPMENT	7.10.2016	В	20160104	LDA-003	
0 5 10 20 30 40 50m 1 1 1 1 1 1 1 1 1 Drawing Name		Scale			North	
ct Address		1:750 @ A1 (1:1500 @ A3)			\bigcap	
Drawing Name		0 5 10 20 I I I I I	30 40 I I I I	50m I I		
VERSTON ROAD, MINTO NSW STAGE 2 LANDSCAPE PLAN	ct Address	Drawing Name				
	VERSTON ROAD, MINTO NSW	STAGE 2 LAN	NDSCAPE	PLAN		