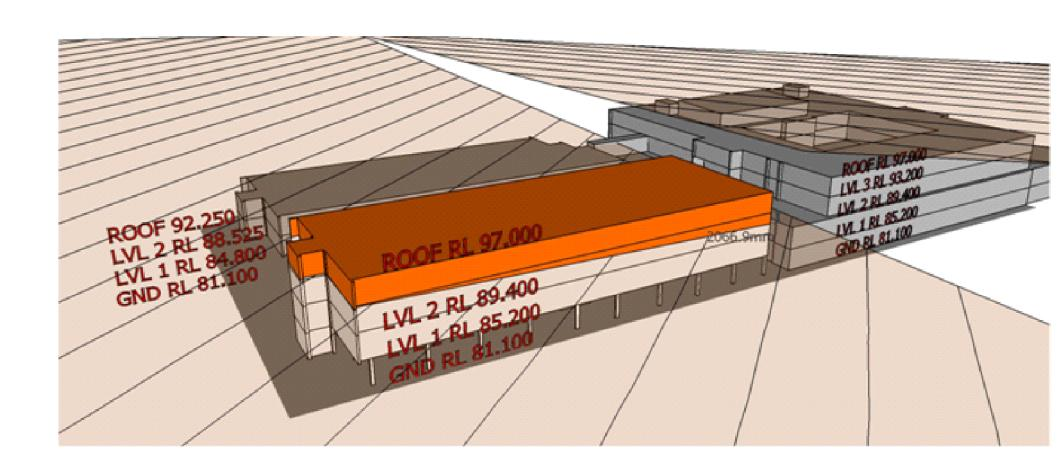


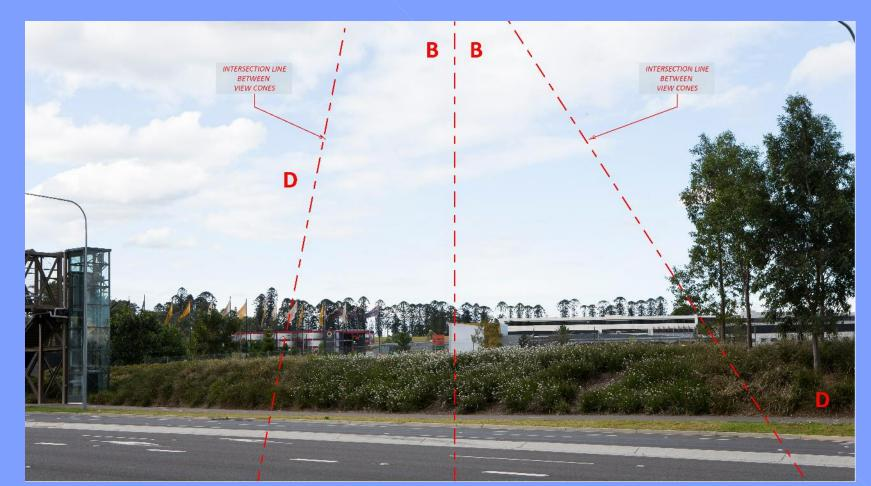
VIEW 2: VIEW OF NORWEST PRIVATE HOSPITAL FROM PEARCE FAMILY CEMETERY



HEIGHT PLANE VIEW: PERSPECTIVE VIEW OF PROPOSED HOSPITAL EXTENSION & HEIGHT **PLANES**



CLOSE-UP PHOTOMONTAGE FROM HEIGHT PLANE COORDINATE POSITION 2

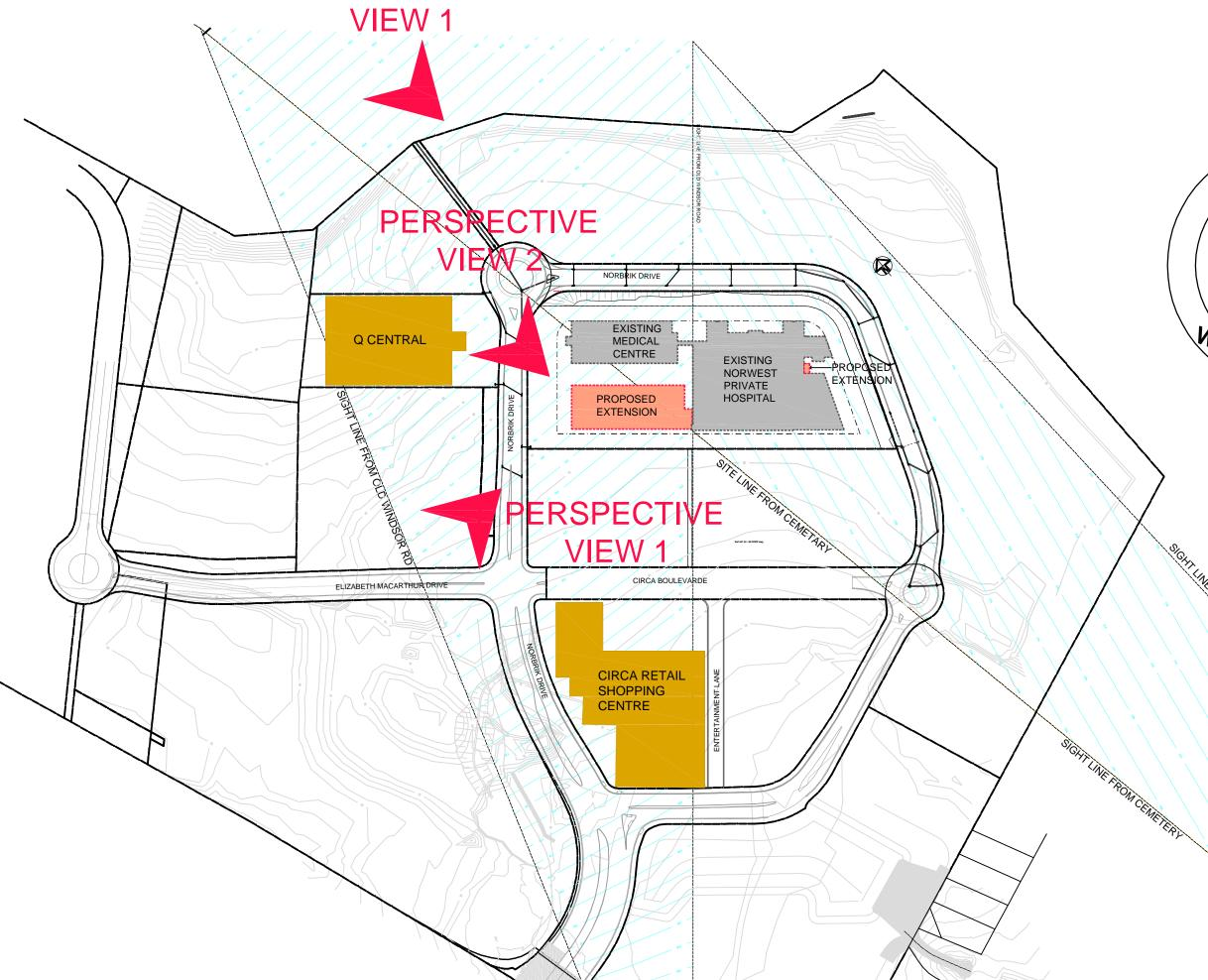


PHOTOMONTAGE FROM HEIGHT PLANE COORDINATE POSITION 2

15.09.2013 1:250



VIEW 1: VIEW OF EXISTING NORWEST PRIVATE HOSPITAL AND MEDICAL CENTRE FROM BELLA VISTA FARM





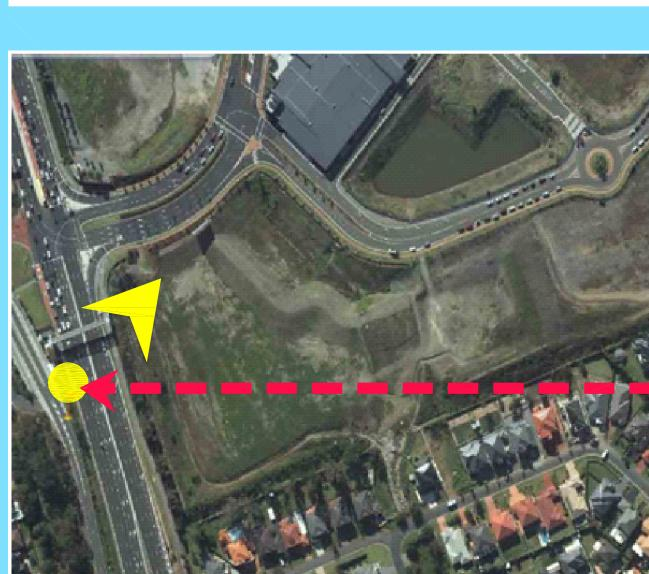
PERSPECTIVE VIEW 1: SOUTHERN ELEVATION OF PROPOSED HOSPITAL EXTENSION VIEWED FROM NORBRIK DRIVE


PERSPECTIVE VIEW 2: NORTHERN ELEVATION OF PROPOSED HOSPITAL EXTENSION VIEWED FROM NORBRIK DRIVE



"CLOUDS" & REVISIONS ARE INTENDED AS GUIDES AND DO NOT NECESSARILY DESCRIBE THE FULL EXTENT OF REVISIONS. ASCERTAIN FULL EXTENT

BY COMPARISON WITH PREVIOUS VERSION.





HEIGHT PLANE COORDINATE POSITION 1



	Subject By	Date	Subject	Ву	Date	Subject	Ву	Date	DEV	REVISION DESCRIPTION	DATE	RY	DEV	REVISION DESCRIPTION	DATE	BY	DEV	REVISION DESCRIPTION	DATE
4	RDS		STRUCT			PROJ. ARCH				THE VISION DESCRIPTION	DAIL			NEVISION DESCRIPTION	DAIL			REVISION DESCRIPTION	LDATE
	ARCH		SPEC. CONS						1	FIRST ISSUE	01.11.13	HS							
	AUT		SERV					+											
	7,01		SERV																

USE FIGURED DIMENSIONS ONLY. DO NOT SCALE. ALL DIMENSIONS SHALL BE VERIFIED ON SITE AND DISCREPANCIES IMMEDIATELY BROUGHT TO THE ATTENTION OF THE PROJECT MANAGER FOR RESOLUTION

HEALTH PROJECTS INTERNATIONAL
Architects and Health Facility Planners
ACN 066 856 595

ACN 066 856 595

ISSUED FOR DGR SUBMISSION

HEIGHT PLANE COORDINATE POSITION 2