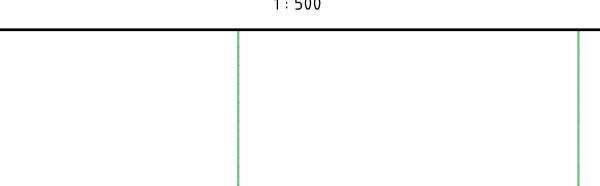
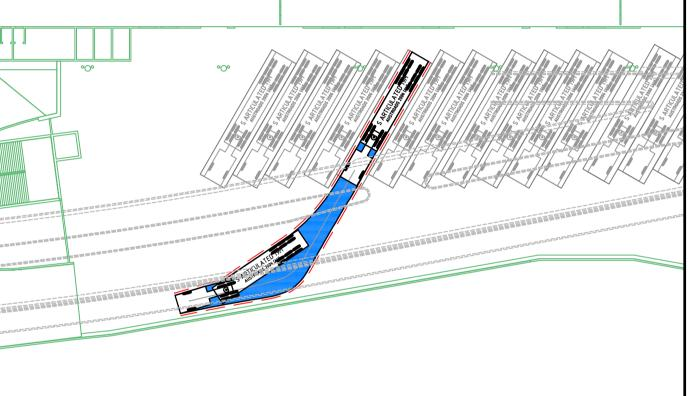


<u> AUSTROADS 2006 19.0m SEMI – 08 OUT @ 5km/hr</u> 1 : 500

DARLING HARBOUR LIVE			
REFERENCE MAP NOTES: 1. DO NOT SCALE FROM DRAWINGS. WORK TO WRITTEN DIMENSIONS ONLY. 2. ALL DIMENSIONS IN METRES UNLESS NOTED OTHERWISE. 3. ALL COORDINATES TO MGA. ALL LEVELS TO AHD. 4. ALL DIMENSIONS, COORDINATES AND LEVELS TO BE VERIFIED ON SITE BEFORE PROCEEDING WITH WORK. HYDER SHALL BE NOTIFIED IN WRITING OF ANY DISCREPANCIES. 5. THIS DRAWING MUST BE READ IN CONJUNCTION WITH ALL RELEVANT CONTRACTS, SPECIFICATIONS AND DRAWINGS. 6. PRECINCT BOUNDARIES ARE INDICATIVE ONLY AND ARE SUBJECT TO CHANGE: 0 10 20 30 40 50m 1 : 500	A ISSUE FOR DEVELOPMENT APPLICATION A ISSUE FOR DEVELOPMENT APPLICATION REV DESCRIPTION	CLIENT FROJECT MANAGEMENT & CONSTRUCTION LEVEL 4, THE BOND, 30 HICKSON RD MILLERS POINT, NSW 2000 CONSULTANTS FROJECT MANAGEMENT & CONSTRUCTION LEVEL 4, THE BOND, 30 HICKSON RD MILLERS POINT, NSW 2000 CONSULTANTS FROJECTON MECHANICAL / ELECTRICAL / FIRE SERVICES LEVEL 21, 420 GEORGE ST, SYDNEY NSW 2000 FRUCTURAL SERVICES LEVEL 5, 9 CASTLEREAGH ST, SYDNEY NSW 2000	CIVIL / TRAFFIC / FACADES HYDER CONSULTING PTY LTD ABN 76 104 485 289 LEVEL 5, 141 WALKER ST, NORTH SYDNEY NSW 2060 AUSTRALIA Tel: +61 (0)2 8907 9000 Fax: +61 (0)2 8907 9001 www.hyderconsulting.com © Copyright reserved PROJECT SICEEP DARLING HARB PRIVATE PUBLIC

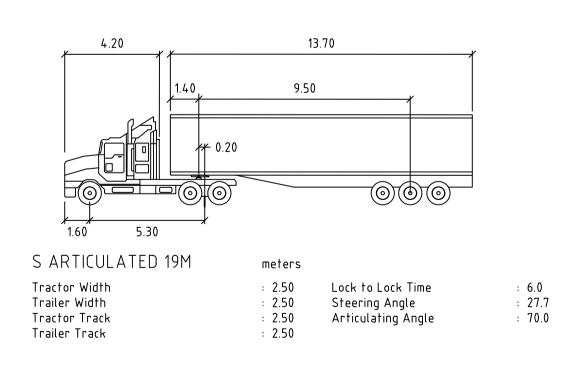
Date Plotted: 14 Mar 2013 - 02:18PM File Name: F:\AA004399\E-CAD\C-Civil\D-Final\A-PPP\PP-CI-1112-ICCExhibitionCentreLoadingDockRL21.5TurningPaths-Sheet3.dwg

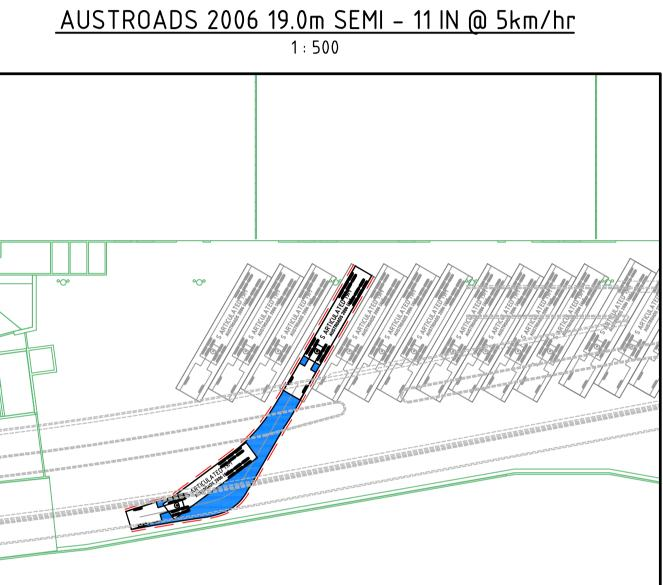




AUSTROADS 2006 19.0m SEMI – 09 OUT @ 5km/hr 1:500







<u>AUSTROADS 2006 19.0m SEMI – 11 OUT @ 5km/hr</u> 1 : 500

Hyder	DRAWING TITLE ICC EXHIBITION CENTRE LOADING DOCK RL21.5m TURNING PATHS SHEET 3					
	DEVELOPMENT APPLICATION					
	SCALE @ A1	DRAWN	DESIGNED	REVIEWED	APPROVED	
BOUR	1 : 500	KM	KM	JH	GI	
IC PARTNERSHIP (PPP)	PROJECT NUMBER	DRAWING NU	DRAWING NUMBER REV			
	AA004399	PP-CI-	1112	A		
	-		Or	iginal Sheet Size	A1 - 841 x 594mr	