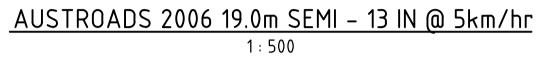


<u>AUSTROADS 2006 19.0m SEMI – 12 OUT @ 5km/hr</u> 1 : 500

DARLING HARBOUR LIVE					
REFERENCE MAP	 NOTES: 1. DO NOT SCALE FROM DRAWINGS. WORK TO WRITTEN DIMENSIONS ONLY. 2. ALL DIMENSIONS IN METRES UNLESS NOTED OTHERWISE. 3. ALL COORDINATES TO MGA. ALL LEVELS TO AHD. 4. ALL DIMENSIONS, COORDINATES AND LEVELS TO BE VERIFIED ON SITE BEFORE PROCEEDING WITH WORK. HYDER SHALL BE NOTIFIED IN WRITING OF ANY DISCREPANCIES. 5. THIS DRAWING MUST BE READ IN CONJUNCTION WITH ALL RELEVANT CONTRACTS, SPECIFICATIONS AND DRAWINGS. 6. PRECINCT BOUNDARIES ARE INDICATIVE ONLY AND ARE SUBJECT TO CHANGE. 			CLIENT PROJECT MANAGEMENT & CONSTRUCTION LEVEL 4, THE BOND, 30 HICKSON RD MILLERS POINT, NSW 2000 CONSULTANTS AECOM MECHANICAL / ELECTRICAL / FIRE SERVICES LEVEL 21, 420 GEORGE ST, SYDNEY NSW 2000 STRUCTURAL SERVICES LEVEL 5, 9 CASTLEREAGH ST, SYDNEY NSW 2000	CIVIL / TRAFFIC / FACADES HYDER CONSULTING PTY LTD ABN 76 104 485 289 LEVEL 5, 141 WALKER ST, NORTH SYDNEY NSW 2060 AUSTRALIA Tel: +61 (0)2 8907 9000 Fax: +61 (0)2 8907 9001 www.hyderconsulting.com © Copyright reserved PROJECT
	0 10 20 30 40 50m 1:500	A REV	Image: State of the state o	 RobertBirdGroup HASSELL + POPULOUS ARCHITECT LEVEL 2, 88 CUMBERLAND STREET, SYDNEY NSW 2000	SICEEP DARLING HARB PRIVATE PUBLI

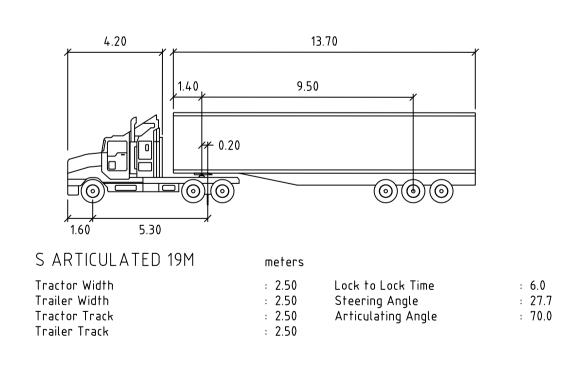
Date Plotted: 14 Mar 2013 - 02:18PM File Name: F:\AA004399\E-CAD\C-Civil\D-Final\A-PPP\PP-CI-1113-ICCExhibitionCentreLoadingDockRL21.5TurningPaths-Sheet4.dwg



<u>AUSTROADS 2006 19.0m SEMI – 14 IN @ 5km/hr</u> 1:500

<u>AUSTROADS 2006 19.0m SEMI – 13 OUT @ 5km/hr</u> 1 : 500

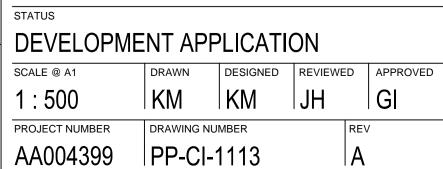
<u>AUSTROADS 2006 19.0m SEMI – 14 OUT @ 5km/hr</u> 1 : 500



Original Sheet Size A1 - 841 x 594mm

A

BOUR LIC PARTNERSHIP (PPP)





DRAWING TITLE ICC EXHIBITION CENTRE LOADING DOCK RL21.5m TURNING PATHS SHEET 4