

Section		Drawing number
01 02	Impact summary Solar access plans	
	March 21_1100 March 21_1130 March 21_1200 March 21_1230 March 21_1300 March 21_1300 March 21_1400	ARC-HSL-SOLAR-0100 ARC-HSL-SOLAR-0101 ARC-HSL-SOLAR-0102 ARC-HSL-SOLAR-0103 ARC-HSL-SOLAR-0104 ARC-HSL-SOLAR-0105 ARC-HSL-SOLAR-0106
	June 21_1100 June 21_1130 June 21_1200 June 21_1230 June 21_1300 June 21_1330 June 21_1400	ARC-HSL-SOLAR-0200 ARC-HSL-SOLAR-0201 ARC-HSL-SOLAR-0202 ARC-HSL-SOLAR-0203 ARC-HSL-SOLAR-0204 ARC-HSL-SOLAR-0205 ARC-HSL-SOLAR-0206
	September 21_1100 September 21_1130 September 21_1200 September 21_1230 September 21_1300 September 21_1330 September 21_1400	ARC-HSL-SOLAR-0300 ARC-HSL-SOLAR-0301 ARC-HSL-SOLAR-0302 ARC-HSL-SOLAR-0303 ARC-HSL-SOLAR-0304 ARC-HSL-SOLAR-0305 ARC-HSL-SOLAR-0306
	December 21_1100 December 21_1130 December 21_1200 December 21_1230 December 21_1300 December 21_1330 December 21_1400	ARC-HSL-SOLAR-0400 ARC-HSL-SOLAR-0401 ARC-HSL-SOLAR-0402 ARC-HSL-SOLAR-0403 ARC-HSL-SOLAR-0404 ARC-HSL-SOLAR-0405 ARC-HSL-SOLAR-0406

Revision FOR APPROVAL 19 JULY 2013

Project Name REDEVELOPMENT OF 31 WHEAT ROAD, SYDNEY







## Impact summary

Shadow impact has been a guiding factor in the design of the proposal since its inception. The design team have clearly understood the importance of the site's surrounding public realm and its access to daylight in particular within the extensive green areas to the south of the proposed development site.

As explained in the urban design report, the eastern and western facades and roof emulate proposal is the Children's Park. a ribbon-like form taking cues from the surrounding roads and creating the building's unique form. The ribbon form has been manipulated in response to site analysis.

As Fig 1 illustrates, the western portion of the building is lowered to allow maximum winter sun access to the Children's Park beyond. In addition to the height adjustments, set-out of the building was tested to further reduce shadow impact. From an early position, the building moved 11m east to become significantly narrower to minimise shadow impact.

4 main areas totalling approximately 19,000m<sup>2</sup>

Tumbalong Park 8,300m² Children's Park 4,730m² 3,680m² Exhibition Green 2,210m<sup>2</sup> Village Green

The only green space impacted by the

The recently completed Children's Park is a huge attraction to the precint and significant time and effort has been dedicated to reducing this impact. Numerous meetings and detailed consultation have occured between and Infrastructure and SHFA to address this particular issue as existing shadow to the Children's Park is significant due to the surrounding roads and buildings.

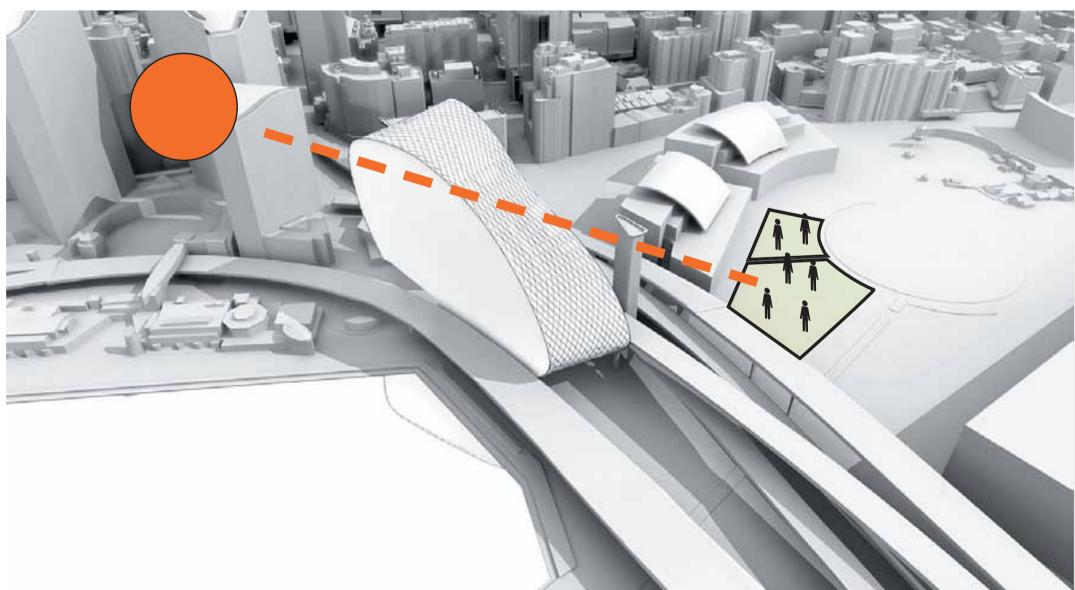
The surrounding green areas are comprised of On the Winter Solstice between 11am and 2pm the area of existing shadow (as a percentage of the Children's Park) ranges between 38% - 53%

> Addional to this our proposal ranges between 11% - 0%.

The shadow diagrams in this report illustrate the existing shadow of the current IMAX building (red area) and proposed shadow (blue area) on the winter solstice, 21st June, at half hour intervals between 11am and 2pm.

Also provided are shadow diagrams for the 21st March, 21st September and 21st the design team, NSW Department of Planning December which all demonstrate no additional shadow impacts the surrounding precinct.





The final Ribbon form minimises shadow impact

FIGURE 1

Revision FOR APPROVAL

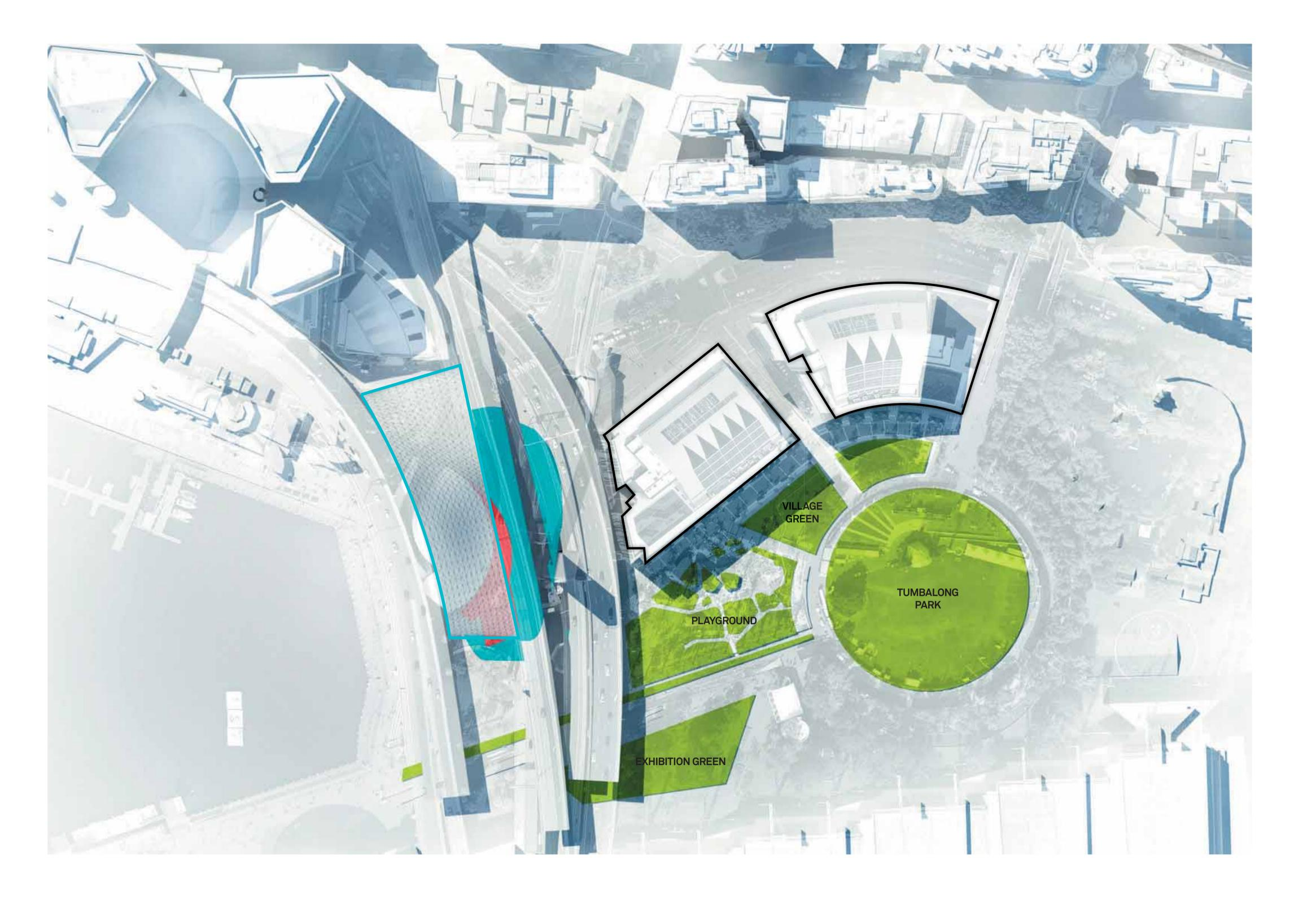
19 JULY 2013

**Project Name** REDEVELOPMENT OF 31 WHEAT ROAD, SYDNEY









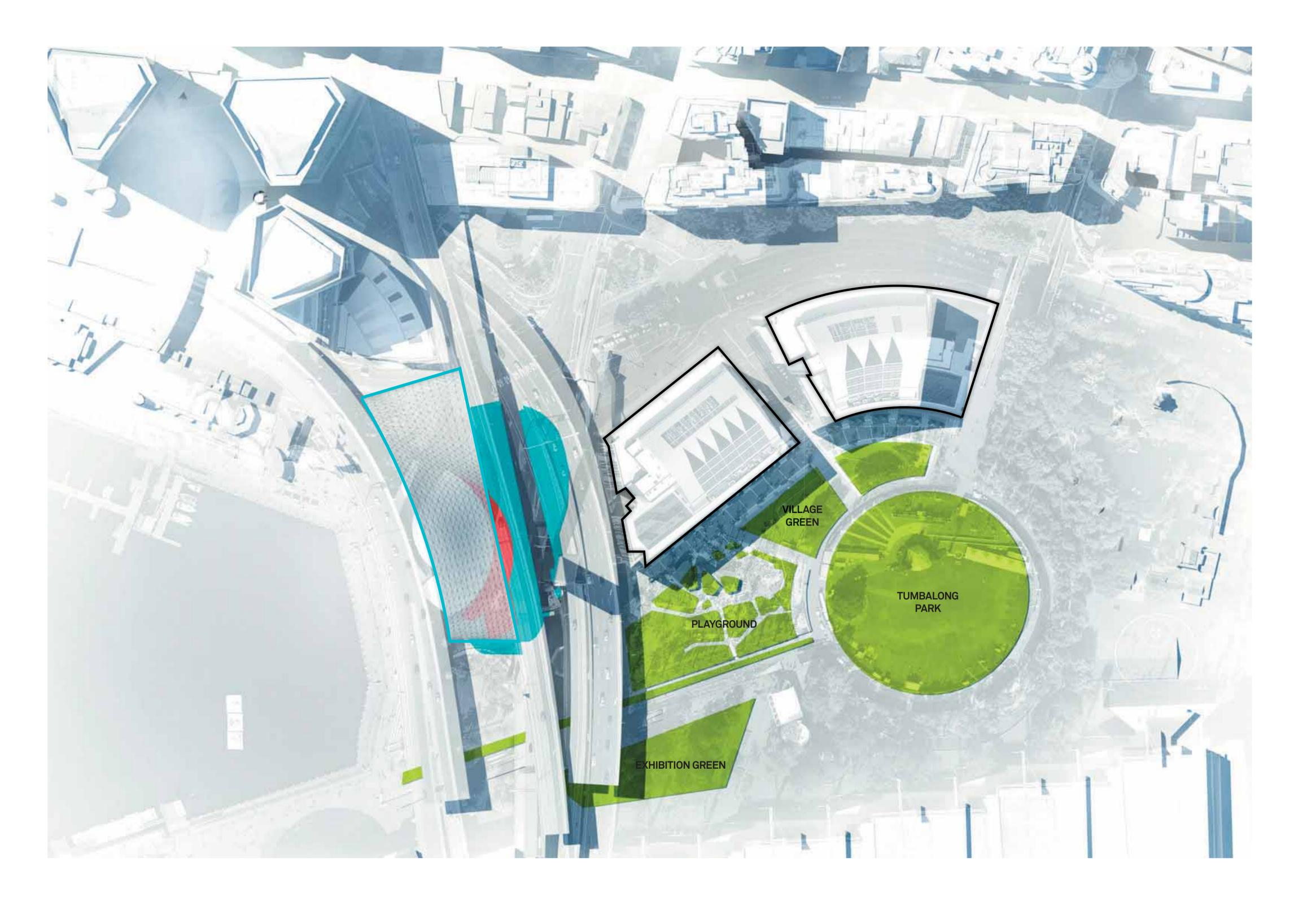
PROPOSAL SHADOW

MARCH 21 1100\_

Revision FOR APPROVAL **Date** 19 JULY 2013

REDEVELOPMENT OF
31 WHEAT ROAD, SYDNEY





PROPOSAL SHADOW

MARCH 21 1130\_

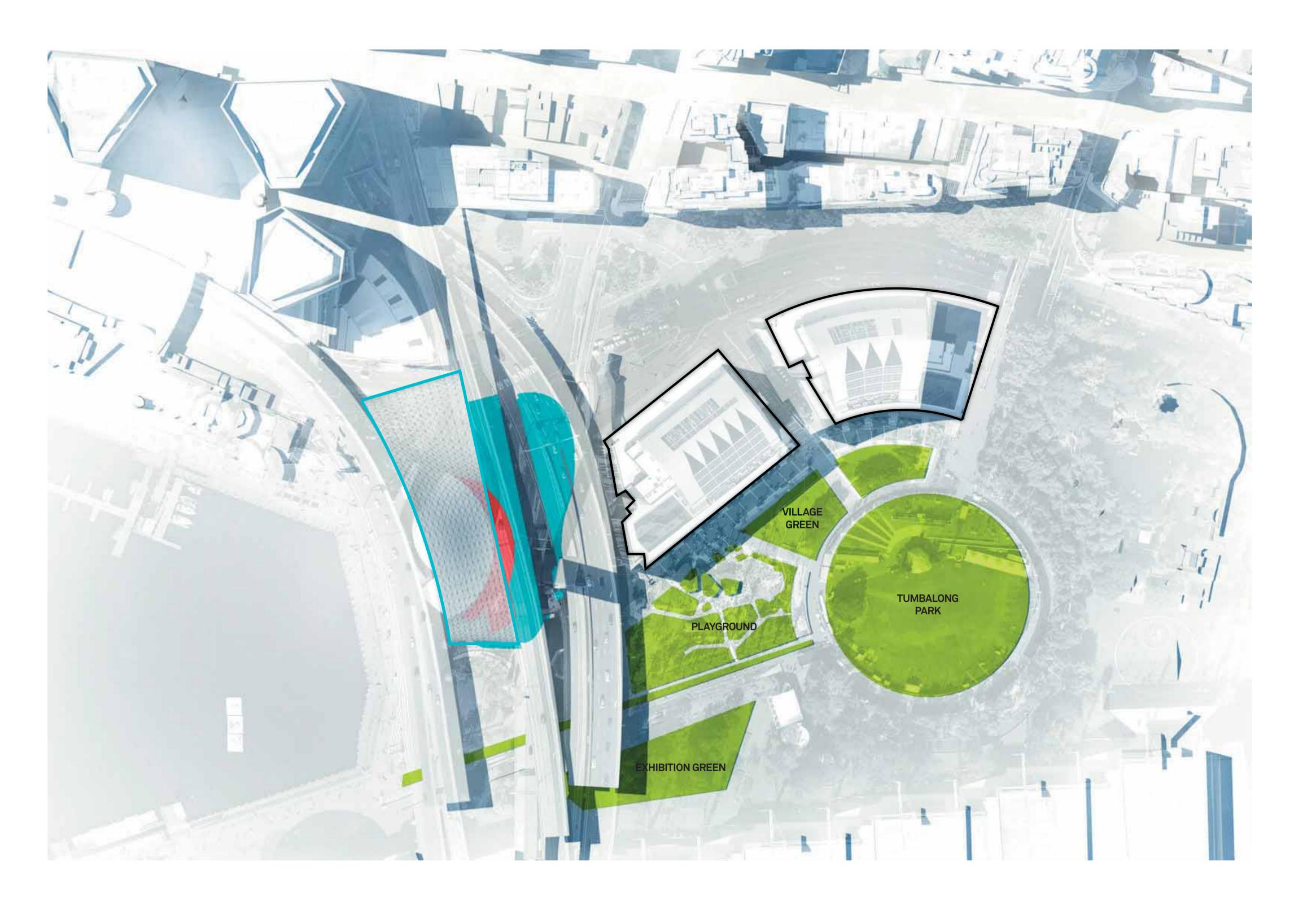
**Revision**FOR APPROVAL

**Date** 19 JULY 2013

REDEVELOPMENT OF
31 WHEAT ROAD, SYDNEY







PROPOSAL SHADOW


MARCH 21 1200\_

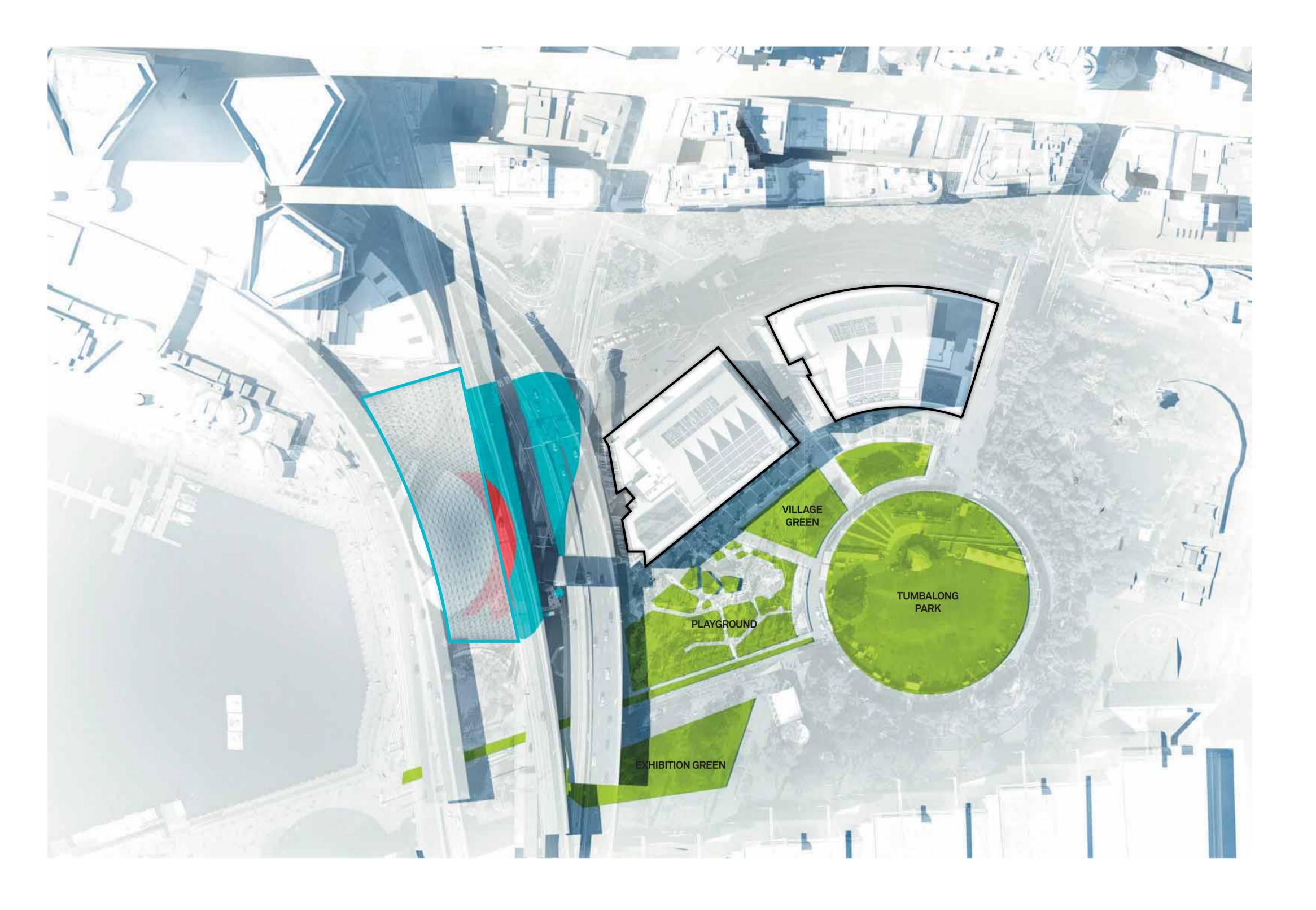
Revision FOR APPROVAL **Date** 19 JULY 2013

REDEVELOPMENT OF
31 WHEAT ROAD, SYDNEY









PROPOSAL SHADOW

MARCH 21 1230\_


FOR APPROVAL

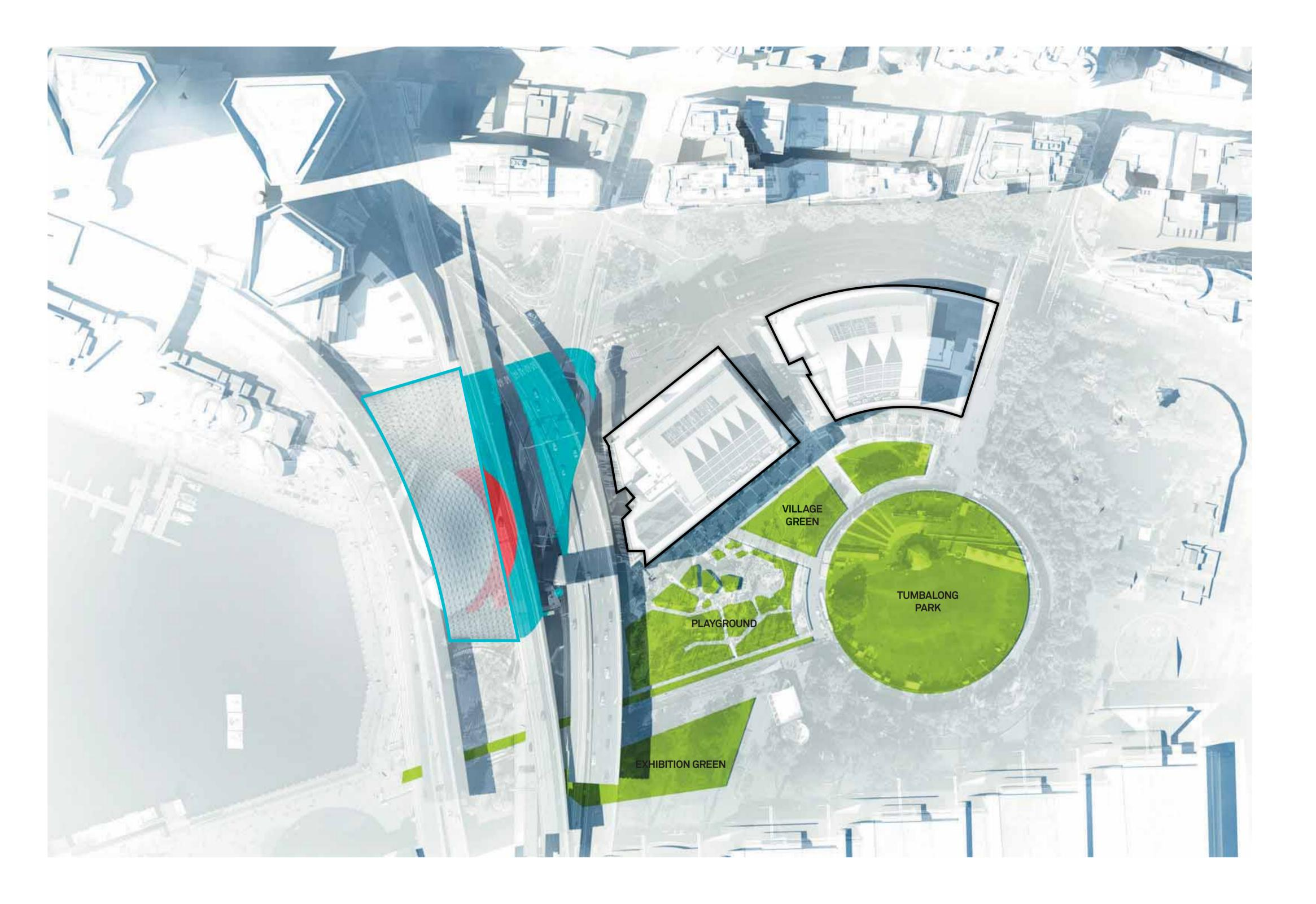
19 JULY 2013

REDEVELOPMENT OF 31 WHEAT ROAD, SYDNEY










PROPOSAL SHADOW

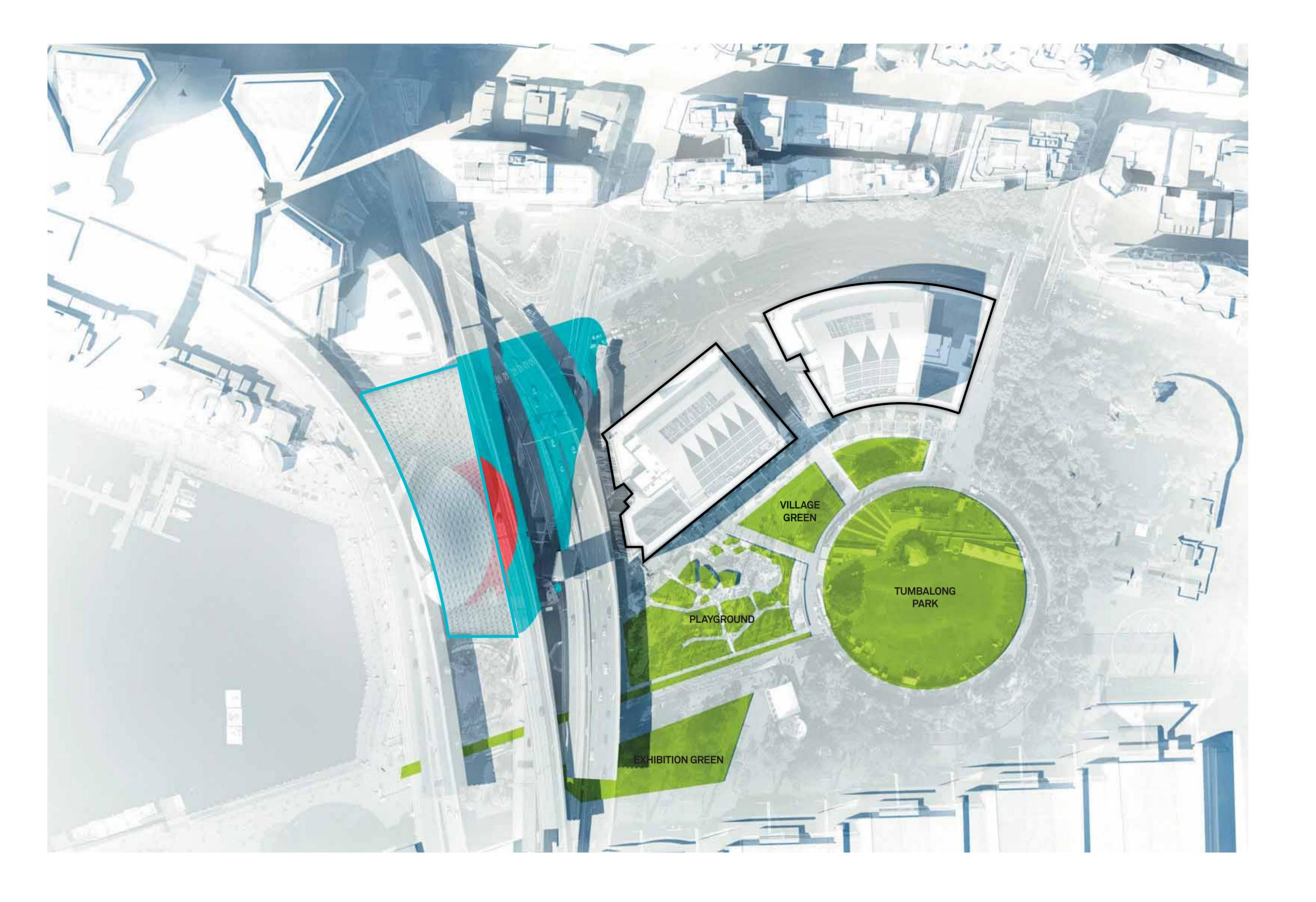
MARCH 21 1300\_

**Revision**FOR APPROVAL

**Date** 19 JULY 2013 Project Name REDEVELOPMENT OF 31 WHEAT ROAD, SYDNEY







PROPOSAL SHADOW

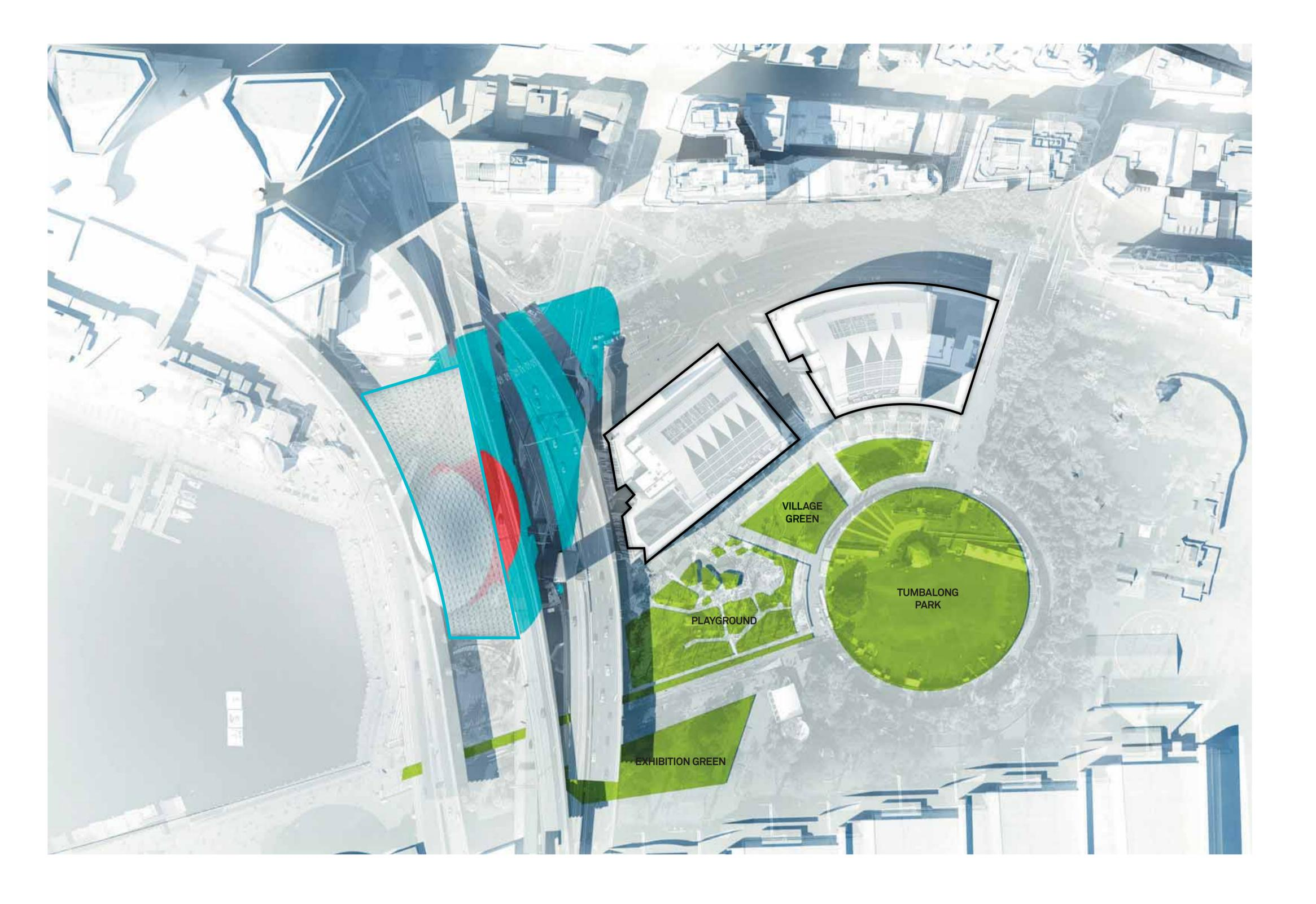
MARCH 21 1330\_

Revision FOR APPROVAL **Date** 19 JULY 2013 Project Name REDEVELOPMENT OF 31 WHEAT ROAD, SYDNEY









PROPOSAL SHADOW


MARCH 21 1400\_

FOR APPROVAL

19 JULY 2013

**Project Name** REDEVELOPMENT OF 31 WHEAT ROAD, SYDNEY





PROPOSAL SHADOW


JUNE 21 1100\_

FOR APPROVAL

19 JULY 2013

REDEVELOPMENT OF 31 WHEAT ROAD, SYDNEY






PROPOSAL SHADOW

JUNE 21 1130\_

Revision FOR APPROVAL **Date** 19 JULY 2013

REDEVELOPMENT OF 31 WHEAT ROAD, SYDNEY





PROPOSAL SHADOW


JUNE 21 1200\_

HASSELL

Revision FOR APPROVAL **Date** 19 JULY 2013

Project Name
REDEVELOPMENT OF
31 WHEAT ROAD, SYDNEY






PROPOSAL SHADOW

JUNE 21 1230\_

Revision FOR APPROVAL **Date** 19 JULY 2013

REDEVELOPMENT OF
31 WHEAT ROAD, SYDNEY





PROPOSAL SHADOW

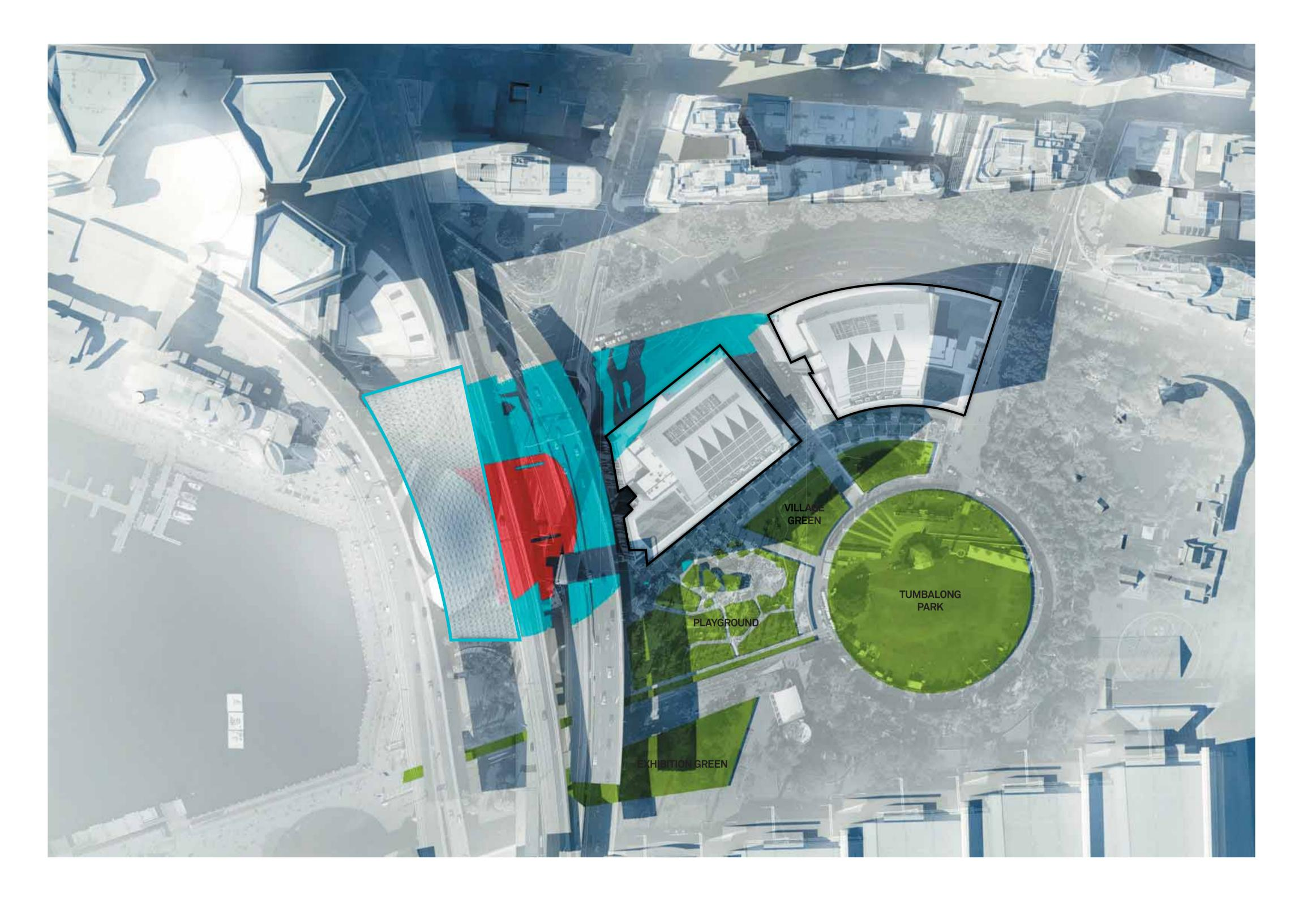
JUNE 21 1300\_

FOR APPROVAL

19 JULY 2013

REDEVELOPMENT OF 31 WHEAT ROAD, SYDNEY





PROPOSAL SHADOW

JUNE 21 1330\_

Revision FOR APPROVAL **Date** 19 JULY 2013

REDEVELOPMENT OF
31 WHEAT ROAD, SYDNEY





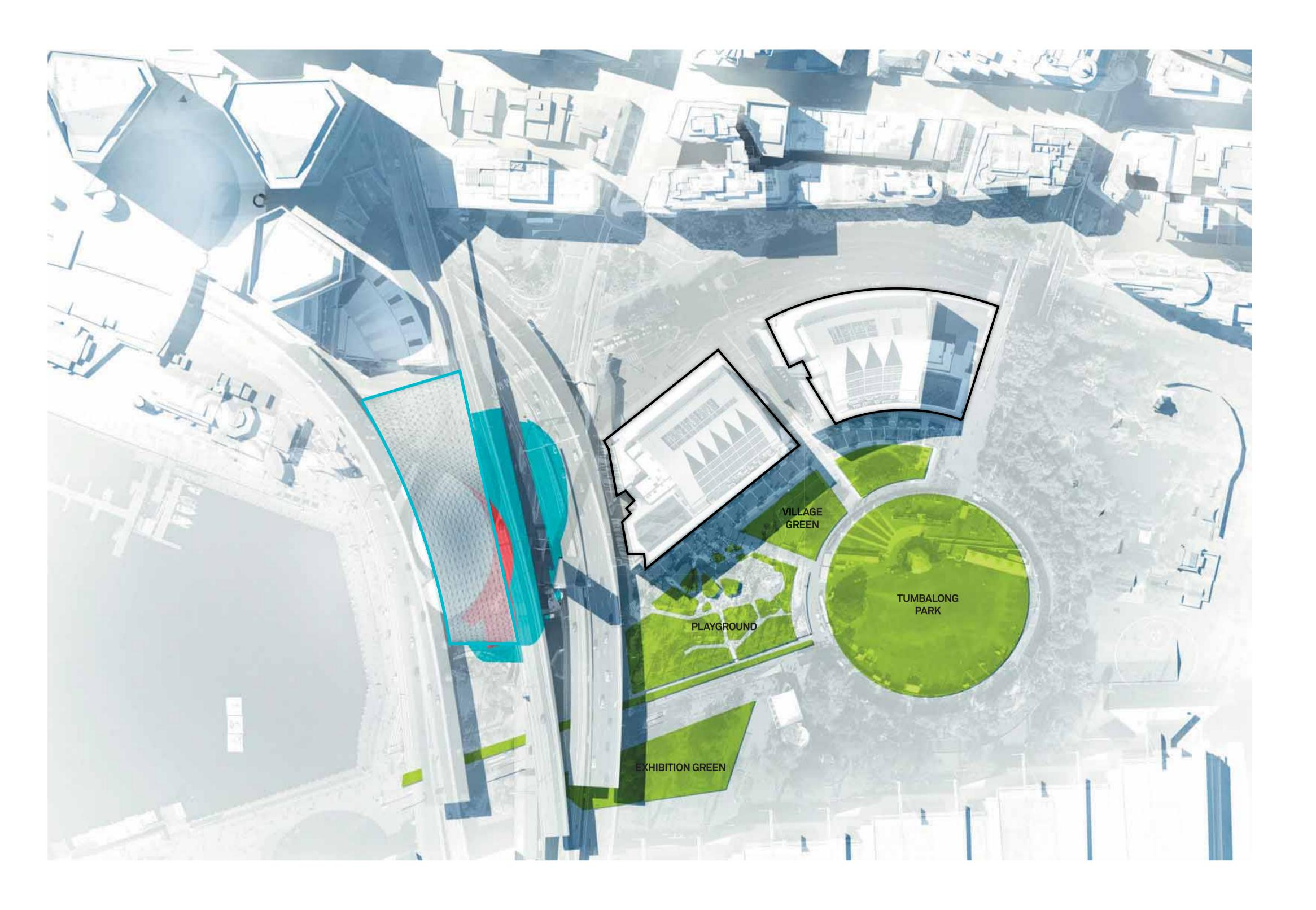
PROPOSAL SHADOW

JUNE 21 1400\_

Revision FOR APPROVAL **Date** 19 JULY 2013

REDEVELOPMENT OF
31 WHEAT ROAD, SYDNEY





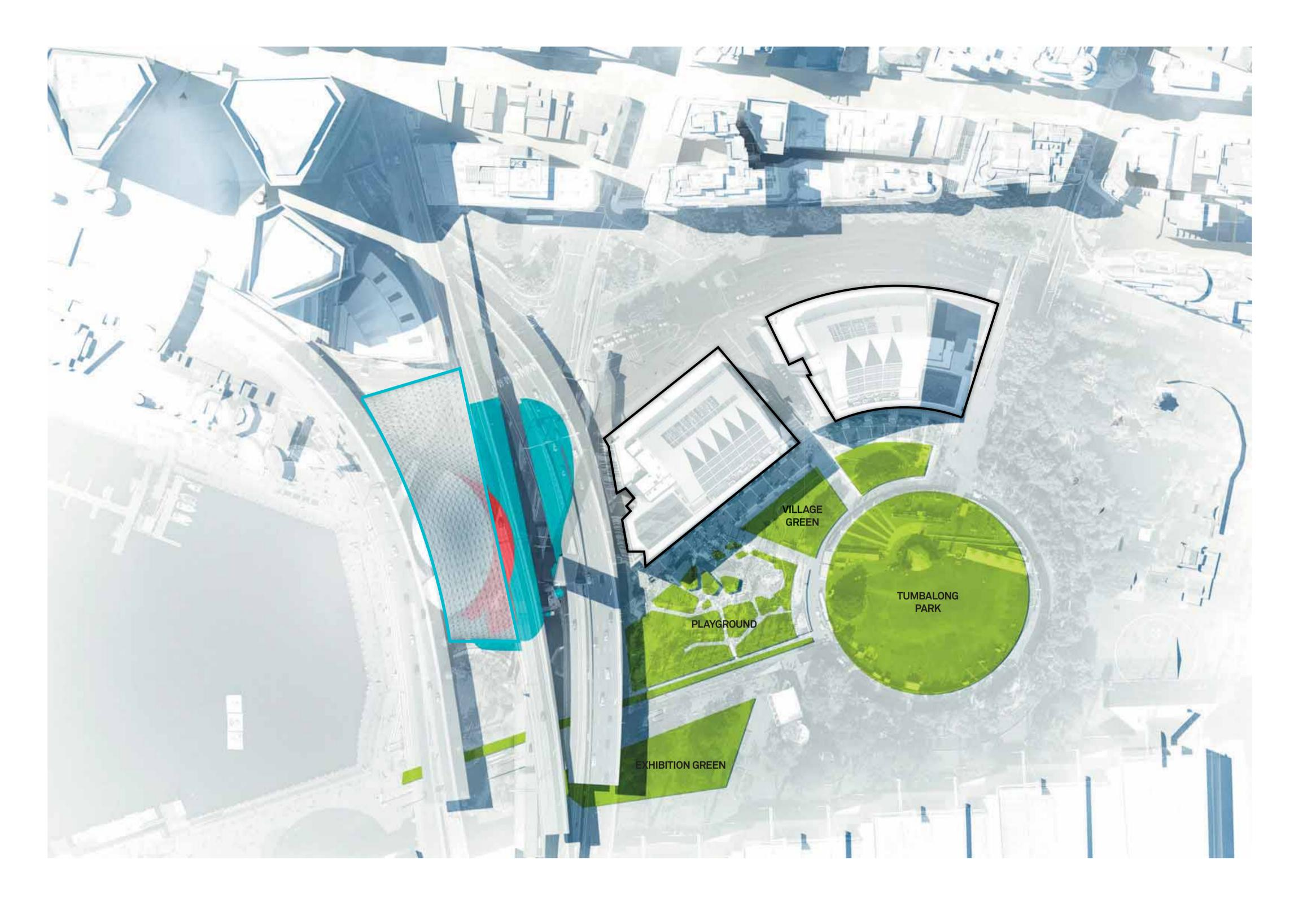
PROPOSAL SHADOW

SEPTEMBER 21 1100\_

**Revision** FOR APPROVAL **Date** 19 JULY 2013

REDEVELOPMENT OF
31 WHEAT ROAD, SYDNEY





PROPOSAL SHADOW

**SEPTEMBER 21 1130\_** 

HASSELL

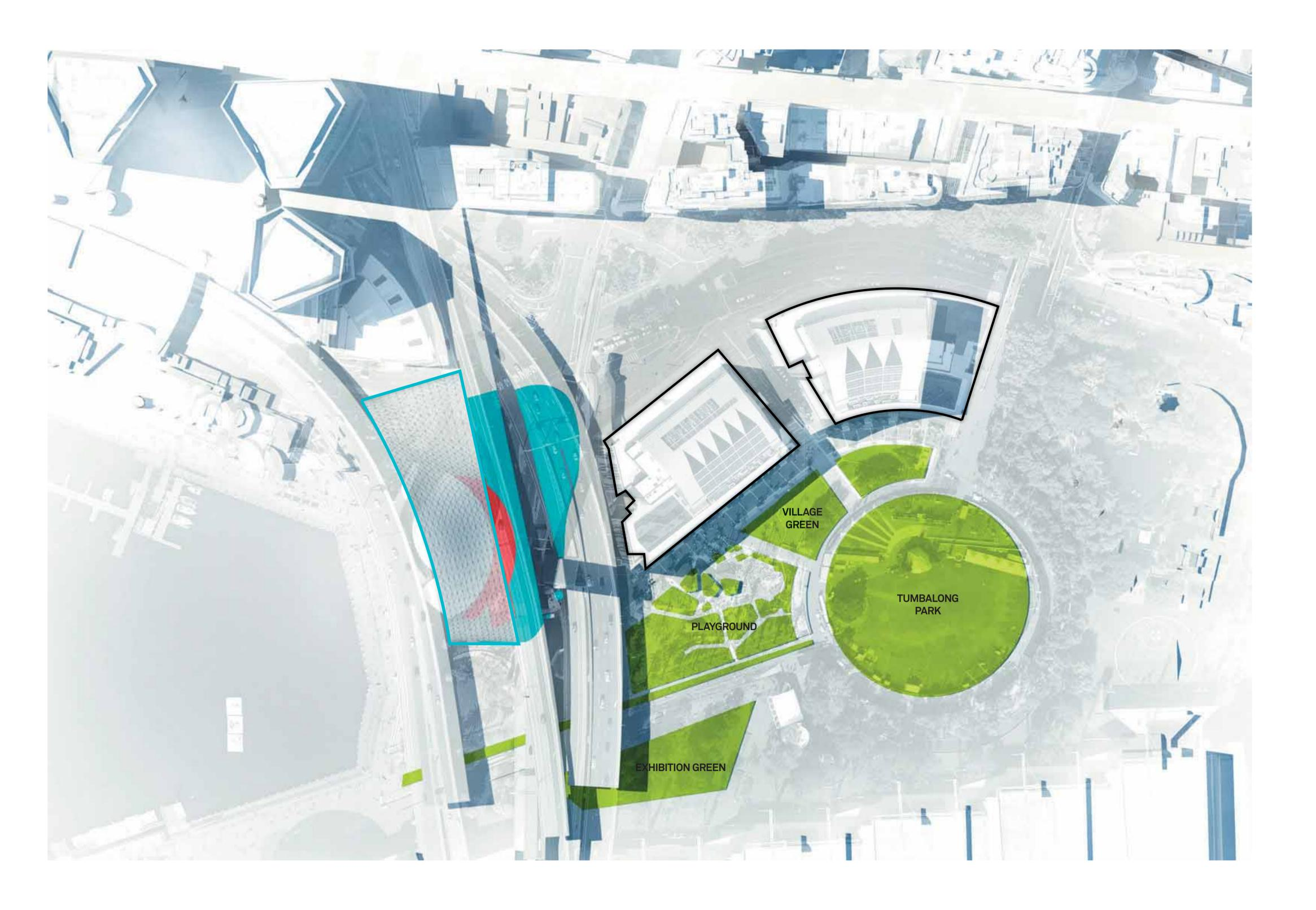
Revision FOR APPROVAL 19 JULY 2013

**Project Name** REDEVELOPMENT OF 31 WHEAT ROAD, SYDNEY









PROPOSAL SHADOW

SEPTEMBER 21 1200\_

HASSELL

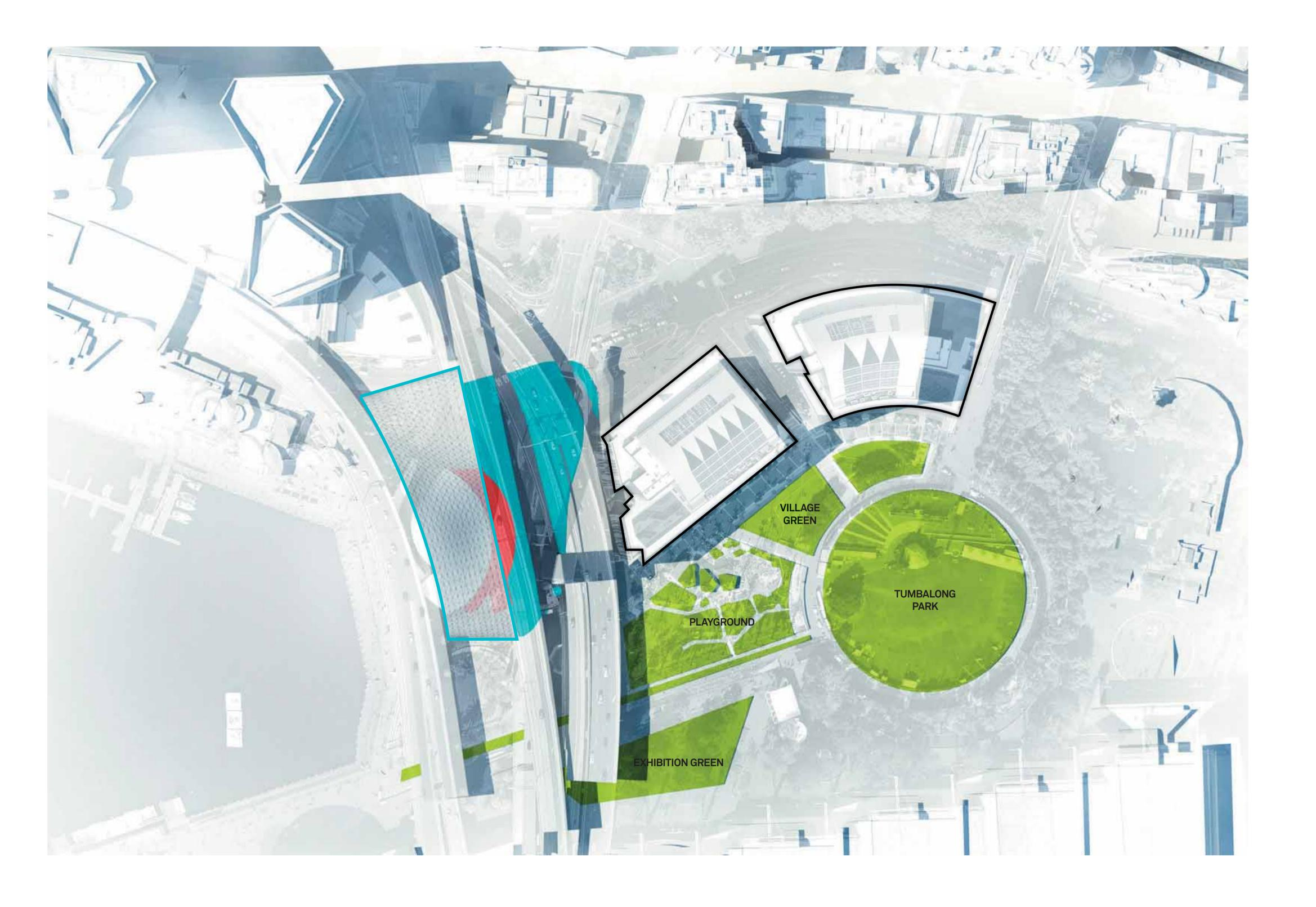
Revision FOR APPROVAL 19 JULY 2013

**Project Name** REDEVELOPMENT OF 31 WHEAT ROAD, SYDNEY









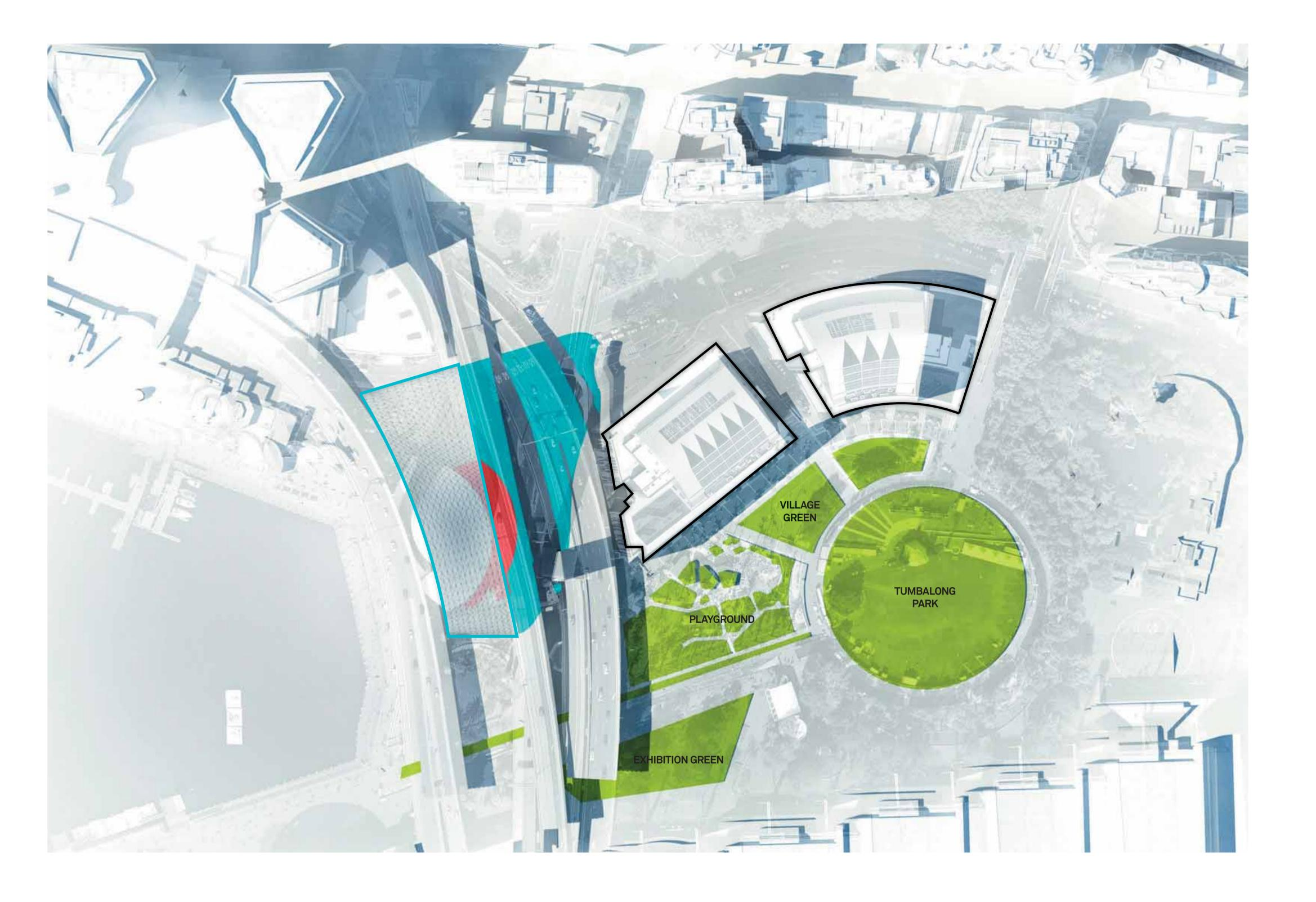
PROPOSAL SHADOW

**SEPTEMBER 21 1230\_** 

Revision FOR APPROVAL 19 JULY 2013

**Project Name** REDEVELOPMENT OF 31 WHEAT ROAD, SYDNEY





PROPOSAL SHADOW

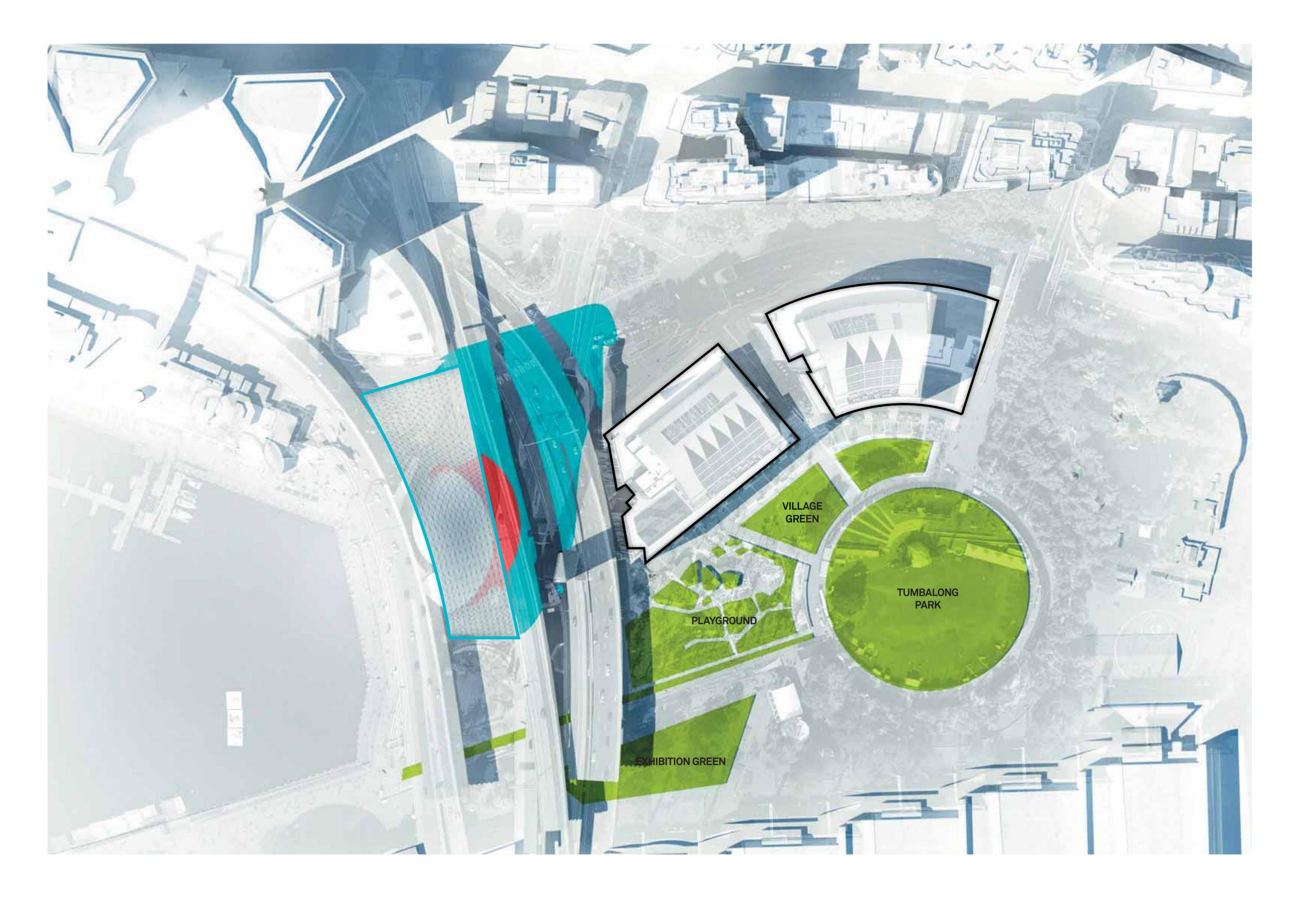
**SEPTEMBER 21 1300\_** 

Revision FOR APPROVAL 19 JULY 2013

**Project Name** REDEVELOPMENT OF 31 WHEAT ROAD, SYDNEY







PROPOSAL SHADOW

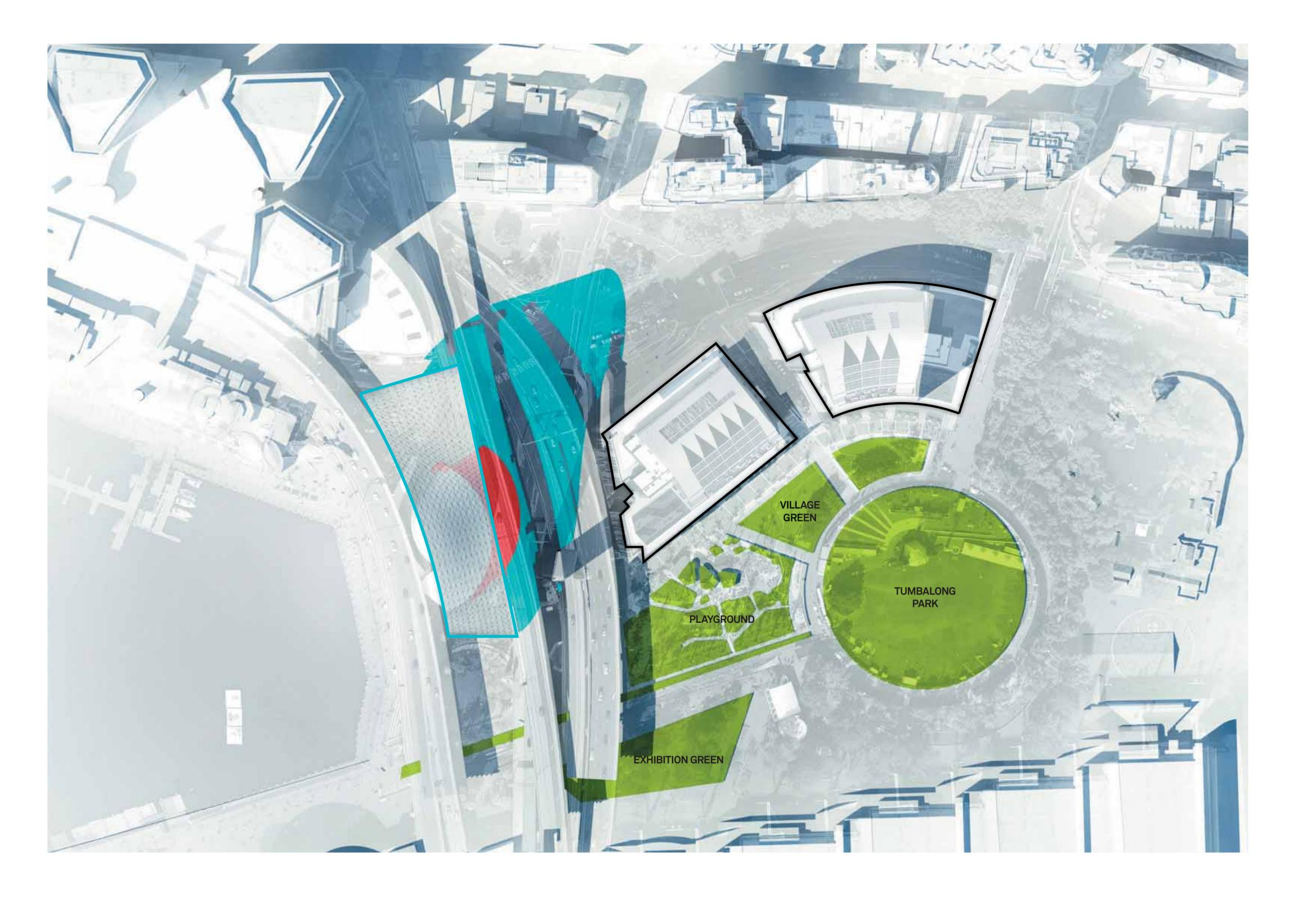
**SEPTEMBER 21 1330\_** 

**Revision**FOR APPROVAL

**Date** 19 JULY 2013 Project Name REDEVELOPMENT OF 31 WHEAT ROAD, SYDNEY







PROPOSAL SHADOW

SEPTEMBER 21 1400\_

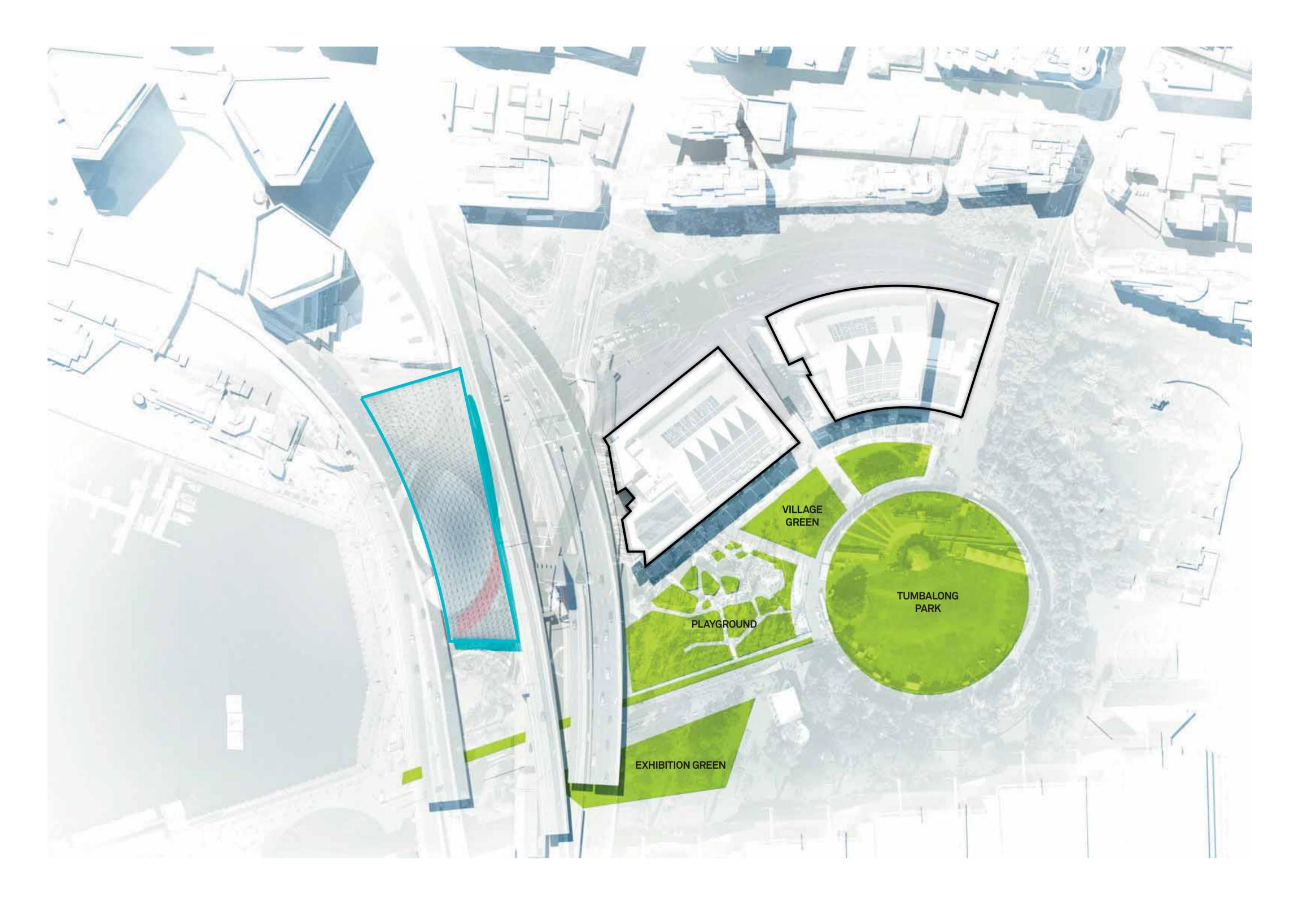
Revision
FOR APPROVAL

**Date** 19 JULY 2013

REDEVELOPMENT OF
31 WHEAT ROAD, SYDNEY







PROPOSAL SHADOW

**DECEMBER 21 1100\_** 

**Revision** FOR APPROVAL

**Date** 19 JULY 2013

REDEVELOPMENT OF
31 WHEAT ROAD, SYDNEY







PROPOSAL SHADOW

**DECEMBER 21 1130\_** 

Revision FOR APPROVAL

19 JULY 2013

**Project Name** REDEVELOPMENT OF 31 WHEAT ROAD, SYDNEY







PROPOSAL SHADOW

**DECEMBER 21 1200\_** 

**Revision**FOR APPROVAL

**Date** 19 JULY 2013 Project Name REDEVELOPMENT OF 31 WHEAT ROAD, SYDNEY







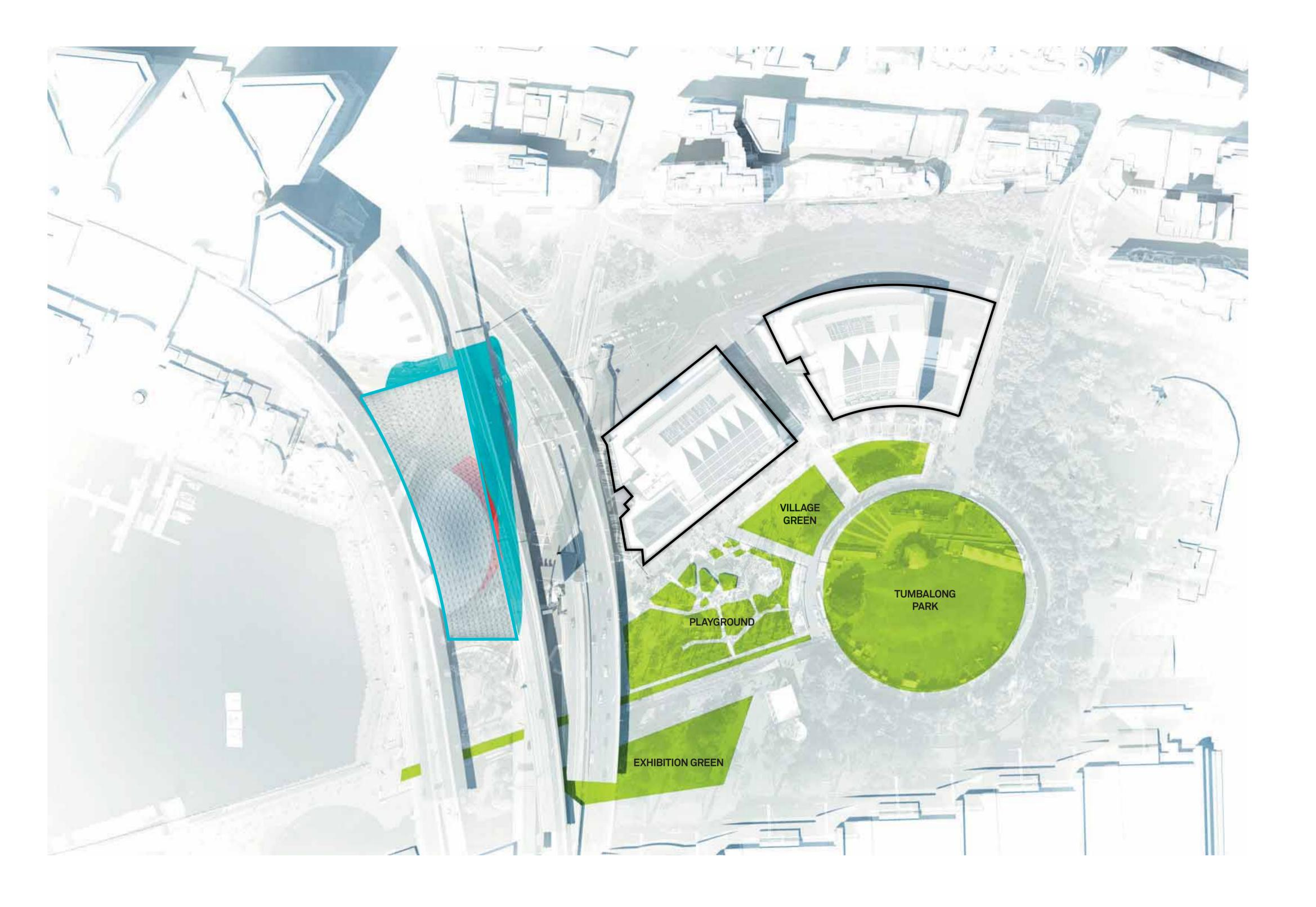
PROPOSAL SHADOW

**DECEMBER 21 1230\_** 

**Revision** FOR APPROVAL

**Date** 19 JULY 2013 Project Name
REDEVELOPMENT OF
31 WHEAT ROAD, SYDNEY





PROPOSAL SHADOW

**DECEMBER 21 1300\_** 

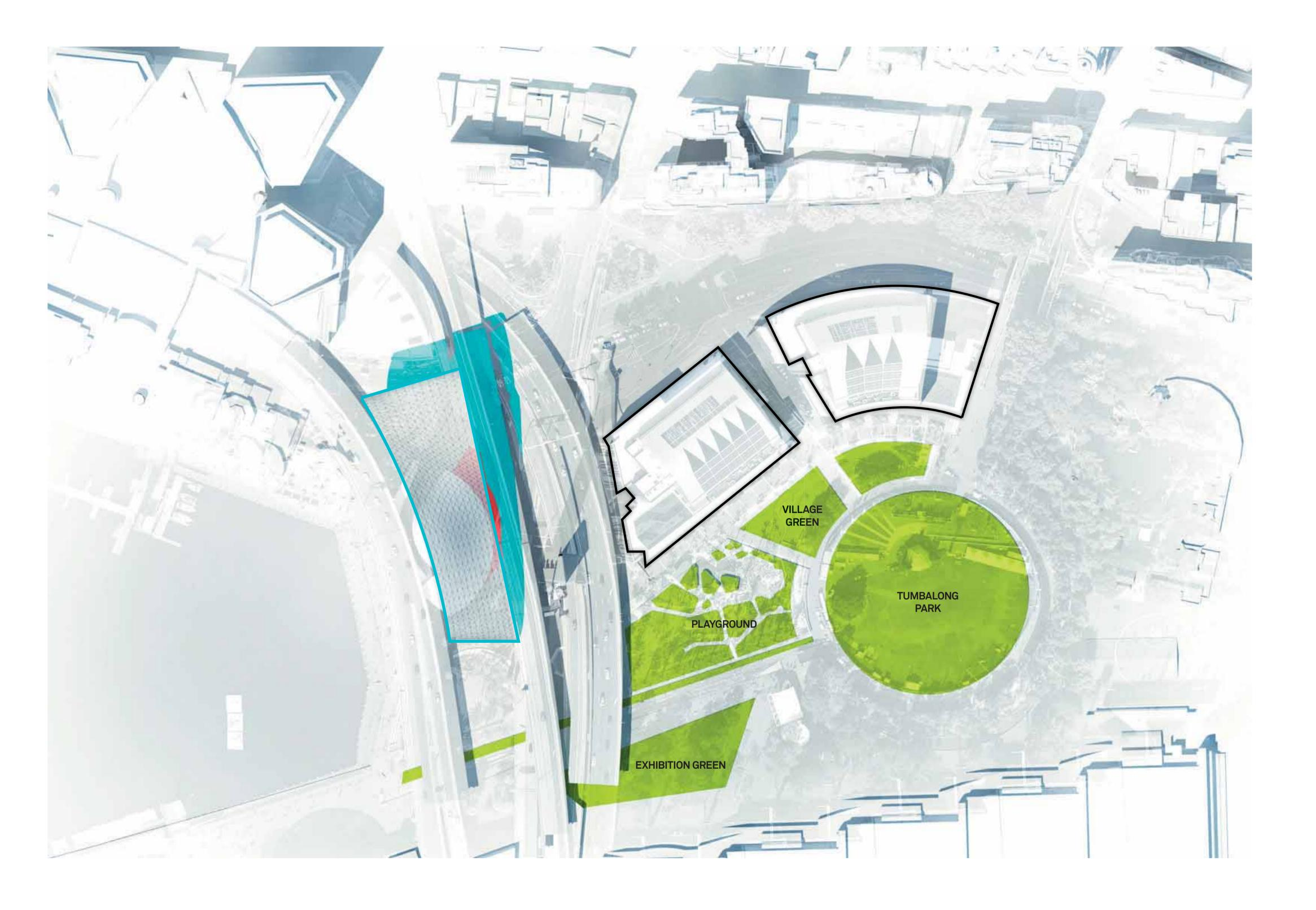
**Revision** FOR APPROVAL

**Date** 19 JULY 2013 Project Name
REDEVELOPMENT OF
31 WHEAT ROAD, SYDNEY









PROPOSAL SHADOW

**DECEMBER 21 1330\_** 

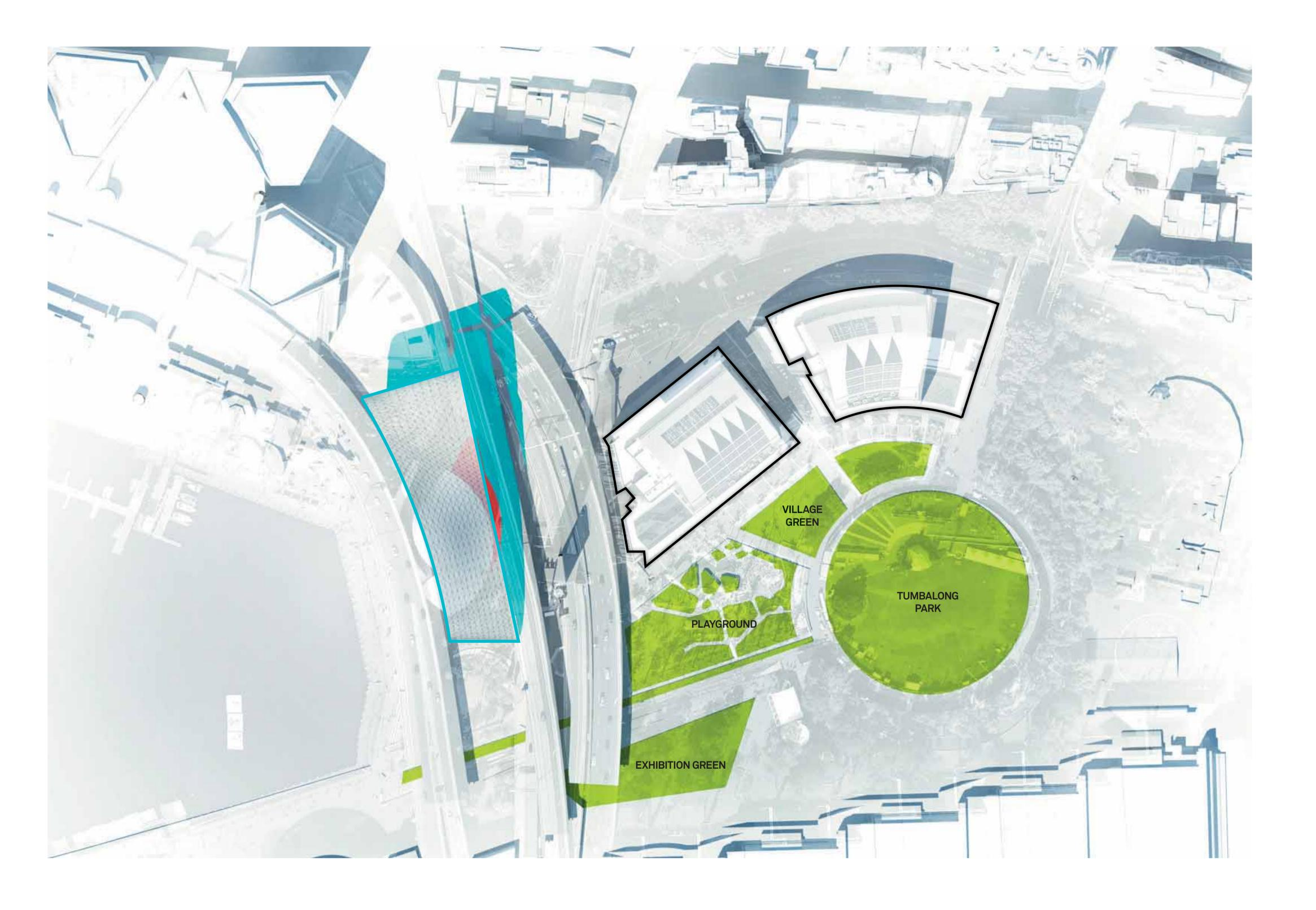
Revision FOR APPROVAL

19 JULY 2013

**Project Name** REDEVELOPMENT OF 31 WHEAT ROAD, SYDNEY







PROPOSAL SHADOW

**DECEMBER 21 1400\_** 

Revision FOR APPROVAL 19 JULY 2013

**Project Name** REDEVELOPMENT OF 31 WHEAT ROAD, SYDNEY



