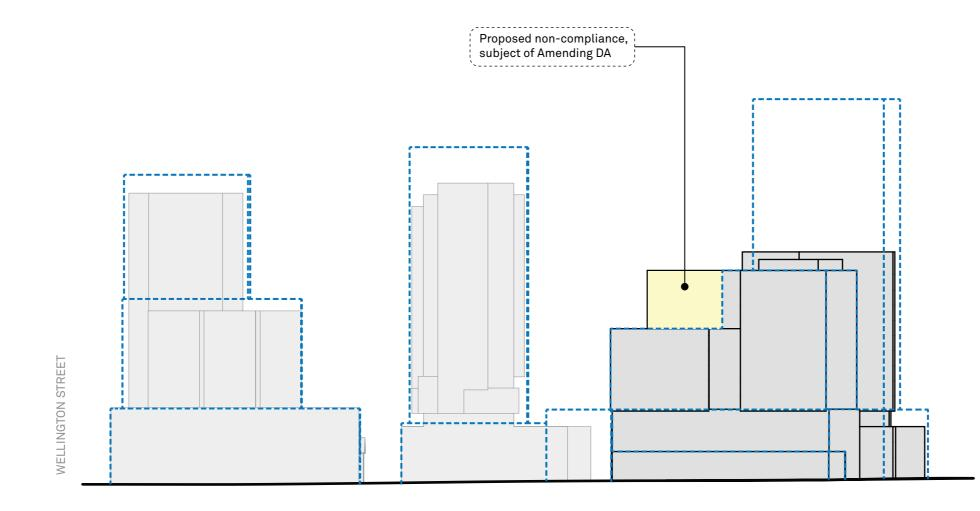
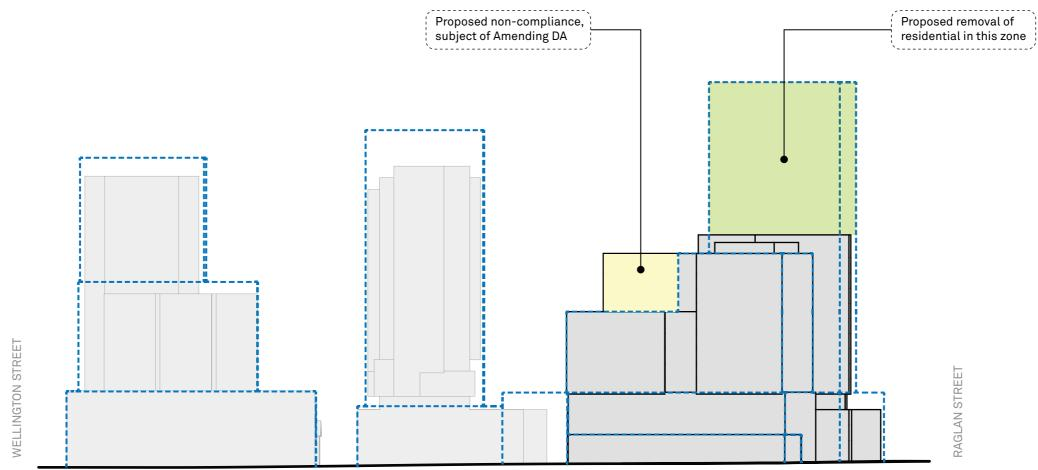


SITE PLAN 1:1000 @ A0

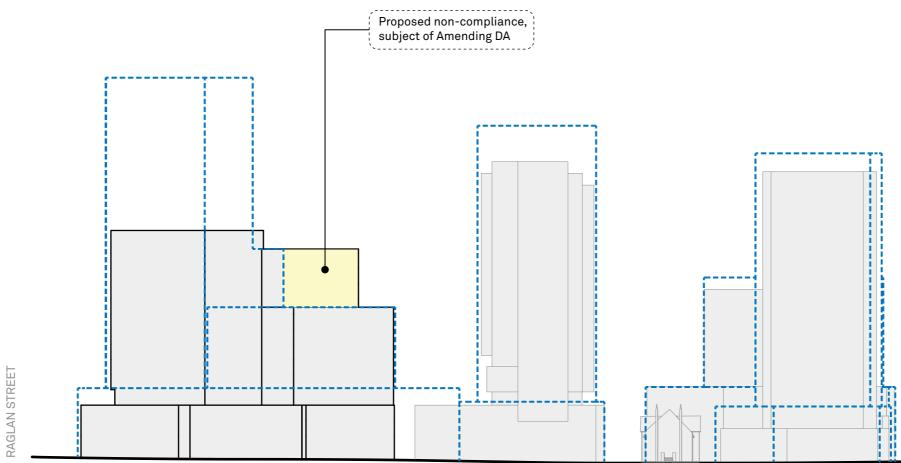


EAST ELEVATION 1:1000 @ A0

RAGLAN STREET



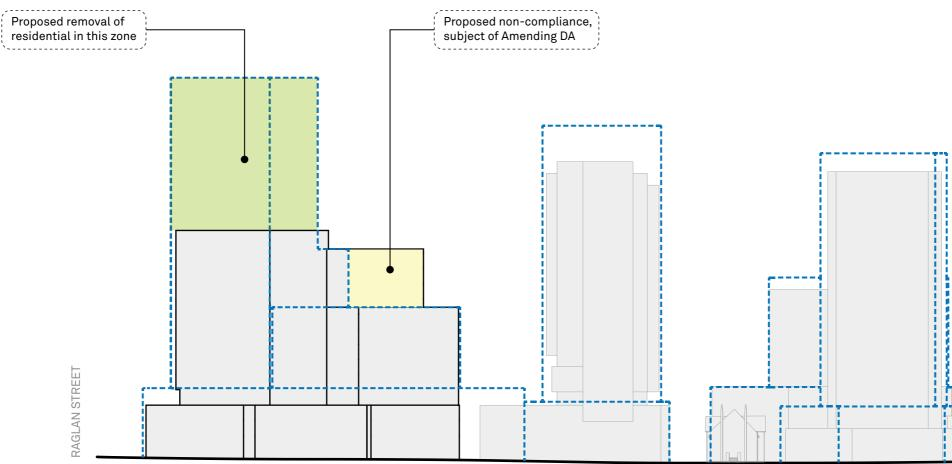
EAST ELEVATION 1:1000 @ A0



WEST ELEVATION 1:1000 @ A0



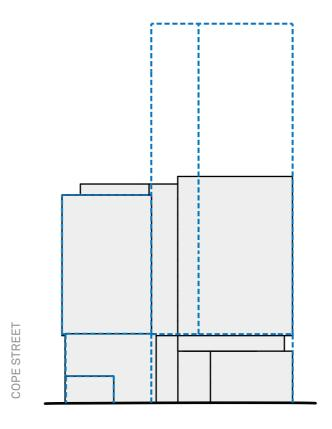
WELLINGTON STREET



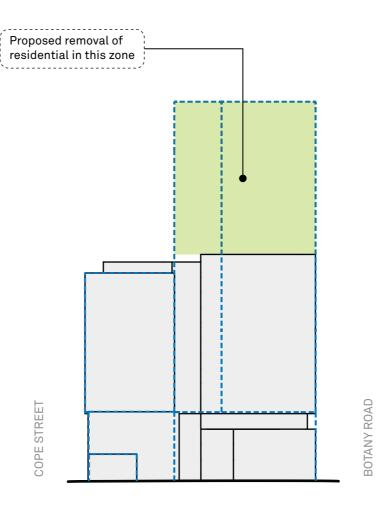
WEST ELEVATION 1:1000 @ A0



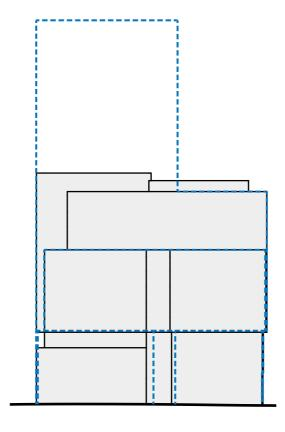
WELLINGTON STREET







NORTH ELEVATION 1:1000 @ A0



BOTANY ROAD



