Notice of Modification

Section 4.55(2) of the Environmental Planning and Assessment Act 1979

As delegate of the Minister for Planning and Public Spaces, I approve the modification of the development consent referred to in Schedule 1, subject to the conditions in Schedule 2.

Mike Young

Executive Director – Energy, Resources and Compliance Department of Planning, Industry and Environment

Sydney 2020

SCHEDULE 1

The development consent (05_0117) for the Moolarben Coal Project Stage 1, granted by the Minister for Planning on 6 September 2007.

SCHEDULE 2

1. In the list of DEFINITIONS, delete the following terms and their definitions: "DEC", "Dol Lands and Water", "DRG", "OEH", "P&I", "RMS" and insert the following in alphabetical order:

BCD Biodiversity and Conservation Division, within the Department DAWE Commonwealth Department of Agriculture, Water and the

Environment

DoE Department of Education

DPIE Water Water Group, within the Department

MEG Regional NSW – Mining, Exploration and Geoscience

Resources Regulator Resources Regulator within the Department of Regional NSW

TfNSW Transport for NSW

- 2. In the definition for "Department", after "Planning", insert ", Industry".
- 3. In the definition for "EA":
 - a. in the third last dot point, delete "and" after "(MOD 12);";
 - b. in the second last dot point, delete the full stop after "November 2016" and replace with ";";
 - c. in the last dot point, after "(MOD 14)";
 - i. delete the full stop and replace with "; and"; and
 - ii. insert:
 - Modification Report Moolarben Coal Complex UG4 Ancillary Works Modification dated 1 October 2019, associated Submissions Report dated November 2019, Supplementary Submissions Report dated November 2019 and supplementary information dated 9 March 2020 (MOD 15).
- 4. In the definition for "Minister", after "Planning", insert "and Public Spaces".
- 5. Delete all references to "Dol Lands and Water" and replace with "DPIE Water".
- 6. Delete all references to "DEC" and replace with "DoE".

NSW Government

- 7. Delete all reference to "DRG" and replace with "Resources Regulator", except in condition 68(c) of Schedule 3.
- 8. Delete all references to "RMS" and replace with "TfNSW".
- 9. Delete all references to "OEH" and replace with "BCD", except in:
 - a. the note in condition 34A Schedule 3; and
 - b. the second paragraph of condition 35B of Schedule 3.
- 10. In the note in condition 5A of Schedule 2, delete all words after "Schedule 3".
- 11. In Tables 1, 2A and 3A of Schedule 3, delete the rows in relation to Land Number (or Receiver ID) '63'
- 12. In condition 35B of Schedule 3:
 - a. delete the reference to "DoEE" and replace with "DAWE"; and
 - b. in the second note, delete "Figure 8.2 of".
- 13. After condition 35D of Schedule 3, insert:
 - 35E. Within two years of the determination of Modification 15, unless otherwise agreed by the Secretary, the Proponent must retire the biodiversity credits specified in Table 12B below, in accordance with the *Biodiversity Offsets Scheme* of the BC Act.

 Table 12B: Summary of Supplementary Biodiversity Offset Strategy (MOD 15)

Biodiversity Credit Type	Credits required ²					
Ecosystem Credits						
PCT 281 ¹						
Rough-Barked Apple - red gum - Yellow Box woodland on alluvial clay to loam soils on valley flats in the northern NSW South Western Slopes Bioregion and Brigalow Belt South Bioregion ¹	42					
PCT 479						
Narrow-leaved Ironbark- Black Cypress Pine - stringybark +/- Grey Gum +/- Narrow-leaved Wattle shrubby open forest on sandstone hills in the southern Brigalow Belt South Bioregion and Sydney Basin Bioregion	59					
PCT 1711						
Tantoon - Lepyrodia leptocaulis shrubland on sandstone drainage lines of the Sydney Basin	10					
Total	111					
Species Credits						
Gang-Gang Cockatoo	9					
Glossy-Black Cockatoo	9					
Large-eared Pied Bat	135					
Eastern Cave Bat	135					
Tylophora linearis	26					

Portions of this community are listed as or meets the criteria for White Box-Yellow Box-Blakely's Red Gum Woodland EEC under the BC Act and White Box-Yellow Box-Blakely's Red Gum Grassy Woodland and Derived Native Grassland CEEC under the EPBC Act.

35F. Within two years of the determination of Modification 15, unless otherwise agreed by the Secretary, the Proponent must retire ecosystem credits equivalent to the 3.25 ha area of

2

^{2.} The credits listed in Table 12B have been calculated in accordance with the Biodiversity Assessment Method (as at 1 October 2019).

surface disturbance activities approved under Modification 15 located within Offset Area 2 and include at least:

- (a) 0.75 hectares of PCT 281 Rough-Barked Apple red gum Yellow Box woodland on alluvial clay to loam soils on valley flats in the northern NSW South Western Slopes Bioregion and Brigalow Belt South Bioregion¹; and
- (b) 2.5 hectares of PCT 479 Narrow-leaved Ironbark- Black Cypress Pine stringybark +/- Grey Gum +/- Narrow-leaved Wattle shrubby open forest on sandstone hills in the southern Brigalow Belt South Bioregion and Sydney Basin Bioregion.

The retirement of ecosystem credits must be carried out in accordance with the *Biodiversity Offsets Scheme* of the BC Act.

Note 1: Portions of this community is listed as or meets the criteria for White Box-Yellow Box-Blakely's Red Gum Woodland EEC under the BC Act and White Box-Yellow Box-Blakely's Red Gum Grassy Woodland and Derived Native Grassland CEEC under the EPBC Act.

14. After condition 55 of Schedule 3, insert:

55A. Prior to the commencement of construction works associated with the northern dewatering sites (described in MOD 15), the Proponent must upgrade the intersection of Ulan Road and Saddlers Creek Road to the satisfaction of the appropriate roads authority and in consultation with DPIE Crown Lands. The intersection upgrade is to be designed and constructed in accordance with the *Guide to Road Design* (Austroads) and any relevant TfNSW supplements.

55B. Prior to the commencement of the operation of the new downcast ventilation shaft compound (described in MOD 15), the Proponent must construct a new intersection on Ulan Road to the satisfaction of the appropriate roads authority. The intersection upgrade is to be designed and constructed in accordance with the *Guide to Road Design* (Austroads) and any relevant TfNSW supplements.

15. In condition 58 of Schedule 3:

- a. delete "and" at the end of subparagraph (a);
- b. delete the full stop at the end of subparagraph (b) and replace with "; and"; and
- c. after subparagraph (b), insert:
 - (c) take all reasonable steps to minimise traffic safety issues and disruption to local road users during road upgrade works.
- 16. In condition 68(c) of Schedule 3, delete the reference to "DRG" and replace with "MEG".
- 17. In condition 78A of Schedule 3:
 - a. delete "each of the longwalls LW9 to LW14" and replace with "longwall LW12";
 - b. delete subparagraph (a) and replace with:
 - (a) prepare a report:
 - analysing the subsidence, surface water, and groundwater impacts of the cumulative progress of longwall mining for the project on the Goulburn River and the Drip, including consideration of data collected from the previously mined panels up to and including commencement in longwall LW11;
 - ii. updating the predicted impacts based on the available local data and current scientific understanding of these relevant fields (demonstrating compliance with the requirements of this approval);
 - c. delete all words after "the expert review;" in subparagraph (c), excluding the note, and insert:

to the satisfaction of the Secretary

18. After Figure 2.1 in Appendix 2, insert:

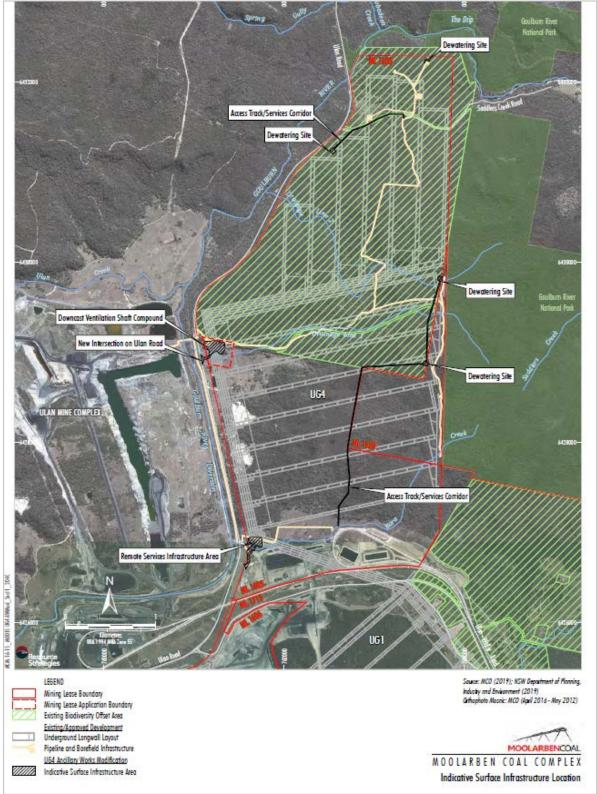
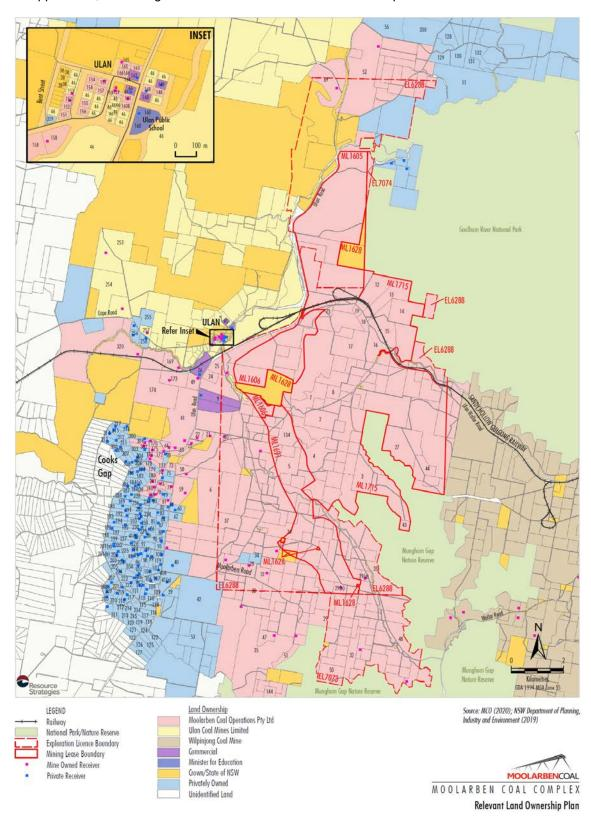


Figure 2.2 - Location of Surface Infrastructure associated with MOD 15

- 19. In Appendix 3, within the table, delete:
 - a. the first dot point under 'Biodiversity'; and
 - b. the last bullet point under 'Rehabilitation'.

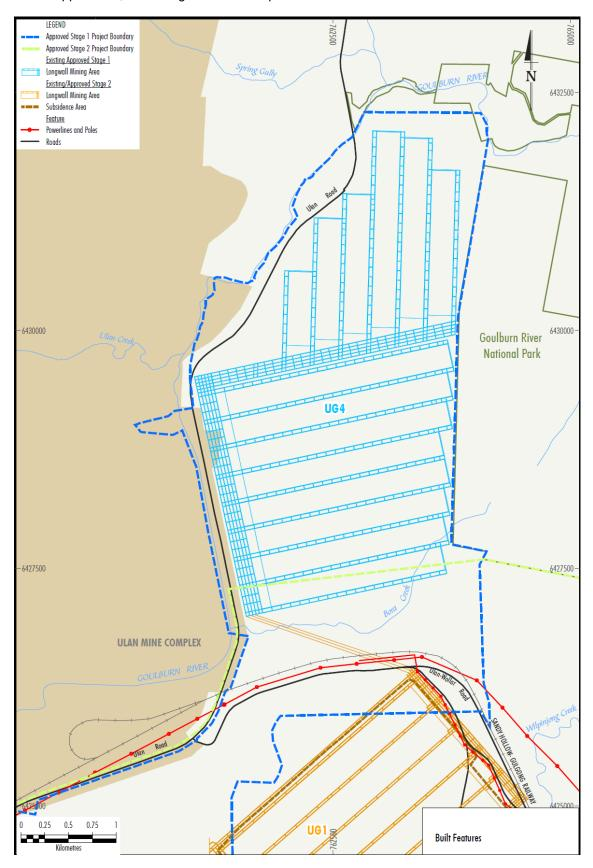
20. In Appendix 5, delete Figure 5.1 and the associated table and replace with:



Ref No	Landholder	Ref No	Landholder	Ref No	Landholder	Ref No	Landholder
1-8	Moolarben Coal Operations Pty Ltd	101	RD & DMZ Hull	188	KR & T Fielding	304	G Balajan
	Orica Australia Pty Limited		PJ Kearns	189	GA Fay	305	L Barisic & M Aul
	Moolarben Coal Operations Pty Ltd		KA Roberts		T & LK Sahyoun	306	E Armstrong
	JE Mullins & CD Imrie	La Control of the Con	SB Burnett & SL Grant		BW & TS Lasham	307	M Chant & NK Young
	Moolarben Coal Operations Pty Ltd		RA & LA Deeben		D Williams	308	NA Dower
	Forty North Pty Limited		DJ & N Katsikaris		DJ Moloney	309	GS Maher
	Moolarben Coal Operations Pty Ltd		TB & JH Reid		PM & K Potts	310	KI Death
	T Rheinberger		ZJ & M & AA Raso		R Cottam	311	BJ & LC Williamson
	Moolarben Coal Operations Pty Ltd		R Varga		F Soxberg & M Weir	312	MS & JJ Ioannou
	The State of New South Wales		DA Evans		PGG & I Neilsen	313	NJ & BDE Procy
	RM & DJ Sprigg		SM & JH Papps		GR & ME Metcalfe	314	SL Ford
	JM Devenish		GJ & NJ McEwan		PGG & I Nielsen	315	WJ Richards & BJ Uzelac
	Moolarben Coal Operations Pty Ltd		NJ & LM Croft		VK Grimshaw	316	CR Vassel & CM Williams
	PP Libertis		CPG Ratcliff		KR & GM Towerton	317	RJ Hore & V Bingham
	C & L Schmidt		TF & K Holland		H & VF Butler	320	Moolarben Coal Operations Pty
					DJ Miller		
	Moolarben Coal Operations Pty Ltd		PR McLean			329	G Tuck-Lee
	Advance Energy		DJ & SM Reid		RB & JE Donnan	330	Nwiron Pty Limited
	Moolarben Coal Operations Pty Ltd/		JM Dick		DW Sparrow & M Tallan		
	Ulan Coal Mines Limited		A Scott		CA Marshall & R Vella		
	North-Eastern Wiradjuri Wilpinjong Community Fund Limited		PJ Kearns		AA & DM Smith		
	Moolarben Coal Operations Pty Ltd		PS & DR Ord		SA & CR Hasaart		
	WD & MS Bryant		EJ Cullen		F Mawson		
	V Cundy		WF Wirth		JM & AM Tebutt		
	Moolarben Coal Operations Pty Ltd		G Tuck-Lee & Symons		SA McGregor & WJ Gray		
	CL Rayner & DM Mundey		WJ & HE Bailey		E & M Lepik		
	TJ O'Malley		DB McBride		D & J Parsonage		
52	R Menchin	126	MP Julian		RK & EG O'Neil		
3	Moolarben Coal Operations Pty Ltd	127	BKT & SA Bracken	215	SG & PM Green		
54	Moolarben Coal Operations Pty Ltd	128	AW Sims	216	G Holland & FA Handicott		
56	Rostherne Pty Limited	129	M Yelds	217	CA Francis		
59	Moolarben Coal Operations Pty Ltd	130	GP McEwen	219	T & S Riger		
70	DJ & A Coventry	131	GR & RA King	220	SJ Rusten & NJ Smith		
71	Moolarben Coal Operations Pty Ltd	132	N Atkins	221	The State of New South Wales		
73-74	Moolarben Coal Operations Pty Ltd	134	Moolarben Coal Operations Pty Ltd	222	BJ Purtell		
75	P Ban	144	Moolarben Coal Operations Pty Ltd	223	EW Palmer & JM Stewart		
76-78	Moolarben Coal Operations Pty Ltd	148	Moolarben Coal Operations Pty Ltd	224	RS & PCC Dupond		
	PTJ & SE Nagle		Mid-Western Regional Council		G & RF Doualetas		
	W & D Sebelic		Moolarben Coal Operations Pty Ltd		LAA & FC Muscat		
	Moolarben Coal Operations Pty Ltd		Ulan Coal Mine Limited		WP & JA Hughes		
	SC Hungerford & MC Clemens		Moolarben Coal Operations Pty Ltd		JJ & BA Lowe		
	CF & CR Wall		Minister For Education And Training		DA Hoole & DT Rawlinson		
	DS Sebelic		Moolarben Coal Operations Pty Ltd		T Morrison & SM Benny		
	J & Z Nikolovski		Moolarben Coal Operations Pty Ltd		L & JA Haaring		
	NW Harris		Rowmint Pty Limited		K & D Boal		
	BJ & K Howe		Moolarben Coal Operations Pty Ltd		D & L Gow		
	BC Mayers		PJL Constructions Pty Limited		LM & RS Wilson		
	MV & HM Glover & E & BJ Tomlinson		Moolarben Coal Operations Pty Ltd		RG & CA Donovan		
	SA Powell		AD & SA McGregor		B & S Stokes		
	HM Graham		Moolarben Coal Operations Pty Ltd		B Powell		
	VA Pullicino & J, S & G Bonnici		PR Stone		Moolarben Coal Operations Pty Ltd		
	F & M Fenech		Moolarben Coal Operations Pty Ltd		Ulan Coal Limited		
	LK Mitternayer		CD & LL Barrett		M Puckeridge		
	₩ T 4 (M, M)		SM Forster		RC Campbell		
	BJ Withington						
	D Laziác		J Dutoitcook		Ulan Coal Limited		
	DJ & MD Smith		R & EA Steines		PM & CD Elios		
	ME & JJ Piper		(a&b) LA Stevenson		CM Collins & CY Marshall		
	JR Moles & AJ Newton		RW & U Adamson		Moolarben Coal Operations Pty Ltd		
00	W Ellem	187	BT & KM Feeney	303	HJ Ungaro		

NSW Government Department of Planning, Industry and Environment

21. In Appendix 7, delete Figure 7.2 and replace with:



22. In Appendix 8, after Figure 8.2, insert:

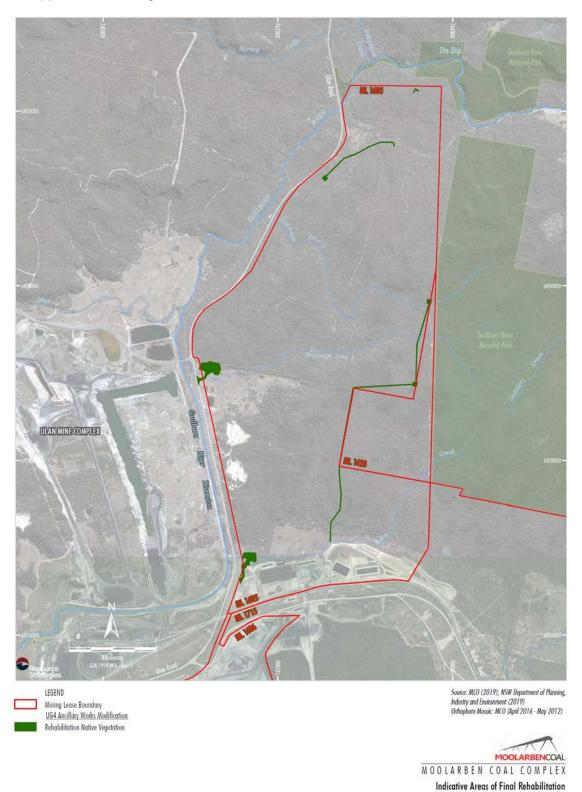


Figure 8.3: Indicative Rehabilitation Areas associated with MOD 15

23. In Appendix 9, delete the figure and its heading and replace with:

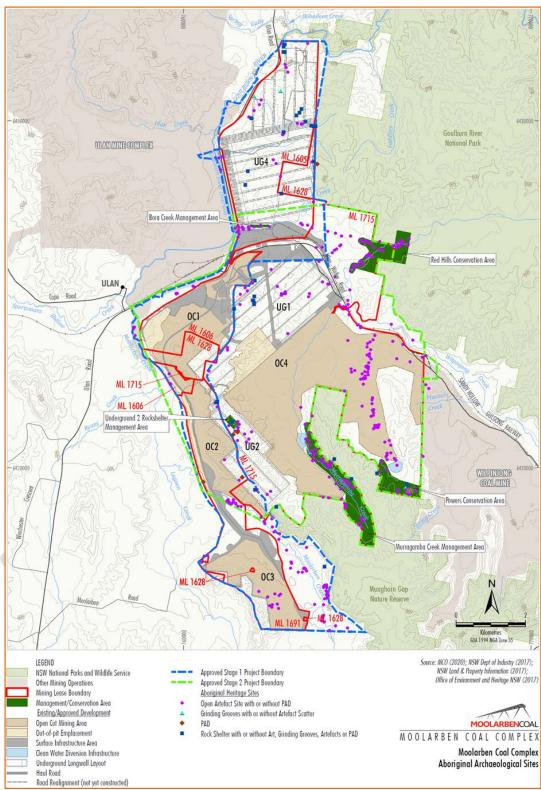


Figure 9.1: Aboriginal Cultural Heritage sites

24. In Appendix 9, add the following rows to the bottom of the table:

36-3-3470	S1MC460	Isolated find
36-3-3471	S1MC461	Isolated find

25. In Appendix 10, delete the figure and replace with:

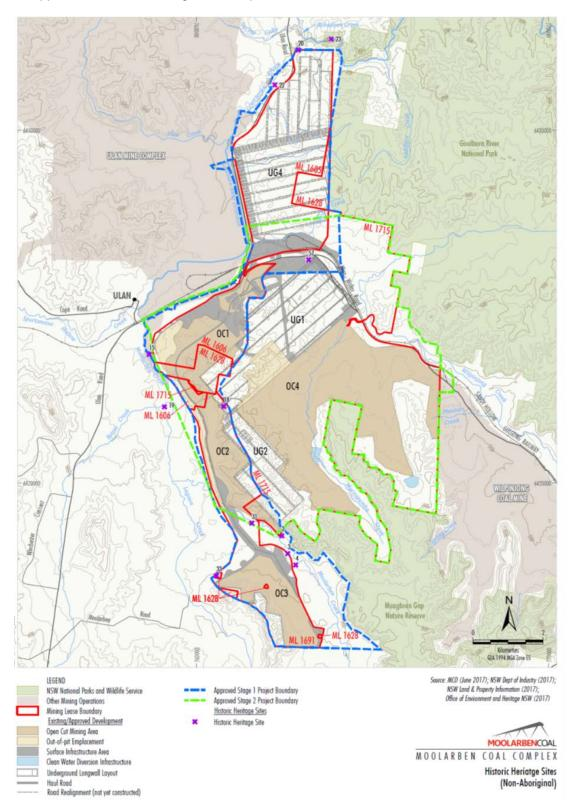


Figure 10.1: Historic Heritage sites

26. Update the Table of Contents to reflect the above changes.

End of modification (05_0117 MOD 15)