


KEY PLAN CELC / ADMIN

CELC OPEN SPACE CALCULATIONS

| ROOM | AREA |
|-------------------|----------------------|
| CELC OUTDOOR PLAY | 715.5 m² |
| CELC OUTDOOR PLAY | 712.1 m ² |
| | 1427.6 m² |
| | |

7.14m² / Student



- AMENITIES
- AMENITIES STAFF
- INDOOR
- INTERNAL STORAGE
- LANDSCAPE
- OUTDOOR
- OUTDOOR STORAGE
- STAFF
- STORAGE

^{client} Catholic Education Diocese of Parramatta (CEDP)

Darcy Road, Westmead

address

| RE | | ΛIΝ | IARY |
|-------|----------|-----|------|
| drav | vn: | | J |
| chec | ked: | | C |
| verif | ied: | | C |
| shee | et size: | | A |
| scale | 2: | | 1:25 |
| | 1 | 3 | 20m |

PROPOSED FLOOR PLAN



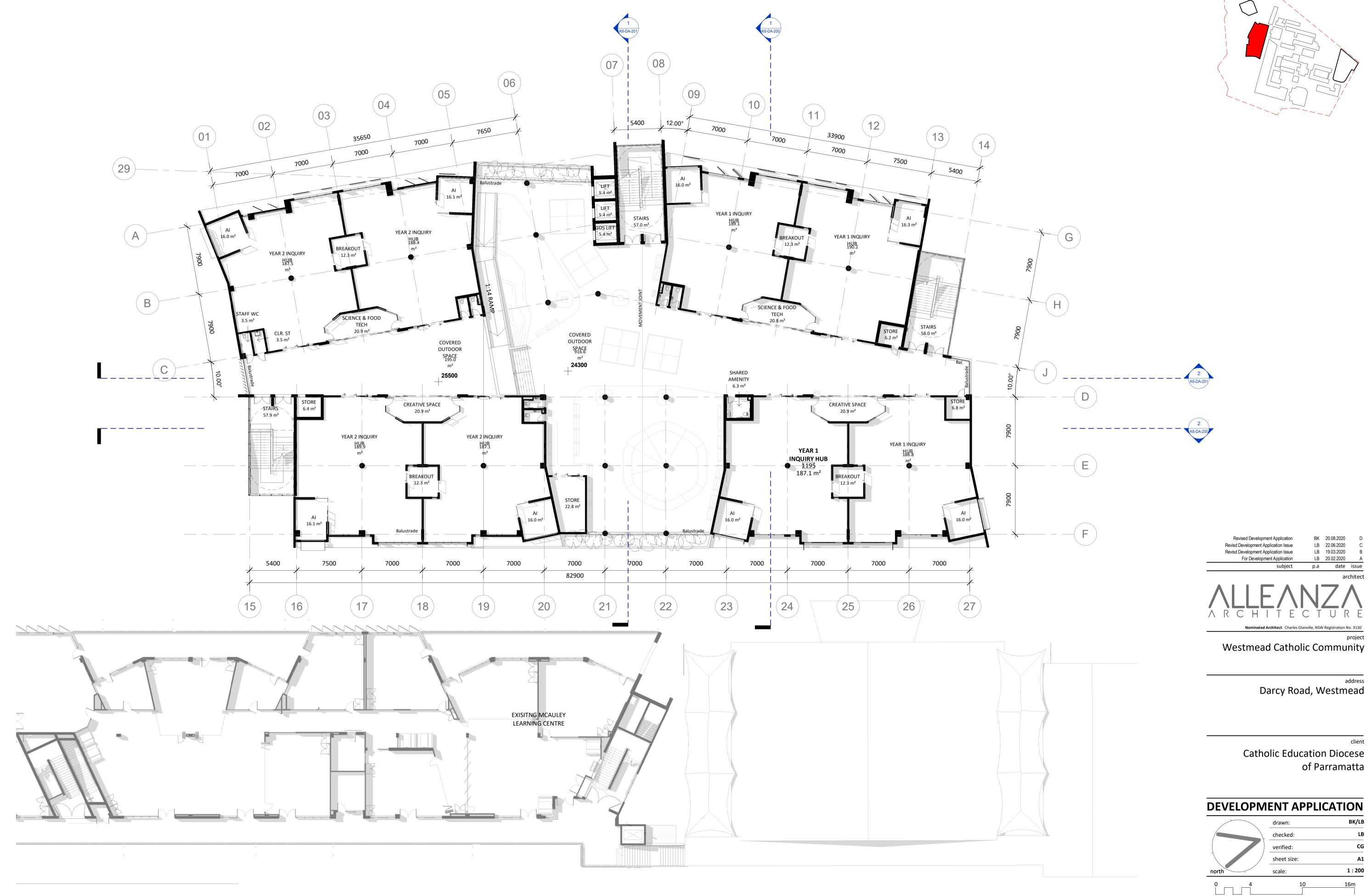


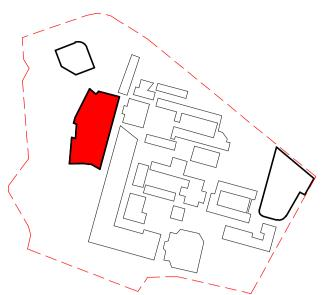
C





FLOOR PLAN - GROUND FLOOR
sheet19122K6-DA-100Dproject_no.sheet_no.issue





address Darcy Road, Westmead

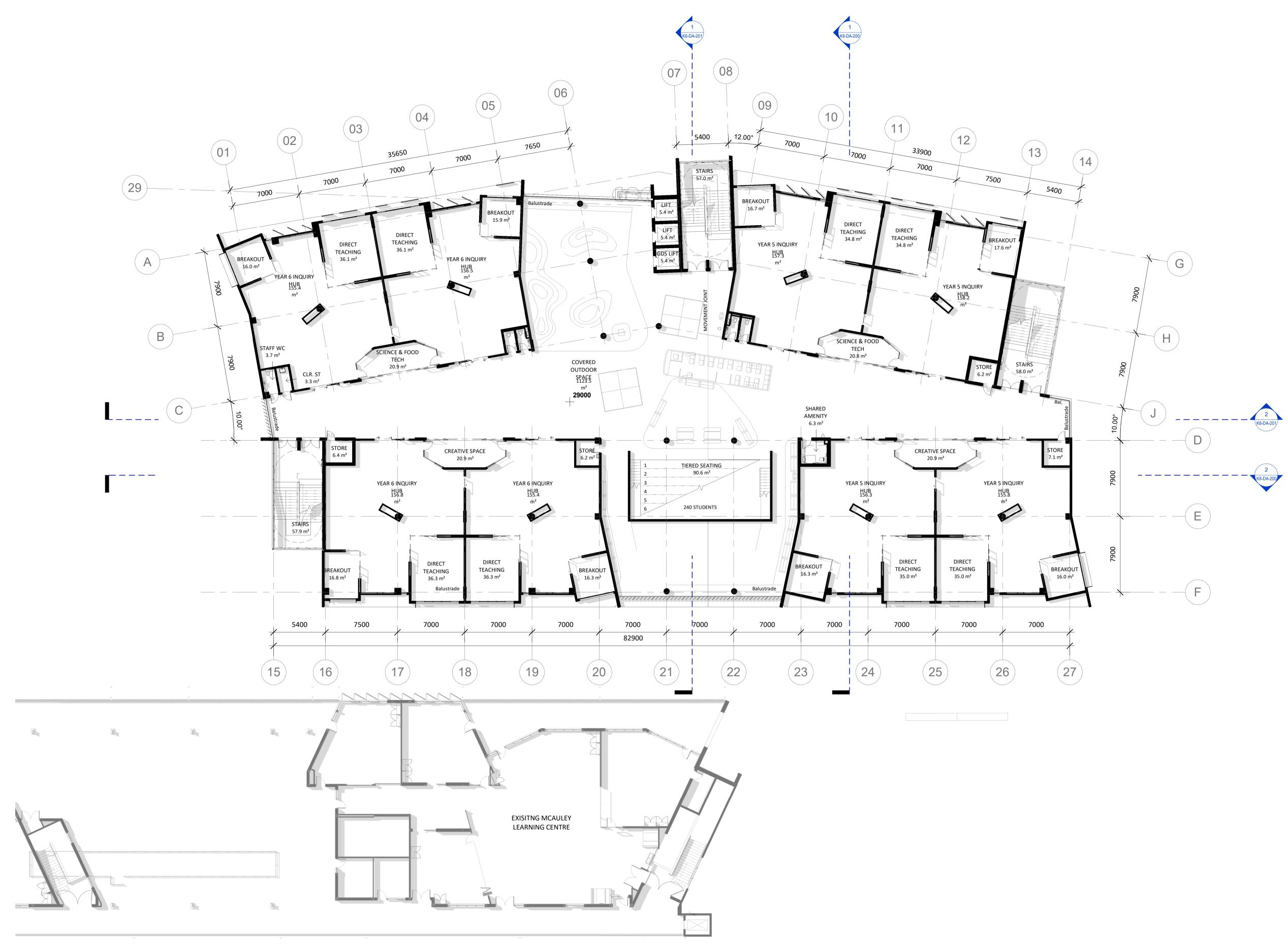
client Catholic Education Diocese of Parramatta

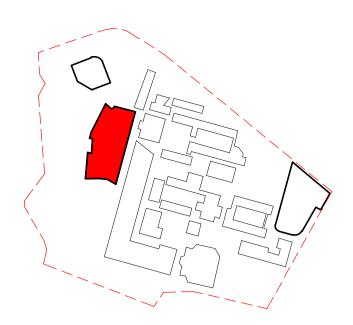
| DEVELOPMENT APPLICATION | | | |
|--------------------------------|----------------|---------|--|
| | drawn: | BK/LB | |
| | checked: | LB | |
| | verified: | CG | |
| | sheet size: | A1 | |
| north | scale: | 1 : 200 | |
| 0 4 | 10 | 16m | |
| FI | loor plan - Le | VEL 01 | |
| 19122 | K6-DA-101 | D | |

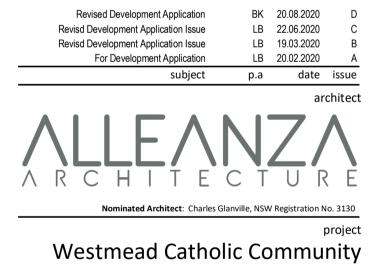
sheet_no.

issu

project_no.



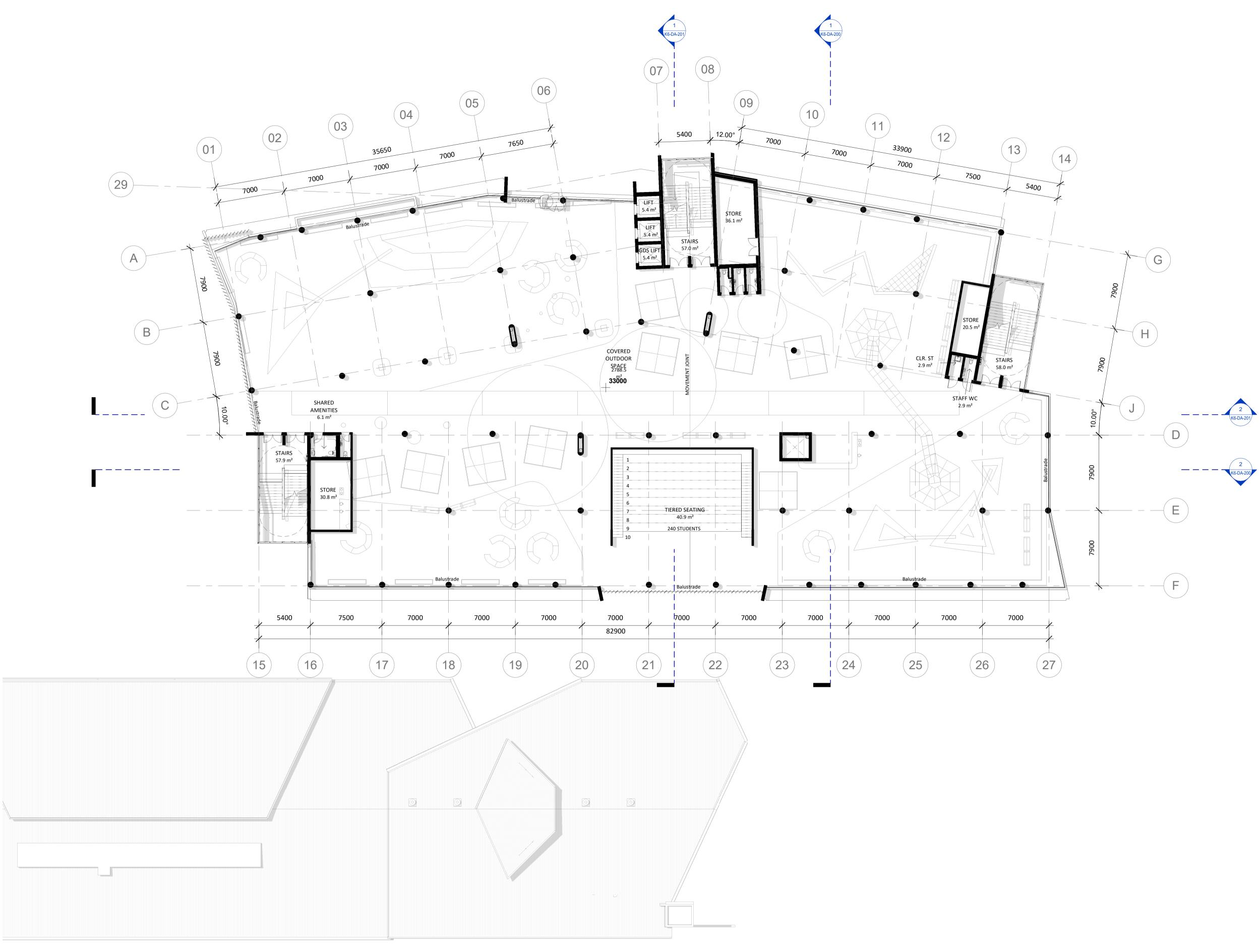


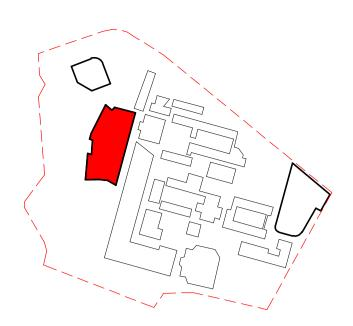


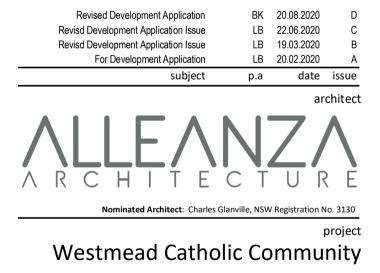
address Darcy Road, Westmead

| DEVELOPMENT APPLICATION | | |
|--------------------------------|---------------------|---------|
| | drawn: | BK/LB |
| | checked: | LB |
| | verified: | CG |
| | sheet size: | A1 |
| north | scale: | 1 : 200 |
| 0 4 | 10 | 16m |
| FL | OOR PLAN - LE | VEL 02 |
| 19122 project_no. | K6-DA-102 sheet_no. | D |








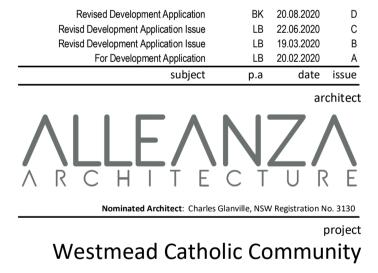


address Darcy Road, Westmead

| DEVELOPMENT APPLICATION | | |
|--------------------------------|---------------------|---------|
| | drawn: | BK/LB |
| | checked: | LB |
| | verified: | CG |
| | sheet size: | A1 |
| north | scale: | 1 : 200 |
| | 10 | 16m |
| FL | .oor plan - le | VEL 03 |
| 19122 project_no. | K6-DA-103 sheet_no. | D |

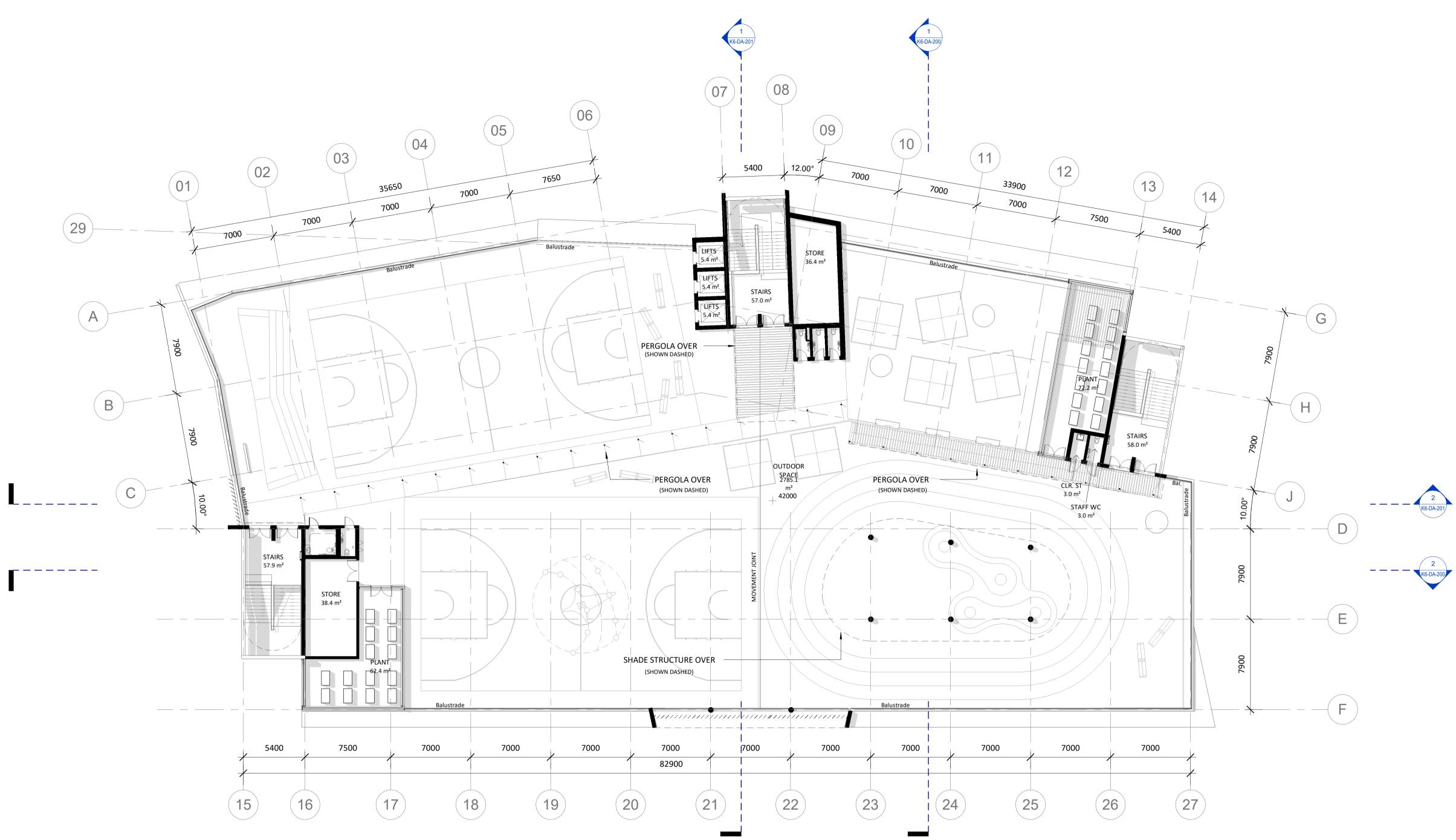







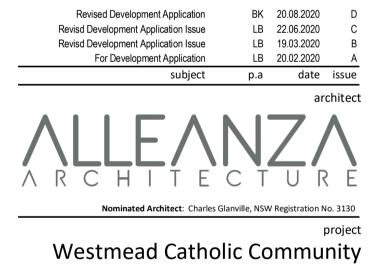
address Darcy Road, Westmead

| DEVELOPMENT APPLICATION | | | |
|--------------------------------|---------------------|---------|--|
| | drawn: | BK/LB | |
| | checked: | LB | |
| | verified: | CG | |
| | sheet size: | A1 | |
| north | scale: | 1 : 200 | |
| 0 4 | 10 | 16m | |
| FI | LOOR PLAN - LEV | /EL 04 | |
| 19122 project_no. | K6-DA-104 sheet_no. | D | |



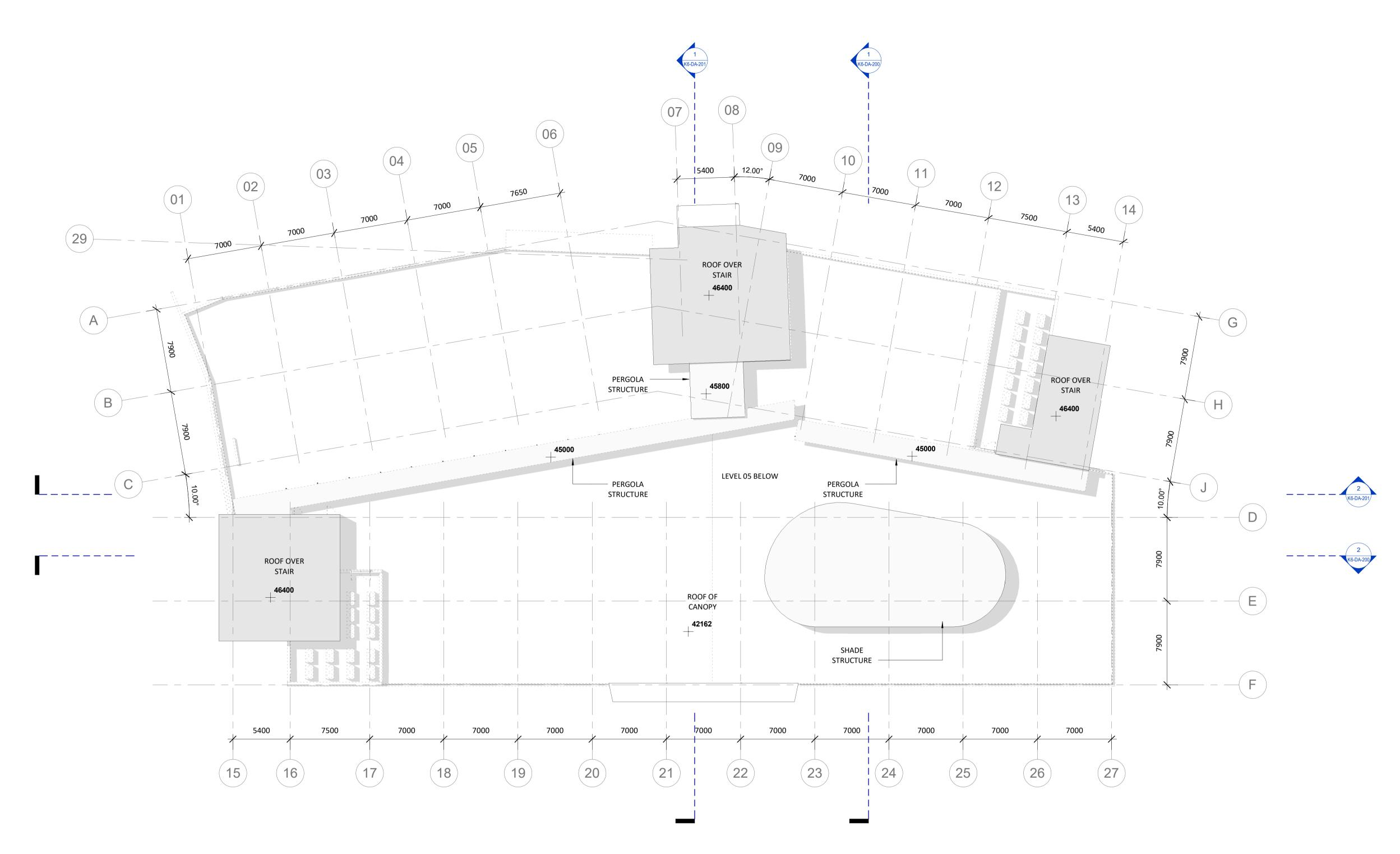


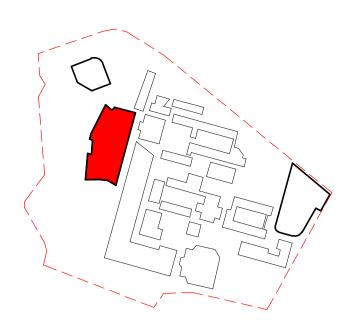





address Darcy Road, Westmead

| DEVELOPMENT APPLICATION | | | |
|--------------------------------|-----------------|---------|--|
| | drawn: | BK/LB | |
| | checked: | LB | |
| | verified: | CG | |
| | sheet size: | A1 | |
| north | scale: | 1 : 200 | |
| 0 4 | 10 | 16m | |
| FL | .OOR PLAN - LE\ | /EL 05 | |
| 19122 project_no. | K6-DA-105 | D | |







address Darcy Road, Westmead

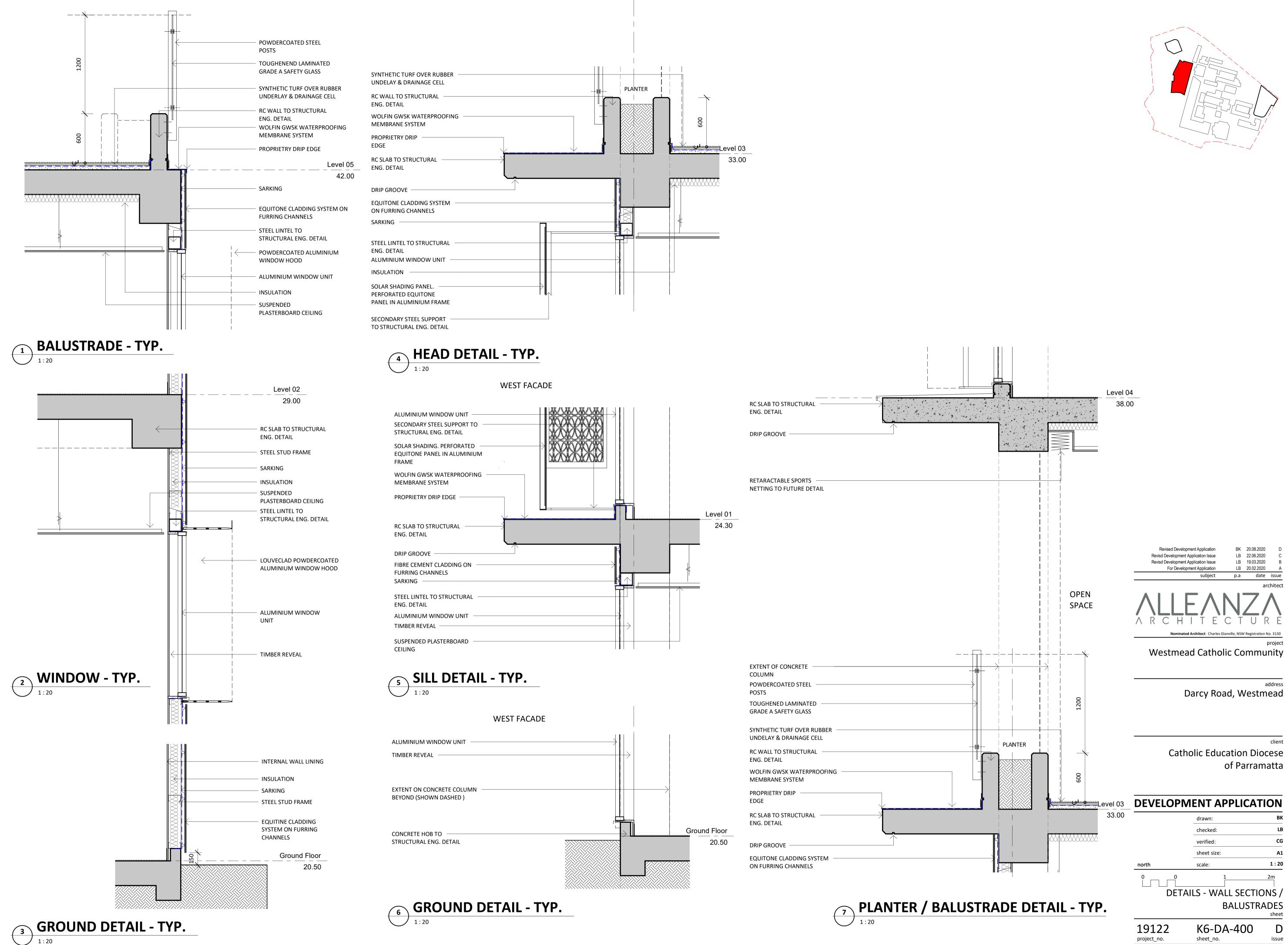
client **Catholic Education Diocese** of Parramatta

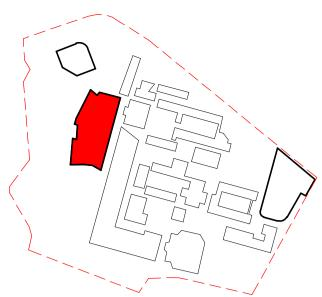
| DEVELOPMENT APPLICATION | | | |
|--------------------------------|-------------|------|---------------|
| | drawn: | | BK/LB |
| | checked: | | LB |
| | verified: | | CG |
| | sheet size: | | A1 |
| north | scale: | | 1 : 200 |
| 0 4 | 10 | | 16m |
| | | ROOF | PLAN sheet |
| 19122 | K6-DA | -106 | С |

sheet_no.

issue

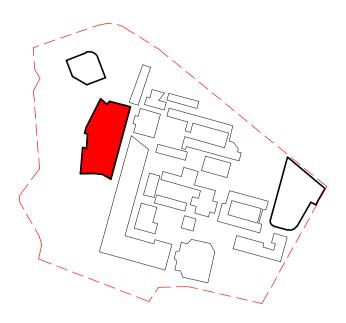
project_no.












OPEN SPACE CALCULATIONS

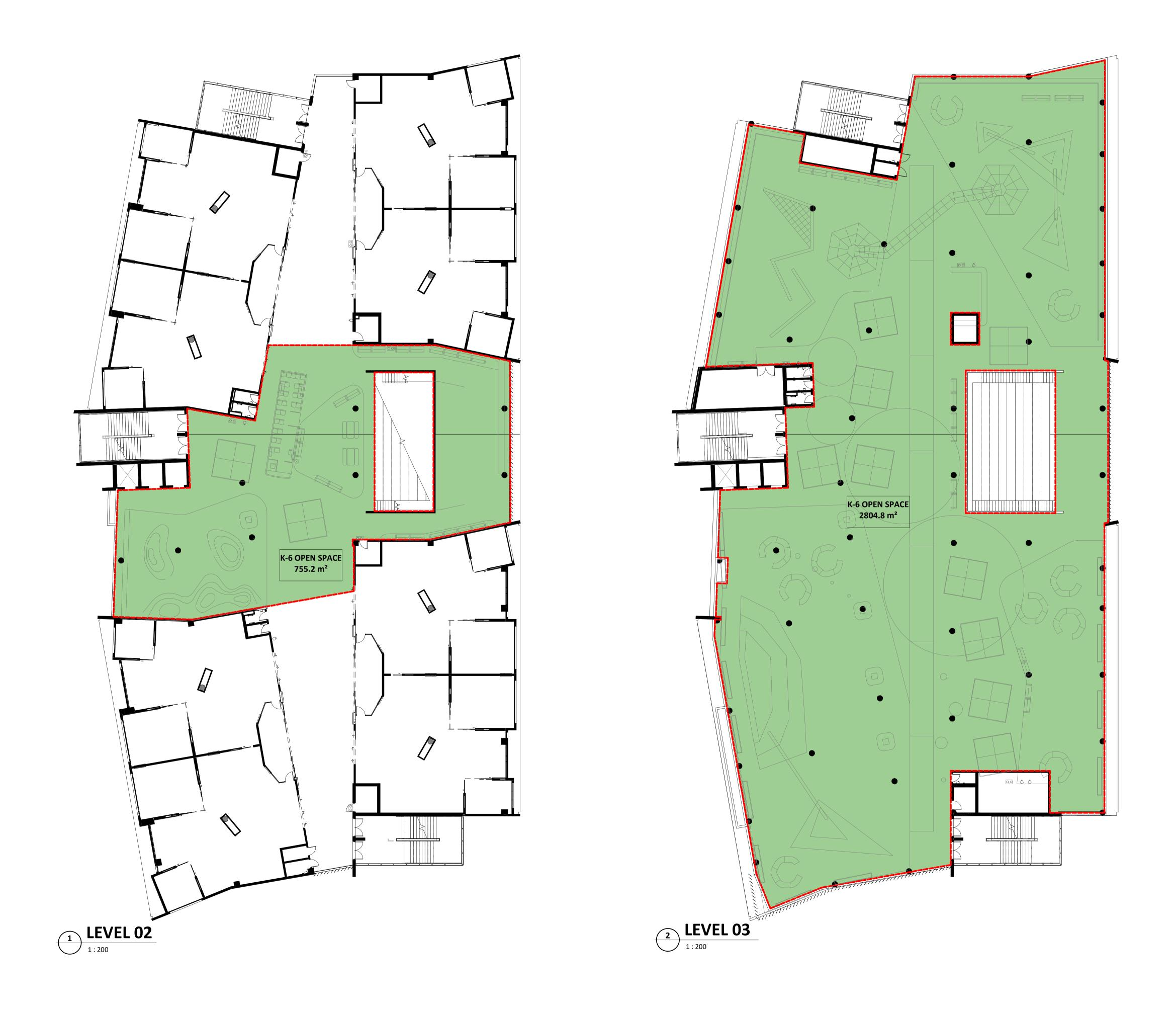
| Ground Floor | 6070.8 m ² |
|--------------|-----------------------|
| Level 01 | 742.6 m ² |
| Level 02 | 755.2 m² |
| Level 03 | 2804.8 m ² |
| Level 04 | 786.7 m² |
| Level 05 | 2777.3 m ² |
| Not Placed | Not |
| | Placed |
| | 13937.4 |
| | m² |

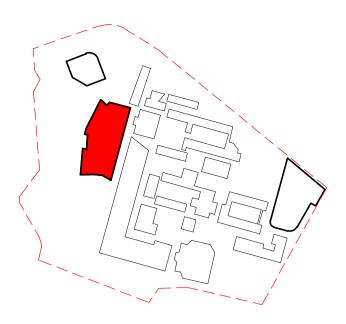
Open Space Ratio 8.23 m²/student



address Darcy Road, Westmead

| DEVELOPMENT APPLICATION | | |
|--------------------------------|-------------|--------------------------|
| | drawn: | BK/LB |
| (Λ) | checked: | LB |
| -(/)- | verified: | CG |
| | sheet size: | A1 |
| north | scale: | As indicated |
| | | |
| OPEN SPA | CE - GROUND | ^{16m} FLOOR, |
| | | FLOOR, |






OPEN SPACE CALCULATIONS

| Ground Floor | 6070.8 m ² |
|--------------|-----------------------|
| Level 01 | 742.6 m ² |
| Level 02 | 755.2 m² |
| Level 03 | 2804.8 m ² |
| Level 04 | 786.7 m ² |
| Level 05 | 2777.3 m ² |
| Not Placed | Not |
| | Placed |
| | 13937.4 |
| | m² |

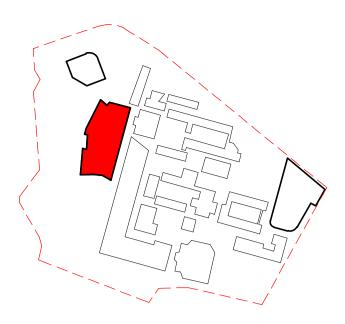
Open Space Ratio - Including Oval 17.85 m²/student - Excluding Oval 8.23 m²/student



address Darcy Road, Westmead

| DEVELOPMENT APPLICATION | | | |
|--------------------------------|---------------------|---------|--|
| | drawn: | BK/LB | |
| (Λ) | checked: | LB | |
| | verified: | CG | |
| | sheet size: | A1 | |
| north | scale: | 1 : 200 | |
| | 10 | 16m | |
| OPEN SPACE - | LEVEL 02 & LE | VEL 03 | |
| 19122 project_no. | K6-DA-901 sheet_no. | B | |






OPEN SPACE CALCULATIONS

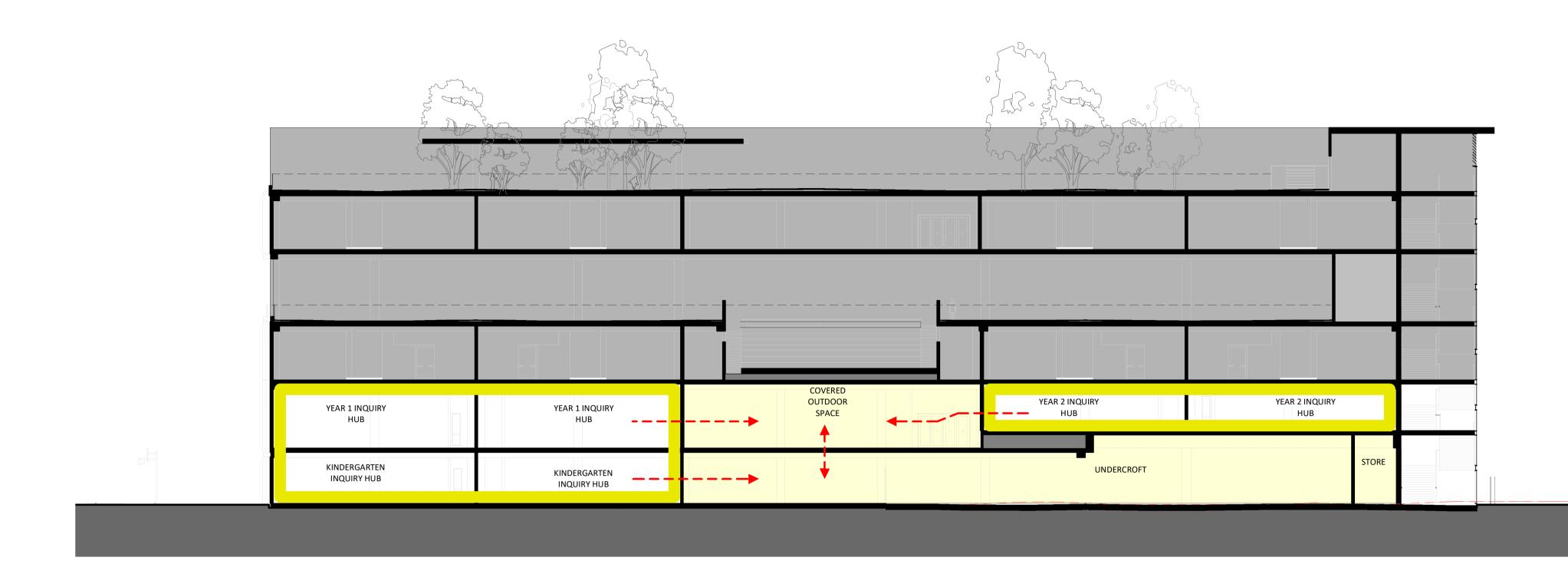
| Ground Floor | 6070.8 m ² |
|--------------|-----------------------|
| Level 01 | 742.6 m ² |
| Level 02 | 755.2 m² |
| Level 03 | 2804.8 m ² |
| Level 04 | 786.7 m² |
| Level 05 | 2777.3 m ² |
| Not Placed | Not |
| | Placed |
| | 13937.4 |
| | m² |

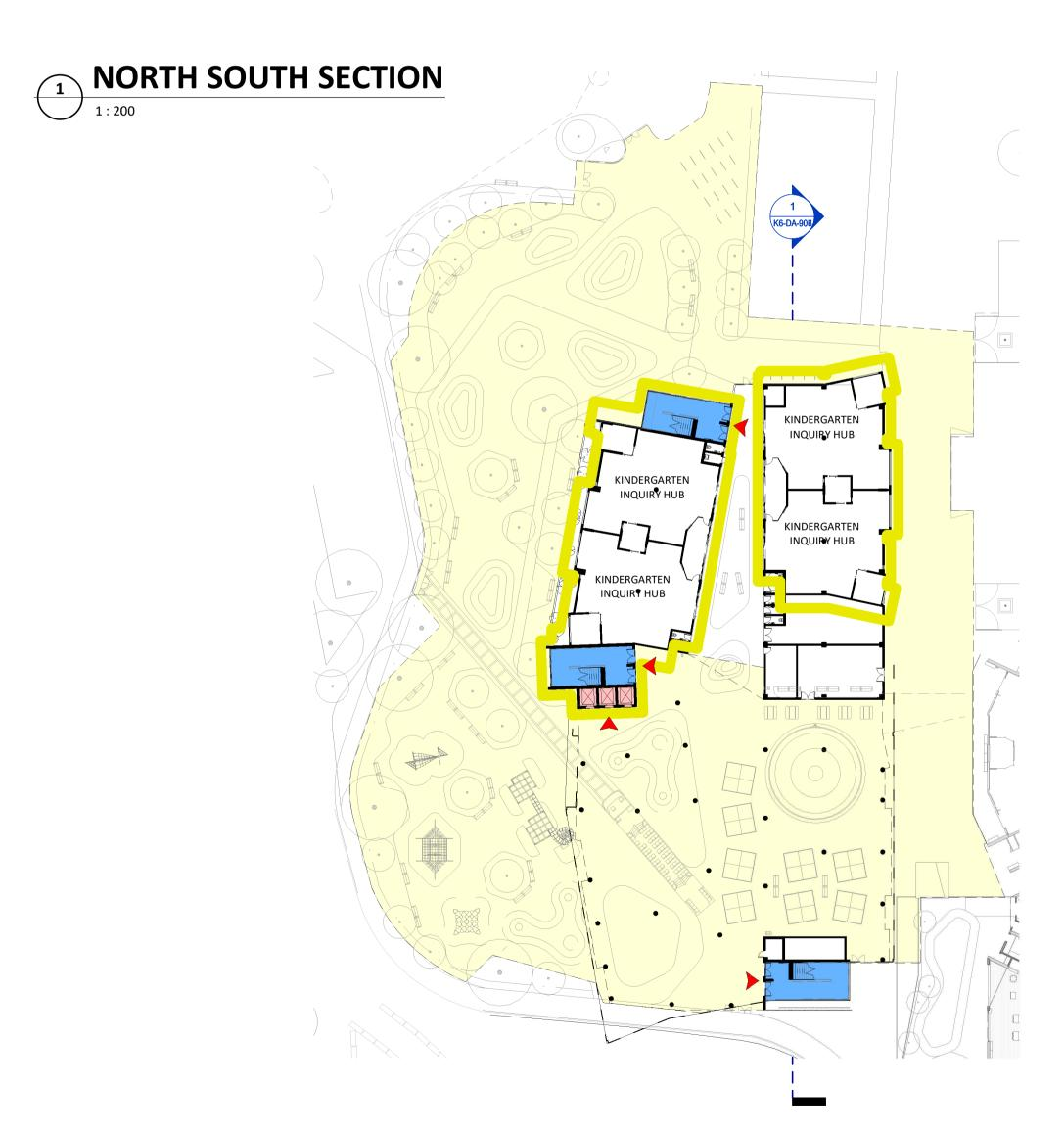
Open Space Ratio - Including Oval 17.85 m²/student - Excluding Oval 8.23 m²/student



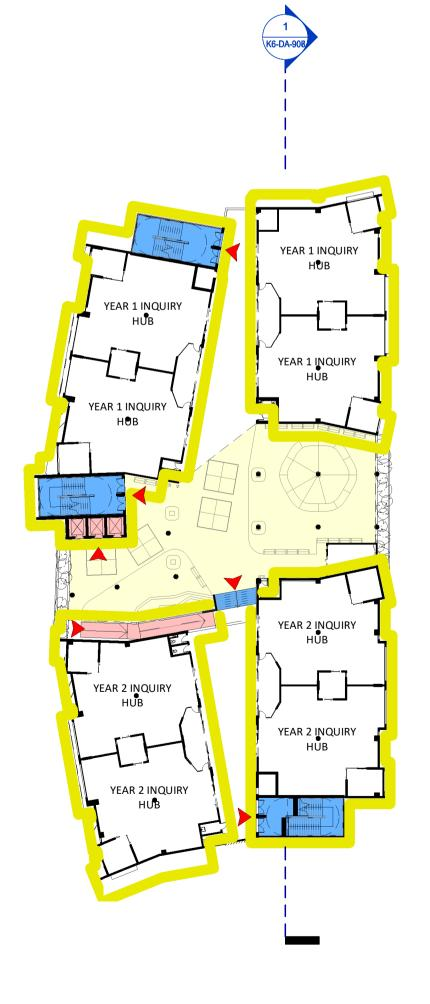
address Darcy Road, Westmead

| DEVELOPMENT APPLICATION | | |
|--------------------------------|---------------------|---------|
| | drawn: | BK/LB |
| (Λ) | checked: | LB |
| | verified: | CG |
| | sheet size: | A1 |
| north | scale: | 1 : 200 |
| | 10 | 16m |
| OPEN SPACE - | LEVEL 04 & LE | VEL 05 |
| 19122 project_no. | K6-DA-902 sheet_no. | B |

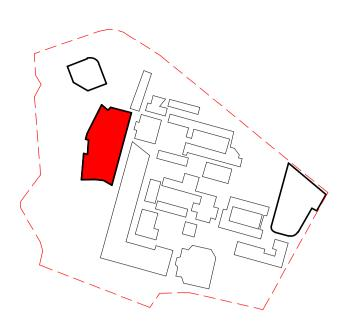




GROUND FLOOR - KINDERGARTEN



LEVEL 1 - YEARS 1&2



| 38.00 | |
|---------|--|
| evel 03 | |
| 33.00 | LEGEND |
| | LEGEND |
| evel 02 | - |
| 29.00 | K/Y1/Y2 LEARNING SPACES |
| anine) | K/Y1/Y2 ALLOCATED OPEN SPACE |
| 25.50 | N/ 11/ 12 ALLOCATED OF EN SFACE |
| evel 01 | - |
| 24.30 | |
| d Floor | YEARS 5 & 6 LEARNING SPACES |
| 20.50 | |
| | Y5/Y6 ALLOCATED OPEN SPACE |
| | YEARS 3 & 4 LEARNING SPACES |
| | |
| | Y3/Y4 ALLOCATED OPEN SPACE |
| | STAIR/ LIFT ENTRY POINT |
| | VERTICAL CIRCULATION |
| | ACCESSIBLE CIRCULATION |
| | Revised Development Application IssueBK20.08.2020DRevised Development Application IssueBK18.08.2020CRevised Development Application IssueBK17.08.2020BRevised Development Application IssueBK10.08.2020Asubjectp.adateissuearchitect |
| | ALLEANZA R C H I T E C T U R E Mominated Architect: Charles Glanville, NSW Registration No. 3130 project Westmead Catholic Community |
| | address Darcy Road, Westmead |

^{client} Catholic Education Diocese of Parramatta

| PF | RELIM | NARY |
|----------------|-------------|--------------|
| | drawn: | Author |
| (\mathbf{N}) | checked: | Checker |
| | verified: | Approver |
| | sheet size: | A1 |
| north | scale: | As indicated |

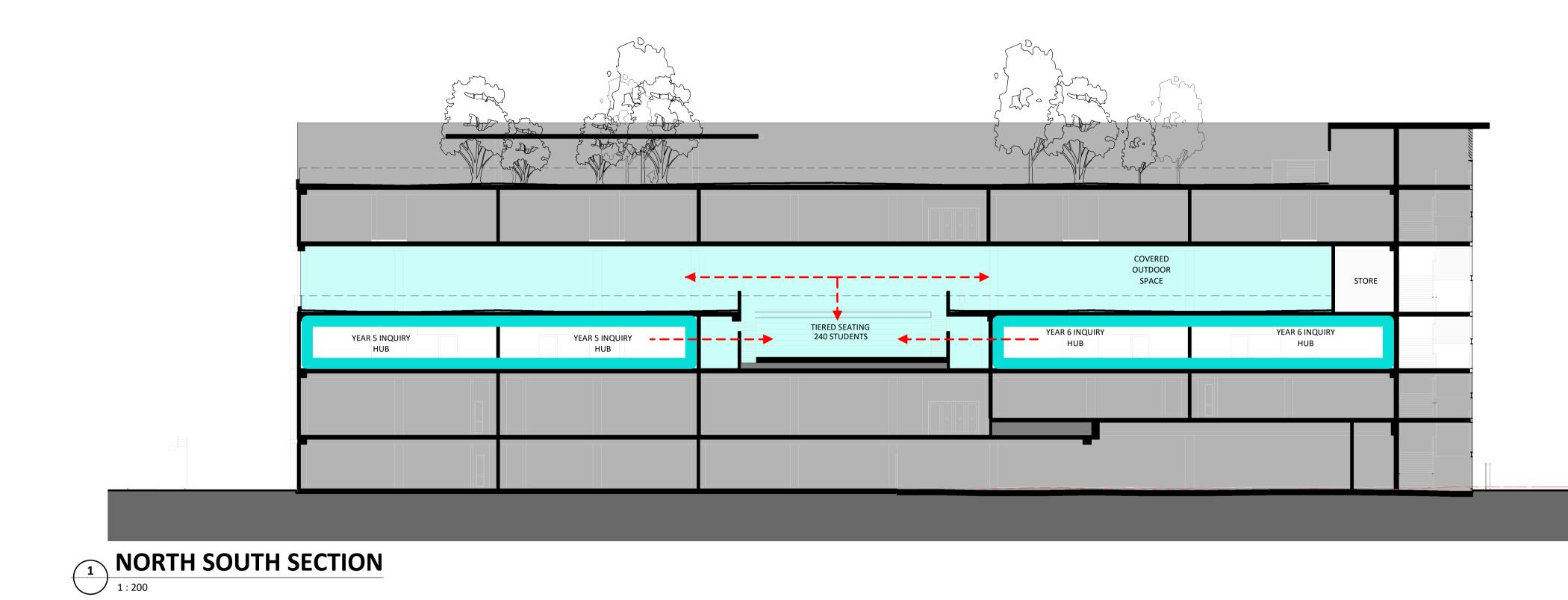
K/Y1/Y2 - Allocation of Open Space

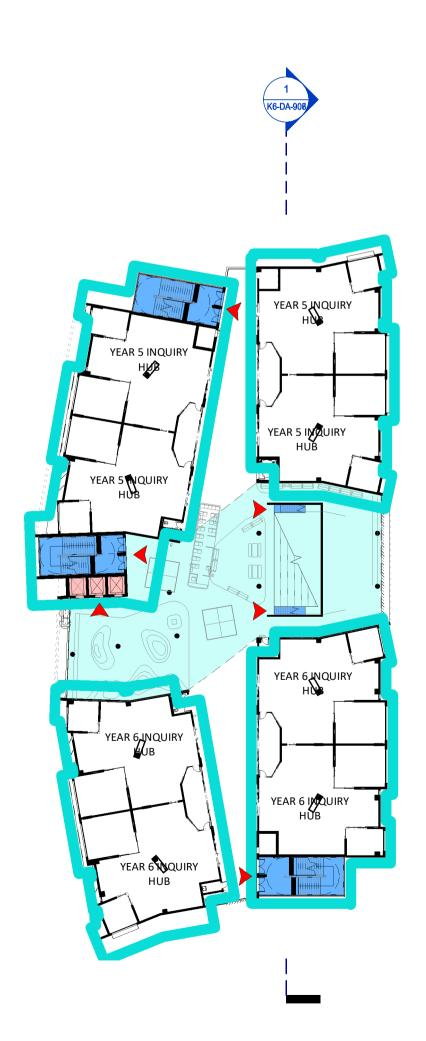
K6-DA-906 sheet_no.

D issue

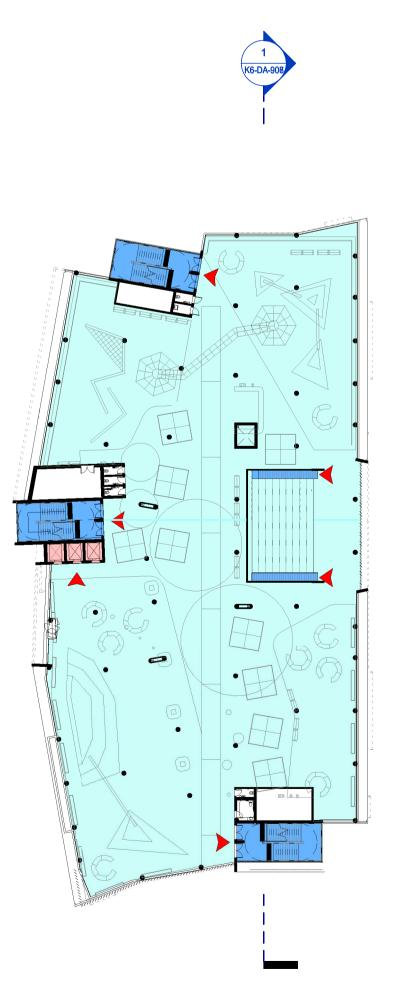
19122 project_no.

| | Level 05 |
|-------------|---------------------|
| | 42.00 |
| | |
| | Level 04 |
| | 38.00 |
| | |
| | Level 03 |
| | 33.00 |
| | |
| | Level 02 |
| | 29.00 |
| Level 01 (I | Mezzanine) |
| | 25.50 |
| | Level 01 |
| Gi | 24.30 ound Floor |
| | 20.50 |
| | |
| | |
| | |
| | |

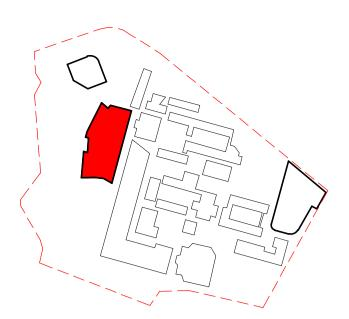




LEVEL 2 - YEARS 5&6



LEVEL 3 - YEARS 5&6



| Level 05 | |
|----------------------|--|
| | |
| 42.00 | |
| | |
| | |
| Level 04 | |
| 38.00 | |
| | |
| | |
| | |
| Level 03 | |
| 33.00 | LEGEND |
| | |
| | |
| Level 02 | |
| | |
| 20.00 | K/Y1/Y2 LEARNING SPACES |
| Level 01 (Mezzanine) | |
| | K/Y1/Y2 ALLOCATED OPEN SPACE |
| 25.50 | N/ 11/ 12 ALLOCATED OF LN SFACE |
| Level 01 | |
| | |
| 24.30 | |
| Ground Floor | YEARS 5 & 6 LEARNING SPACES |
| 20.50 | |
| | Y5/Y6 ALLOCATED OPEN SPACE |
| | 13/10 ALLOCATED OPEN SPACE |
| | |
| | |
| | |
| | |
| | YEARS 3 & 4 LEARNING SPACES |
| | |
| | Y3/Y4 ALLOCATED OPEN SPACE |
| | |
| | |
| | |
| | STAIR/ LIFT ENTRY POINT |
| | |
| | |
| | |
| | VERTICAL CIRCULATION |
| | VERTICAL CIRCULATION |
| | |
| | |
| | |
| | ACCESSIBLE CIRCULATION |
| | |
| | |
| | |
| | |
| | |
| | Revised Development Application IssueBK20.08.2020BRevised Development Application IssueBK18.08.2020A |
| | subject p.a date issue |
| | |
| | architect |
| | |
| | |
| | |
| | \land R C H I T E C T U R E |
| | |
| | Nominated Architect: Charles Glanville, NSW Registration No. 3130 |
| | project |
| | Westmead Catholic Community |
| | 7 |
| | |
| | |
| | address |
| | Darcy Road, Westmead |
| | |
| | |
| | |

client Catholic Education Diocese of Parramatta

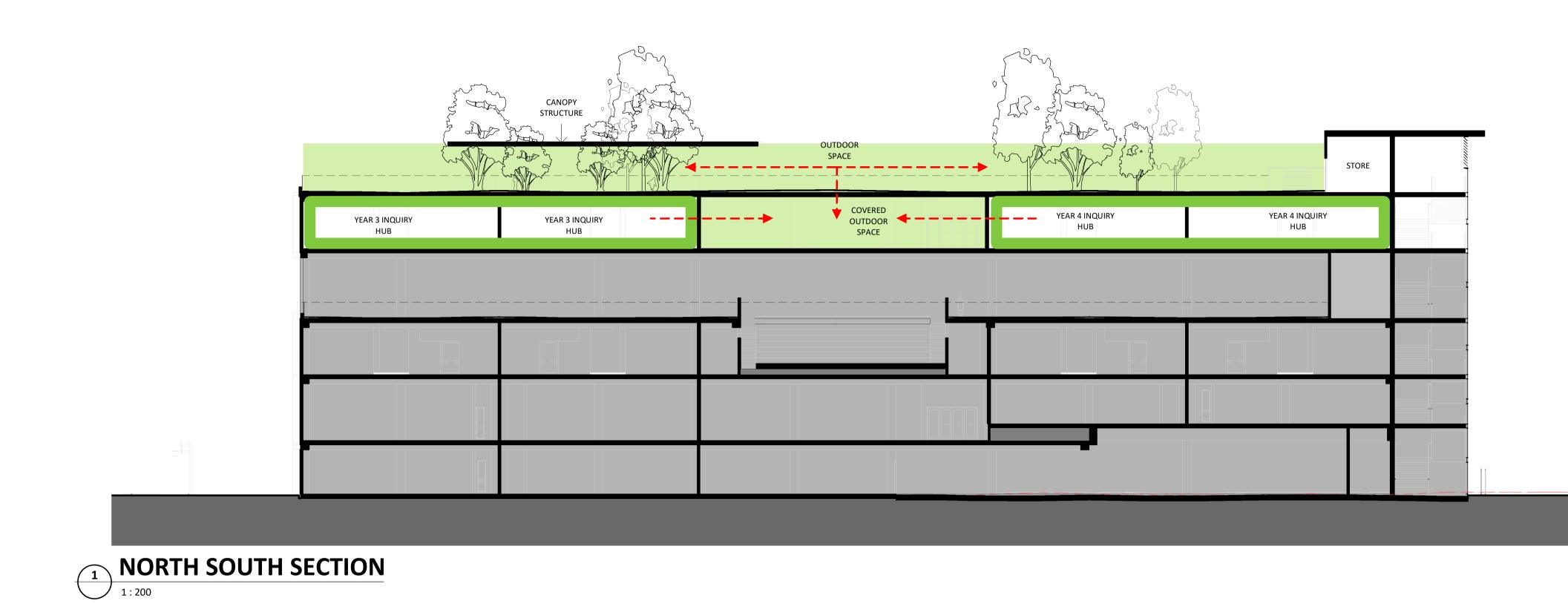
| INARY | RELIM | PF |
|--------------|-------------|----------------|
| Author | drawn: | |
| Checker | checked: | (\mathbf{N}) |
| Approver | verified: | |
| A1 | sheet size: | |
| As indicated | scale: | orth |

Y5/Y6 - Allocation of Open Space

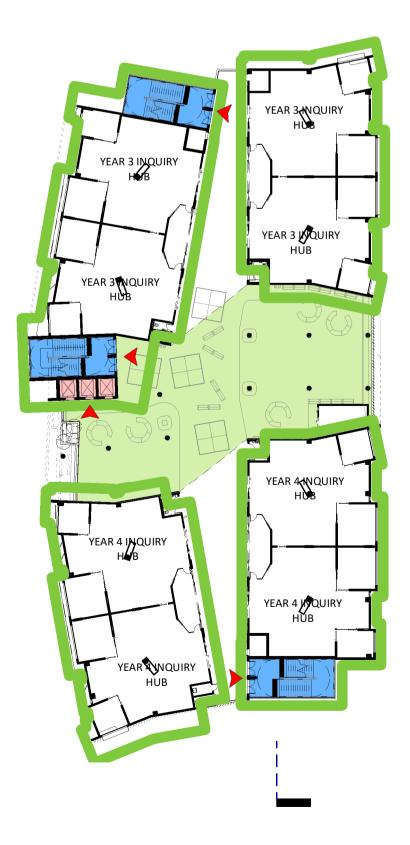
K6-DA-907

B issue

19122 project_no.

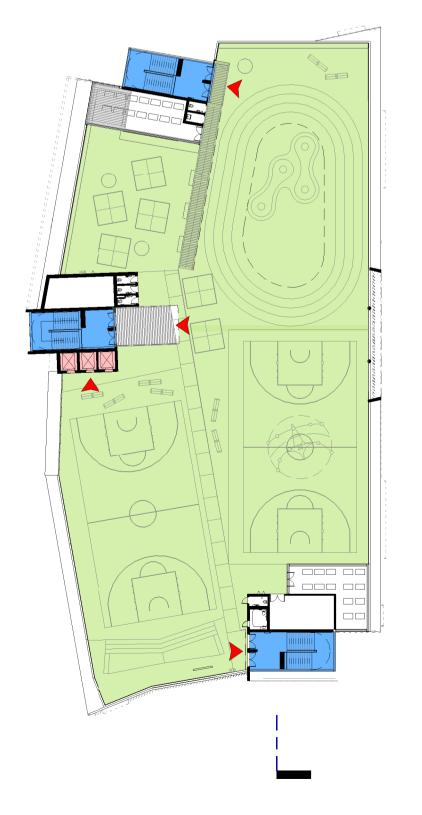




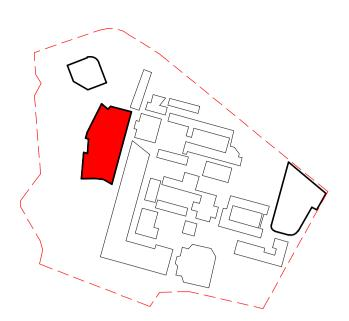


LEVEL 4 - YEARS 3&4





LEVEL 5 - YEARS 3&4



Level 05

42.00

| Level 04 | |
|---|---|
| | |
| <u>Level 03</u> 33.00 | LEGEND |
| Level 02 | |
| Level 01 (Mezzanine) 25.50 Level 01 | K/Y1/Y2 LEARNING SPACES |
| 24.30 Ground Floor 20.50 | YEARS 5 & 6 LEARNING SPACES |
| | Y5/Y6 ALLOCATED OPEN SPACE |
| | YEARS 3 & 4 LEARNING SPACES Y3/Y4 ALLOCATED OPEN SPACE |
| | STAIR/ LIFT ENTRY POINT |
| | VERTICAL CIRCULATION |
| | ACCESSIBLE CIRCULATION |
| | Revised Development Application IssueBK20.08.2020BRevised Development Application IssueBK18.08.2020Asubjectp.adateissuearchitectColspan="3">Colspan="3"Colspan="3">Colspan="3">Colspan="3"Colspan="3">Colspan="3"Colspan="3">Colspan="3"Colspan="3">Colspan="3"Colspa |
| | |

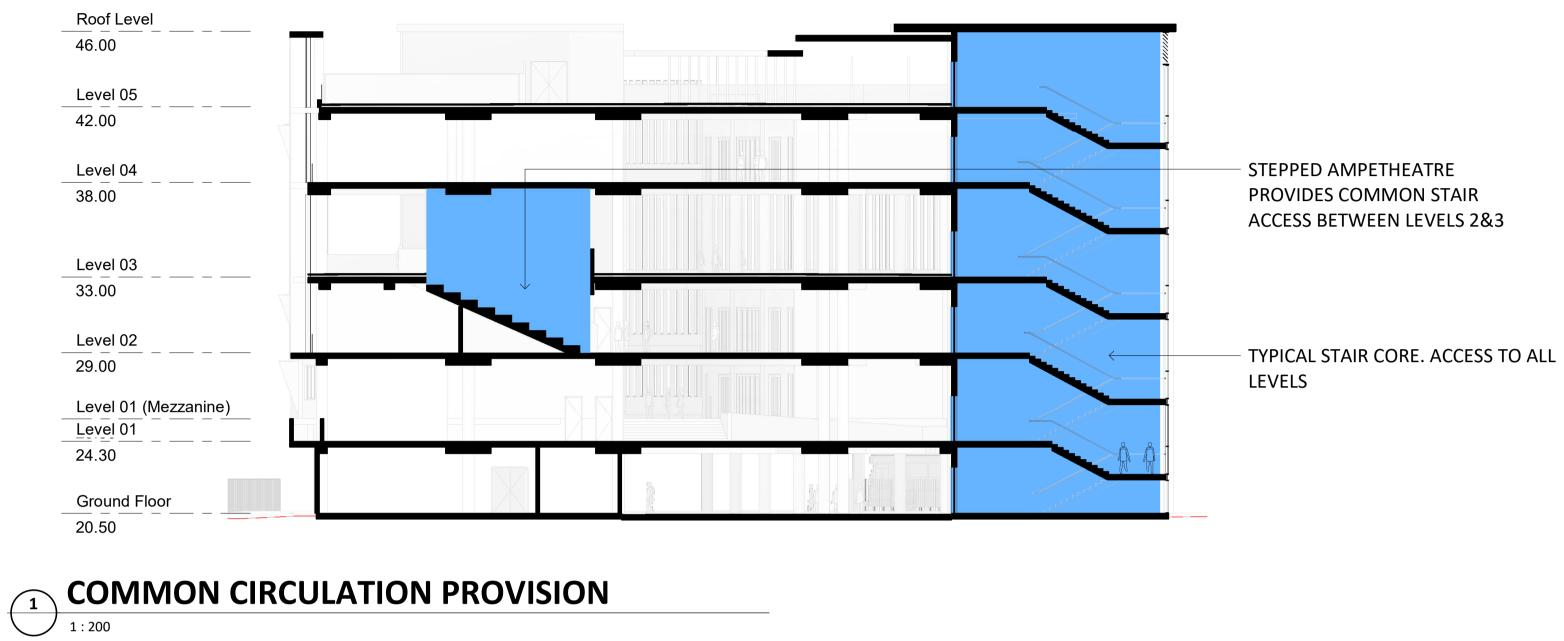
address Darcy Road, Westmead

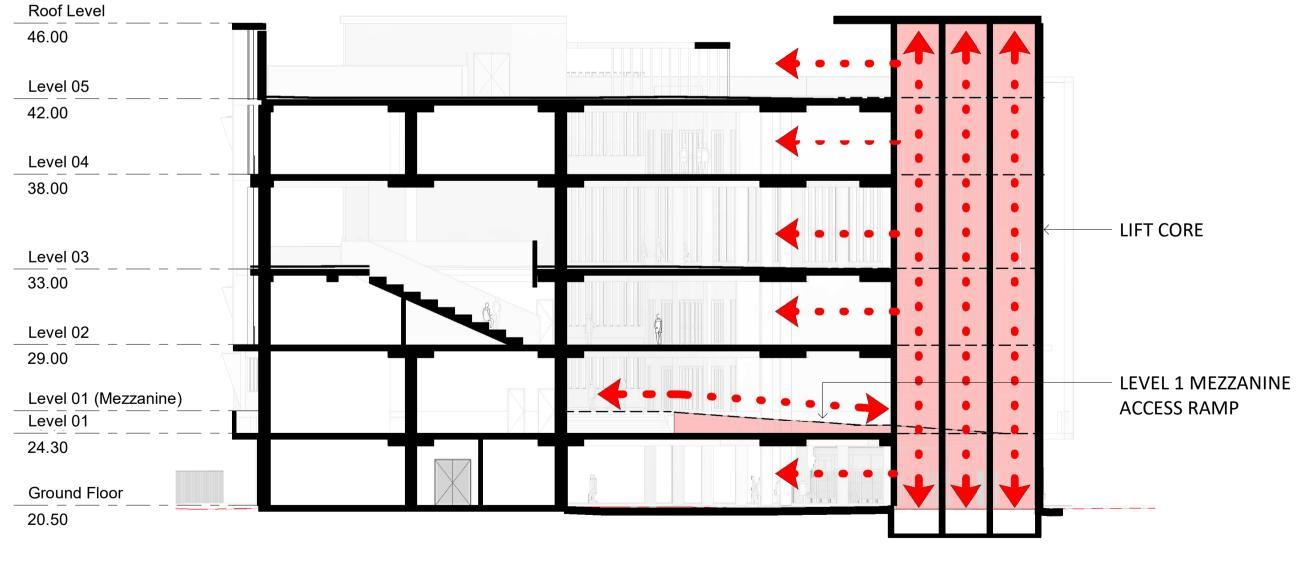
^{client} Catholic Education Diocese of Parramatta

| PF | RELIMI | NARY |
|-------|-------------|--------------|
| | drawn: | Author |
| | checked: | Checker |
| | verified: | Approver |
| | sheet size: | A1 |
| north | scale: | As indicated |

Y3/Y4 - Allocation of Open Space

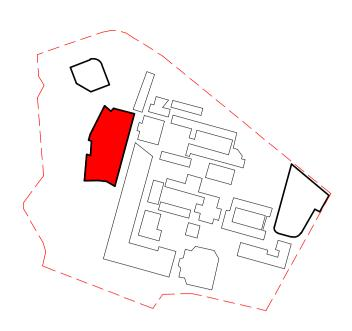




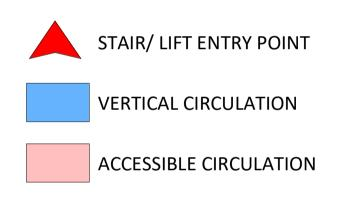





2 ACCESSIBLE VERTICAL CIRCULATION PROVISION



LEGEND

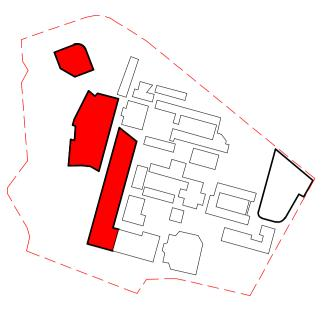





address Darcy Road, Westmead

| F | PRELIMI | NARY |
|----------------------|-----------------|----------------------|
| | drawn: | Author |
| | checked: | Checker |
| | verified: | Approver |
| | sheet size: | A1 |
| north | scale: | As indicated |
| 0 4 | 10 | 16m |
| | K6 - Vertical (| Circulation sheet |
| 19122 project_no. | K6-DA-9 | 09 C |





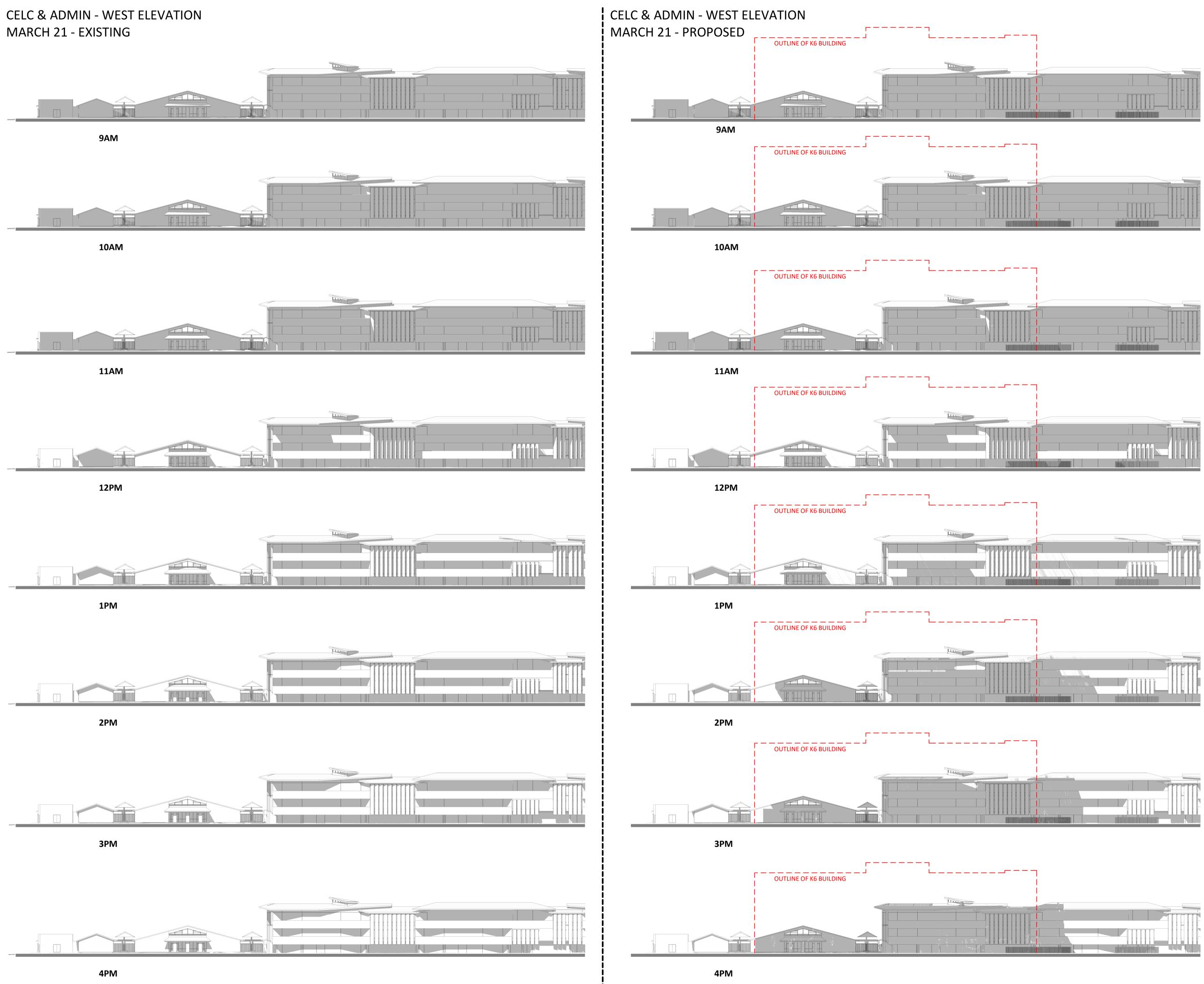
MASTERPLAN

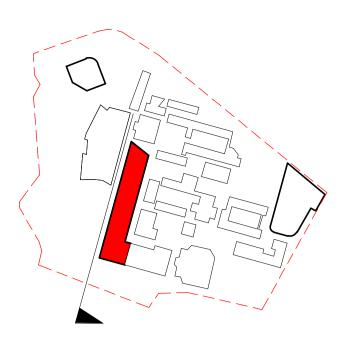


address Darcy Road, Westmead

^{client} Catholic Eduction Office Diocese of Parramatta

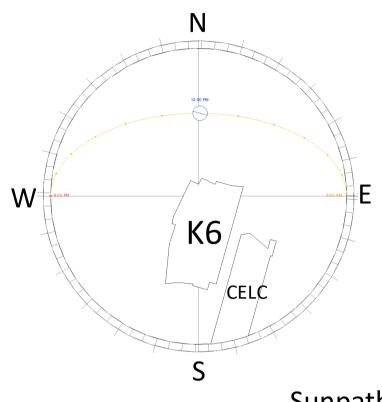
| DEVELOPM | ENT APPL | ICA ⁻ | ΓΙΟΝ |
|----------------------|----------------------|------------------|---------------|
| | drawn: | | DO |
| | checked: | | LB |
| | verified: | | CG |
| | sheet size: | | A1 |
| north | scale: | | 1 : 500 |
| | 25 | | 40m |
| | | SITE | PLAN sheet |
| 19122 project_no. | MP-DA-2 sheet_no. | 100 | D |






CELC & ADMIN BUILDING WEST ELEVATION SHADOW STUDIES

Key Plan



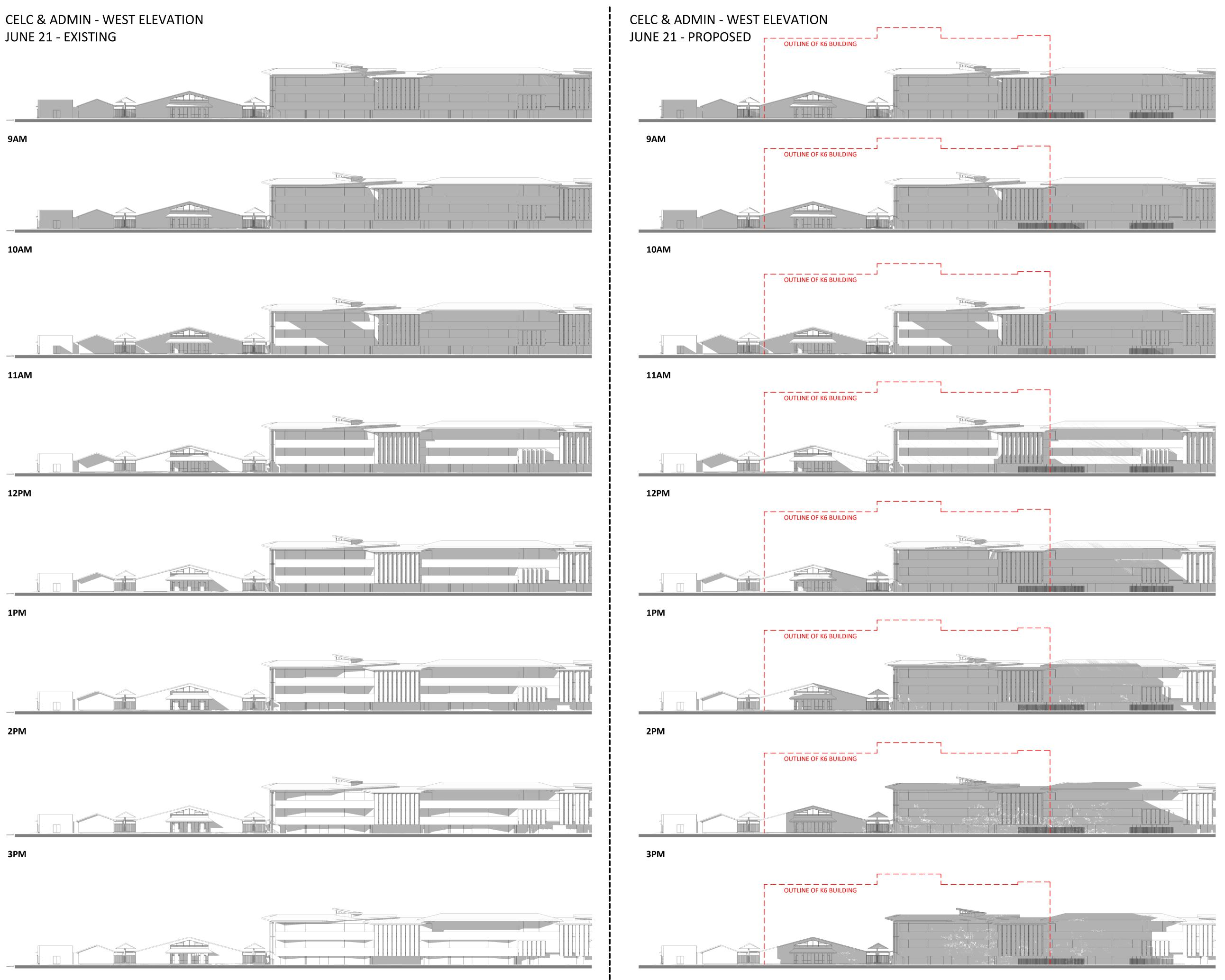




address Darcy Road, Westmead

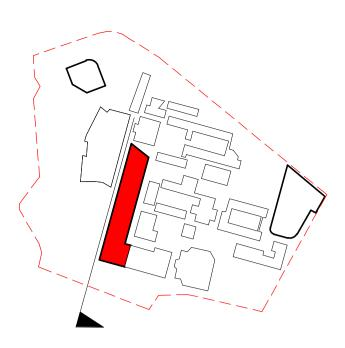
| DEVELOPMENT APPLICATION | | |
|--------------------------|-----------------------|------------------|
| | drawn: | ВК |
| - | checked: | LB |
| - | verified: | CG |
| - | sheet size: | A1 |
| north | scale: | As ind1:500 |
| | 25 | 40m |
| CELC & ADMIN | SHADOW STU | JDIES 1 sheet |
| 19122 project_no. | MP-DA-90 sheet_no. | 3 B |

JUNE 21 - EXISTING



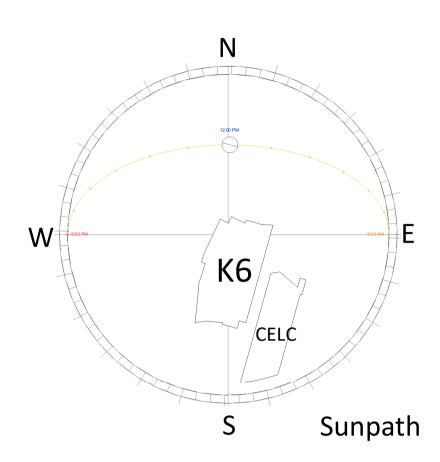
4PM

4PM



CELC & ADMIN BUILDING WEST ELEVATION SHADOW STUDIES

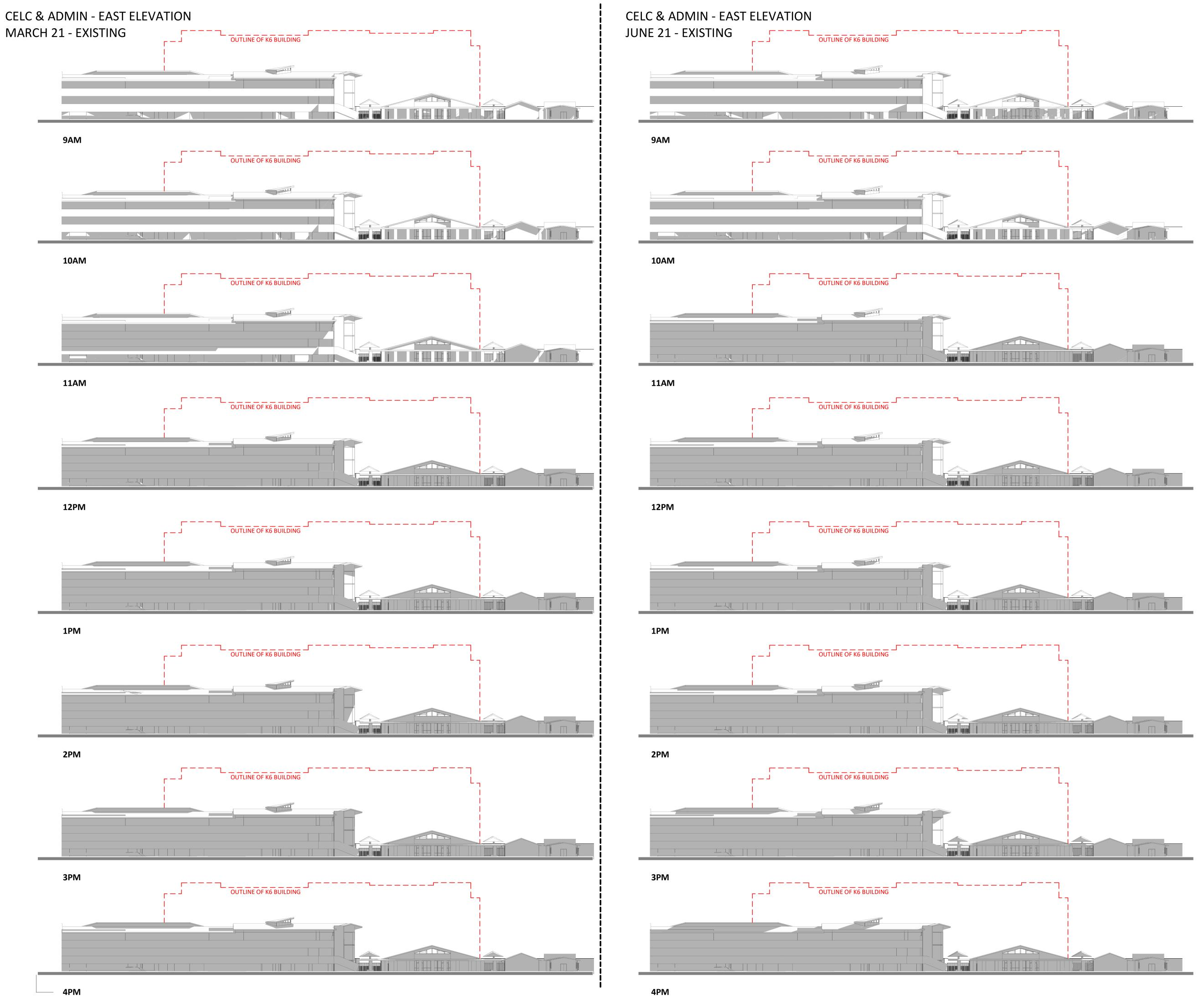
Key Plan

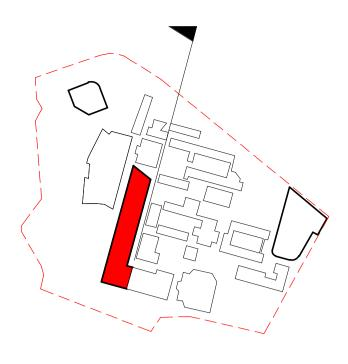




address Darcy Road, Westmead

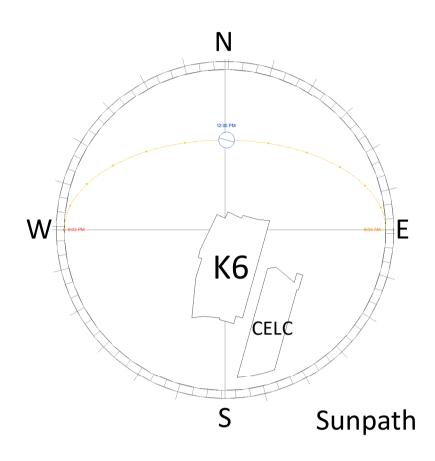
| DEVELOPMENT APPLICATION | | | |
|--------------------------------|-----------------------|-------------|--|
| | drawn: | ВК | |
| | checked: | LB | |
| | verified: | CG | |
| | sheet size: | A1 | |
| north | scale: | As ind1:500 | |
| | 25 | 40m | |
| CELC & ADMIN | I SHADOW ST | UDIES 2 | |
| 19122 project_no. | MP-DA-90 sheet_no. | D4 B | |






CELC & ADMIN BUILDING EAST ELEVATION SHADOW STUDIES

Key Plan



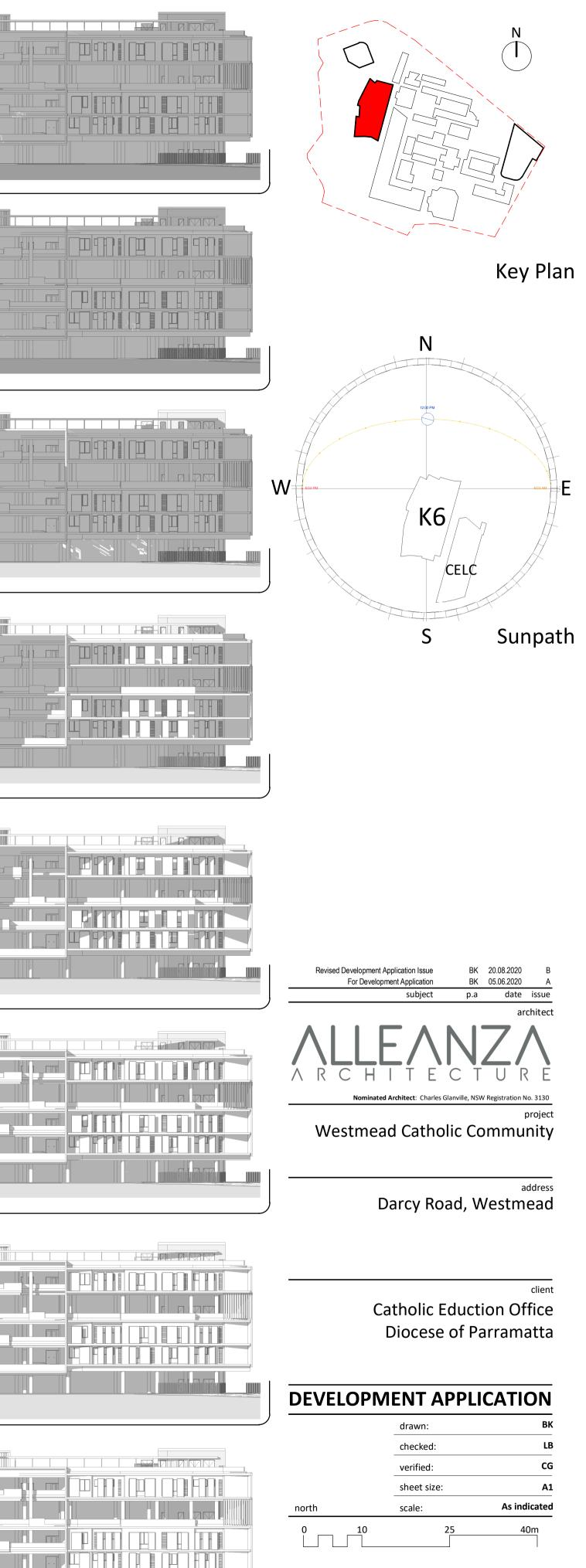


address Darcy Road, Westmead

| DEVELOPMENT APPLICATION | | | |
|--------------------------------|----------------------|-------------------|--|
| | drawn: | ВК | |
| | checked: | LB | |
| | verified: | CG | |
| | sheet size: | A1 | |
| north | scale: | As ind1:500 | |
| | 25 | 40m | |
| CELC & ADMI | N SHADOW S | TUDIES 3 sheet | |
| 19122 project_no. | MP-DA-9 sheet_no. | 05 B | |

| NORTH ELEVATION | EAST ELEVATION | SOUTH ELEVATION | WEST ELEVATION |
|---|----------------|-----------------|--|
| MAM | | | |
| 10AM | | | Key Plan |
| 11AM | | | |
| 12PM | | | S Sunpath |
| Image: Market state Image: Market state Image: Market state | | | |
| | | | <image/> <image/> <image/> <text></text> |
| 3PM | | | Image: State Image: State Image: State Image: State |
| | | | drawn: mr mr mr checked: us sheet size: A1 north scale: As indicated 0 0 25 40m K6 SHADOW STUDIES - MARCH 21 sheet sheet sheet_no. sisue |

| NORTH ELEVATION | EAST ELEVATION | SOUTH ELEVATION | WEST ELEVATION |
|---|----------------|-----------------|----------------|
| | | | |
| 10AM | | | |
| Image: Market state sta | | | |
| 12PM | | | |
| IPM | | | |
| | | | |
| 3PM | | | |
| 4PM | | | |



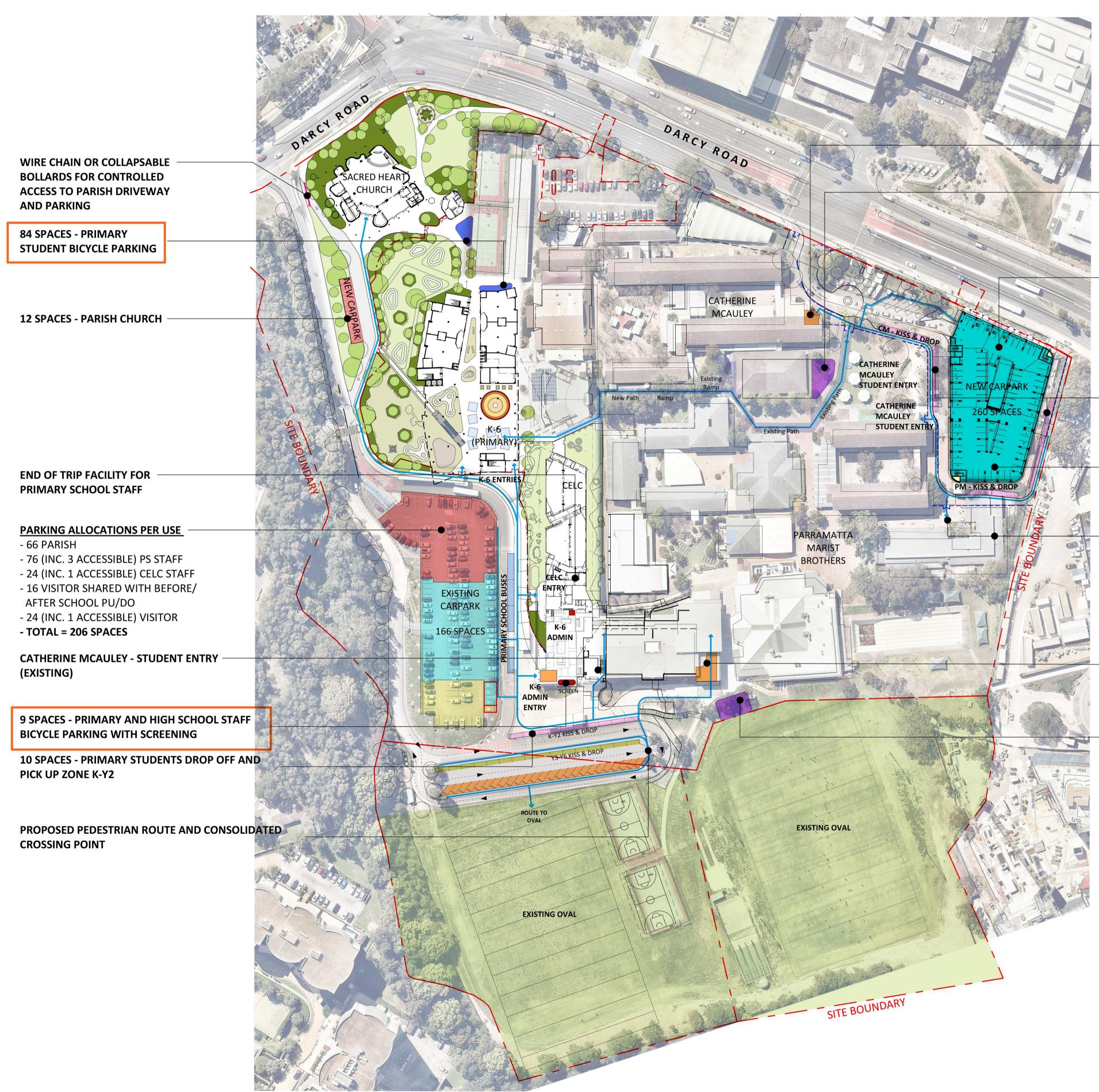
| K6 SHADOW STUDIES - JUNE 22 | 1 |
|-----------------------------|----|
| shee | et |

В

issue

MP-DA-907 sheet_no.

19122 project_no.



CATHERINE MCAULEY - ADMIN ENTRY (EXISTING)

60 SPACES - HIGH SCHOOL STUDENT & STAFF BICYCLE PARKING

PARKING ALLOCATION PER LEVEL

- BASEMENT 89 HS STAFF
- GROUND 74 VISITOR, 4 ACCESSIBLE (NON USE-SPECIFIC)
- LVL 1 55 HS STAFF, 19 PS STAFF, 19 \
- TOTAL = 260 SPACES

NEW 3 LEVEL CARPARK & SENIORS DRO (SUBJECT TO SEPERATE APPROVAL)

21 SPACES - SENIOR STUDENTS DROP AND PICK UP ZONE

PARKING ALLOCATION PER USE

- 144 HS STAFF
- 19 PS STAFF
- 93 HS VISITOR
- 4 ACCESSIBLE (NON USE-SPECIFIC)
- TOTAL = 260 SPACES

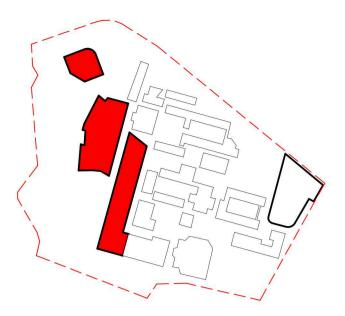
PARRAMATTA MARIST STUDENT ENTRY

PARRAMATTA MARIST **ADMIN ENTRY** (EXISTING)

56 SPACES - HIGH SCHOOL STUDENT BICYCLE PARKING

SUMMARY OF BICYCLE PARKING 60 + 56 + 84 + 9 = 209

SUMMARY OF PARKING ALLOCATION (DEMAND) PER USE - 144 HS STAFF - 19 + 76 = 95 PS STAFF - 24 CELC STAFF - 66 PARISH - 16 + 24 = 40 PS VISITOR - 93 HS VISITOR - TOTAL = 462 SPACES FINAL ON-SITE PARKING PROVISION 260 + 206 = 466 (VS PREVIOUS 472, REDUCTION DUE TO LOSS RESULTING FROM NEW PARALLEL PU/DO SPACES) DIFFERENCE BETWEEN SUPPLY (466) AND DEMAND (462) = 4 SPACES (i.e. NON USE-SPECIFIC ACCESSIBLE SPACES IN MULTI STOREY CAR PARK)



LEGEND

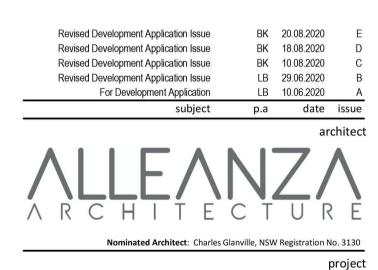
CAR PARKING

| | PARISH CHURCH PARKING |
|---------|--|
| | PRIMARY SCHOOL PARKING |
| | CELC STAFF PARKING |
| | K-Y2 KISS AND DROP ZONE |
| | K3-6 KISS AND DROP ZONE |
| VISITOR | RECONFIGURED FRONT TO KERB PARKING |
| | PRIMARY SCHOOL BUS PARKING |
| ROP OFF | HIGH SCHOOL STAFF AND VISITOR PARKING |
| POFF | |

BICYCLE PARKING

| PRIMARY SCHOOL STUDENT BICYCLE PARKING |
|--|
| PRIMARY/ HIGH SCHOOL STAFF BICYCLE PARKING |
| HIGH SCHOOL STUDENT BICYCLE PARKING |
| END OF TRIP FACILITY FOR PRIMARY SCHOOL STAFF PROPOSED ADDITION OF SHOWER & BENCH TO EXISTING ACCESSIBLE TOILET LOCATED IN THE ADMINISTRATION BUILDING |
| NEW THROUGH SITE LINK |

→ PEDESTRIAN PATHWAYS



Westmead Catholic Community

address Darcy Road, Westmead

Catholic Eduction Office Diocese of Parramatta

| DEVELOPMENT APPLICATION | | | |
|--------------------------------|-------------|--------|---------------|
| | drawn: | | DO |
| | checked: | | LB |
| | verified: | | CG |
| | sheet size: | | A1 |
| north | scale: | As | indicated |
| 0 15 | 38 | | 60m |
| PARKING ALLOCATIONS AND SITE | | | |
| | C | IRCULA | TION sheet |
| 19122 project_no. | MP-DA | 4-950 | E |

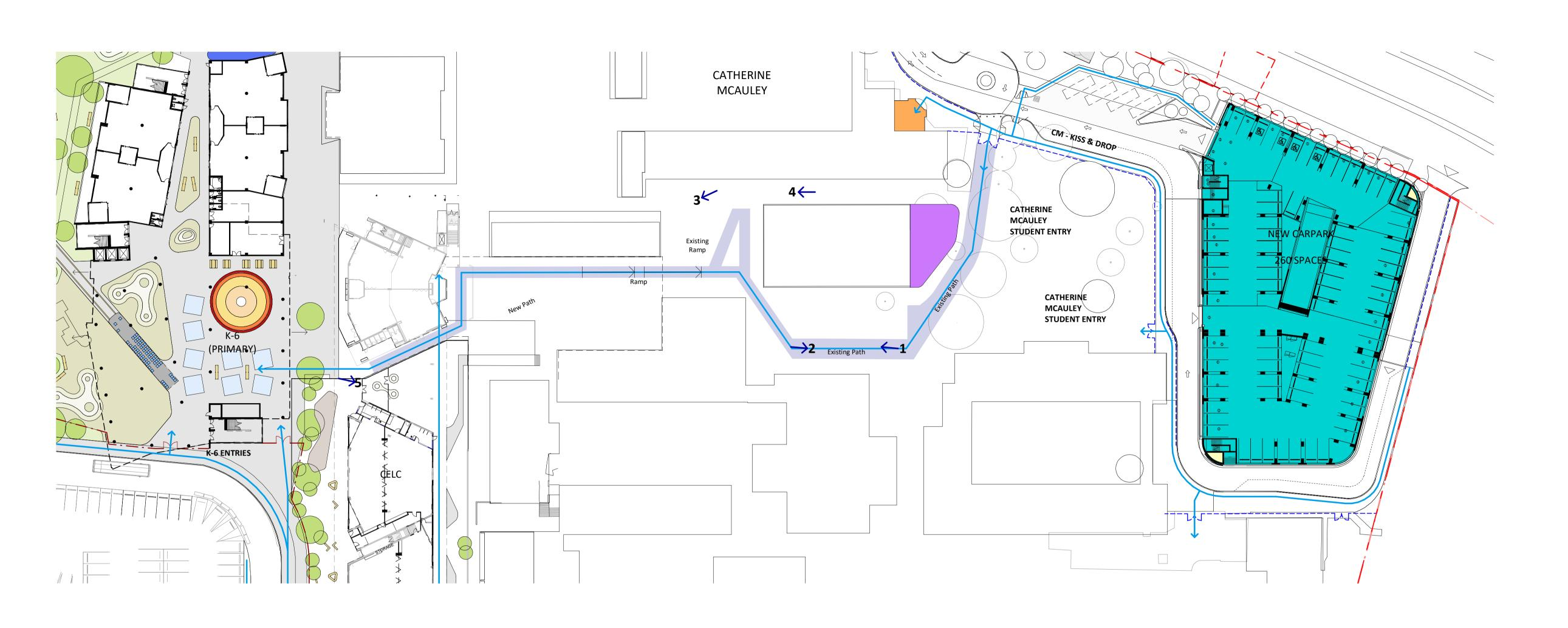




PHOTO 1




PHOTO 2



РНОТО 4



PHOTO 5




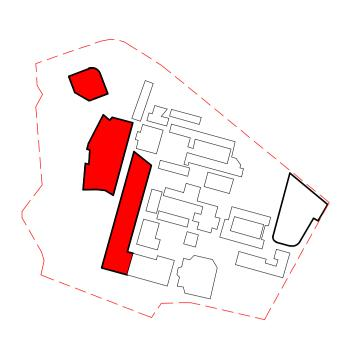



PHOTO 3





address Darcy Road, Westmead

^{client} Catholic Eduction Office Diocese of Parramatta

| DEVELOPMENT APPLICATION | | | |
|--------------------------------|--------------|---------------|--|
| | drawn: | DO | |
| | checked: | LB | |
| | verified: | CG | |
| | sheet size: | A1 | |
| north | scale: | 1 : 500 | |
| 0 15 | 38 | 60m | |
| | THROUGH SITE | LINK sheet | |
| 19122 | MP-DA-951 | В | |

project i