# **Development Consent**

# Section 4.38 of the Environmental Planning & Assessment Act 1979

As delegate of the Minister for Planning, I grant consent to the development application referred to in Schedule 1, subject to the conditions in Schedules 2 to 4.

These conditions are required to:

- prevent, minimise and/or offset any adverse environmental impacts of the development;
- set standards and performance measures for acceptable environmental performance; and
- provide for the ongoing environmental management of the development.

Sydney 10 May 2022

# **SCHEDULE 1**

Application Number: SSD 15950052

Applicant: Origin Energy Eraring Pty Ltd

Consent Authority: Minister for Planning

Land: See Appendix 2

**Development:** Eraring Battery Energy Storage System

**Green type represents Modification 1 – July 2023** 

The Department has prepared a consolidated version of the consent which is intended to include all modifications to the original determination instrument.

The consolidated version of the consent has been prepared by the Department with all due care. This consolidated version is intended to aid the consent holder by combining all consents relating to the original determination instrument but it does not relieve a consent holder of its obligation to be aware of and fully comply with all consent obligations as they are set out in the legal instruments, including the original determination instrument and all subsequent modification instruments.

# **TABLE OF CONTENTS**

DEFINITIONS	3
SCHEDULE 2	5
Obligation to Minimise Harm to the Environment	5
Terms of Consent	5
Batteries	5
Upgrading of Battery Storage and Ancillary Infrastructure	5
Structural Adequacy	5
Demolition	5
Protection of Public Infrastructure	6
Operation of Plant and Equipment	6
Applicability of Guidelines	6
Compliance	
Evidence of Consultation	6
SCHEDULE 3	7
Transport	7
Biodiversity	8
Amenity	9
Heritage	10
Soil and Water	11
Hazards	
Waste	13
Remediation	
Decommissioning and Rehabilitation	
SCHEDULE 4	14
Environmental Management	14
Notifications	15
Independent Environmental Audit	15
Access to Information	
WRITTEN INCIDENT NOTICICATION REQUIREMENTS	24

# **DEFINITIONS**

Aboriginal stakeholders

Ancillary infrastructure

Applicant

Battery storage

**BCS** 

Cessation of operations

Commissioning

Conditions of this consent Construction

Council

Decommissioning

Department
Development
Development footprint

DPE Water

EIS

EP&A Act EP&A Regulation

EPA Feasible

FRNSW Heavy vehicle

Heritage NSW Heritage item

Incident

Material harm

MW MWh

Minister Minimise

Non-compliance

Operation

Over-dimensional vehicle POEO Act NSW Government

Planning and Environment

Aboriginal stakeholders registered for cultural heritage consultation for the development

All project infrastructure with the exception of battery storage, including but not limited to substation, switching rooms, permanent offices, site compounds, electricity transmission lines and internal roads.

Origin Energy Eraring Pty Ltd, or any person who seeks to carry out the development approved under this consent

Large scale energy storage system

Biodiversity Conservation and Science Directorate within the Department

Operation of the development has ceased for a continuous period of 12 months. The testing of the components, equipment and systems of the Development following completion of construction, prior to operations commencing.

Conditions contained in Schedules 1 to 4 inclusive

The construction of the development, including but not limited to, the carrying out of any earthworks on site and the construction of battery storage and any ancillary infrastructure (but excludes road upgrades or maintenance works to the public road network, building/road dilapidation surveys, installation of fencing, artefact survey and/or salvage, overhead line safety marking and geotechnical drilling and/or surveying)

Lake Macquarie City Council

The removal of the battery storage system and ancillary infrastructure and/or rehabilitation of the site

Department of Planning and Environment The development as described in the EIS

The area within the site on which the components of the project will be constructed (shown in Appendix 1)

Water Group within the Department

The Environmental Impact Statement for Eraring Battery Energy Storage System dated 15 October 2021, the Submissions Report dated 28 February 2022, as modified by:

 Eraring Battery Energy Storage System Modification Application Mod 1 Report dated 8 June 2023.

Environmental Planning and Assessment Act 1979

Environmental Planning and Assessment Regulation (Development Certification and Fire Safety) 2021

**Environment Protection Authority** 

Feasible relates to engineering considerations and what is practical to build or implement

Fire and Rescue NSW

As defined by the Heavy Vehicle National Regulator under the *Heavy Vehicle National Law* 

Heritage NSW division within Department of Premier and Cabinet

An item as defined under the *Heritage Act 1977* and/or an Aboriginal Object or Aboriginal Place as defined under the *National Parks and Wildlife Act 1974* 

A set of circumstances that causes or threatens to cause material harm to the environment

Is harm that:

- involves actual or potential harm to the health or safety of human beings or to ecosystems that is not trivial; or
- results in actual or potential loss or property damage of an amount, or amounts in aggregate, exceeding \$10,000 (such loss includes the reasonable costs and expenses that would be incurred in taking all reasonable and practicable measures to prevent, mitigate or make good harm to the environment)

Megawatt

Megawatt hour

Minister for Planning, or delegate

Implement all reasonable and feasible mitigation measures to reduce the impacts of the development

An occurrence, set of circumstances or development that is a breach of this consent but is not an incident

The operation of the development, but does not include commissioning, trials of equipment or the use of temporary facilities

Over-mass and/or over-size/length vehicles

Protection of the Environment Operations Act 1997

Public infrastructure Linear and related infrastructure that provides services to the general public, such as

roads, railways, water supply, drainage, sewerage, gas supply, electricity, telephone,

telecommunications, irrigation channels and drainage channels

Reasonable relates to the application of judgement in arriving at a decision, taking Reasonable

into account: mitigation benefits, cost of mitigation versus benefits provided, community views and the nature and extent of potential improvements

The restoration of land disturbed by the development to a good condition, to ensure Rehabilitation

it is safe, stable and non-polluting

A dwelling in existence at the date of this consent Residence

**RFS** Rural Fire Service

**TfNSW** 

Planning Secretary Secretary of the Department, or nominee

As shown in Appendix 1 and listed in Appendix 2 Site

Temporary facilities used for the construction, upgrading and/or decommissioning of Temporary facilities

the development, including but not limited to temporary site offices and compounds, materials storage compounds, maintenance workshops, material stockpiles, laydown

Transport for New South Wales

The augmentation and/or replacement of battery storage and ancillary infrastructure Upgrading

on site (excluding maintenance) in accordance with the conditions of this consent

Vehicle movement One vehicle entering and leaving the site

# **SCHEDULE 2**

#### PART A ADMINISTRATIVE CONDITIONS

# **OBLIGATION TO MINIMISE HARM TO THE ENVIRONMENT**

A1. In meeting the specific performance measures and criteria in this consent, all reasonable and feasible measures must be implemented to prevent, and if prevention is not reasonable and feasible, minimise, any material harm to the environment that may result from the construction, operation, rehabilitation or decommissioning of the development.

# **TERMS OF CONSENT**

- A2. The development may only be carried out:
  - (a) in compliance with the conditions of this consent;
  - (b) in accordance with all written directions of the Planning Secretary;
  - (c) generally in accordance with the EIS; and
  - (d) generally in accordance with the Development Layout in Appendix 1.
- A3. The Applicant must comply with any requirement/s of the Planning Secretary arising from the Department's assessment of:
  - (a) any strategies, plans or correspondence that are submitted in accordance with this consent;
  - (b) any reports, reviews or audits commissioned by the Department regarding compliance with this consent; and
  - (c) the implementation of any actions or measures contained in these documents.
- A4. The conditions of this consent and directions of the Planning Secretary prevail to the extent of any inconsistency, ambiguity or conflict between them and a document listed in condition A2(c) or A2(d). In the event of an inconsistency, ambiguity or conflict between any of the documents listed in condition A2(c) or A2(d), the most recent document prevails to the extent of the inconsistency, ambiguity or conflict.

#### **BATTERIES**

# **Battery Storage Restriction**

A5. The battery storage facility or system associated with the development must not exceed a total delivery capacity of 700 MW or a storage capacity of 2.800 MWh.

Note: This condition does not prevent the Applicant from seeking to lodge a separate development application or modify this consent to increase the capacity of the battery storage facility or system in the future.

# **UPGRADING OF BATTERY STORAGE AND ANCILLARY INFRASTRUCTURE**

A6. The Applicant may upgrade the battery storage and/or ancillary infrastructure on site provided these upgrades remain within the approved development footprint of the site. Prior to carrying out any such upgrades, the Applicant must provide revised layout plans and project details of the development to the Planning Secretary incorporating the proposed upgrades.

# STRUCTURAL ADEQUACY

A7. The Applicant must ensure that all new buildings and structures, and any alterations or additions to existing buildings and structures, are constructed in accordance with the relevant requirements of the *Building Code of Australia*.

## Notes:

- Under Part 6 of the EP&A Act, the Applicant is required to obtain construction and occupation certificates for the development.
- The EP&A Regulation (Development Certification and Fire Safety) 2021 sets out the requirements for the certification of the development.

# **DEMOLITION**

A8. The Applicant must ensure that all demolition work on site is carried out in accordance with *Australian Standard AS 2601-2001: The Demolition of Structures*, or its latest version.

#### PROTECTION OF PUBLIC INFRASTRUCTURE

- A9. Unless the Applicant and the applicable authority agree otherwise, the Applicant must:
  - (a) repair, or pay the full costs associated with repairing, any public infrastructure that is damaged by the development; and
  - (b) relocate, or pay the full costs associated with relocating, any public infrastructure that needs to be relocated as a result of the development.

Note: This condition does not apply to the upgrade and maintenance of the road network, which is expressly provided for in the conditions of this consent.

#### **OPERATION OF PLANT AND EQUIPMENT**

- A10. All plant and equipment used on site, or in connection with the development, must be:
  - (a) maintained in a proper and efficient condition; and
  - (b) operated in a proper and efficient manner.

# **APPLICABILITY OF GUIDELINES**

A11. References in the conditions of this consent to any guideline, protocol, Australian Standard or policy are to such guidelines, protocols, Standards or policies in the form they are in as at the date of this consent.

However, consistent with the conditions of this consent and without altering any limits or criteria in this consent, the Planning Secretary may, when issuing directions under this consent in respect of ongoing monitoring and management obligations, require compliance with an updated or revised version of such a guideline, protocol, Standard or policy, or a replacement of them.

#### **COMPLIANCE**

A12. The Applicant must ensure that all of its employees, contractors (and their sub-contractors) are made aware of, and are instructed to comply with, the conditions of this consent relevant to activities they carry out in respect of the development.

# **EVIDENCE OF CONSULTATION**

- A13. Where conditions of this consent require consultation with an identified party, the Applicant must:
  - (a) consult with the relevant party prior to submitting the subject document to the Planning Secretary for approval: and
  - (b) provide details of the consultation undertaken including:
    - (i) the outcome of that consultation, matters resolved and unresolved; and
    - (ii) details of any disagreement remaining between the party consulted and the Applicant and how the Applicant has addressed the matters not resolved.

## **SCHEDULE 3**

#### PART B ENVIRONMENTAL CONDITIONS - GENERAL

#### **TRANSPORT**

## **Over-Dimensional and Heavy Vehicle Restrictions**

- B1. The Applicant must ensure that the:
  - (a) development does not generate more than:
    - (i) 60 heavy vehicle movements a day during construction, upgrading and decommissioning;
    - (ii) 10 over-dimensional vehicle movements during construction, upgrading and decommissioning;
  - (b) length of any vehicles (excluding over-dimensional vehicles) used for the development does not exceed 26 metres,

unless the Planning Secretary agrees otherwise.

B2. The Applicant must keep accurate records of the number of over-dimensional and heavy vehicles entering or leaving the site each day for the duration of the project.

#### **Access Route**

B3. All over-dimensional and heavy vehicles associated with the development must travel to and from the site via Wangi Road and Rocky Point Road as identified in the figure in Appendix 3.

Note: The Applicant is required to obtain relevant permits under the Heavy Vehicle National Law (NSW) for the use of overdimensional vehicles on the road network.

#### **Site Access**

B4. All vehicles associated with the development must enter and exit the site via the access point off Rocky Point Road, as identified in Appendix 3.

# **Road Maintenance**

- B5. The Applicant must:
  - (a) undertake an independent dilapidation survey to assess the:
    - existing condition of Rocky Point Road on the transport route, prior to construction, upgrading or decommissioning works; and
    - (ii) condition of Rocky Point Road on the transport route, following construction, upgrading or decommissioning works;
  - repair Rocky Point Road on the transport route if dilapidation surveys identify that the road has been damaged as a result of vehicle movements related to the project during construction, upgrading or decommissioning works;

in consultation with Council.

If there is a dispute between the Applicant and Council about the repair of the road, then either party may refer the matter to the Planning Secretary for resolution.

# **Operating Conditions**

- B6. The Applicant must ensure:
  - (a) the internal roads are constructed as all-weather roads;
  - (b) there is sufficient parking on site for all vehicles, and no parking occurs on the public road network in the vicinity of the site;
  - (c) the capacity of the existing roadside drainage network is not reduced;
  - (d) all vehicles are loaded and unloaded on site, and enter and leave the site in a forward direction; and
  - (e) development-related vehicles leaving the site are in a clean condition to minimise dirt being tracked onto the sealed public road network.

#### **Traffic Management Plan**

- B7. Prior to commencing construction, the Applicant must prepare a Traffic Management Plan for the development in consultation with TfNSW and Council, and to the satisfaction of the Planning Secretary. This plan must include:
  - (a) details of the transport route to be used for all development-related traffic;
  - (b) details of the measures that would be implemented to minimise traffic impacts during construction, upgrading or decommissioning works, including:
    - (i) details of the dilapidation surveys required by condition B5 of this consent;
    - (ii) temporary traffic controls, including detours and signage;
    - (iii) notifying the local community about development-related traffic impacts;
    - (iv) procedures for receiving and addressing complaints from the community about development-related traffic:
    - (v) minimising potential cumulative traffic impacts with other State significant development projects in the area:
    - (vi) minimising dirt tracked onto the public road network from development-related traffic;
    - (vii) scheduling of haulage vehicle movements to minimise convoy length orplatoons;
    - (viii) responding to local climate conditions that may affect road safety such as fog, dust, wet weather and flooding;
    - (ix) responding to any emergency repair or maintenance requirements; and
    - (x) a traffic management system for managing over-dimensional vehicles;
  - (c) a driver's code of conduct that addresses:
    - (i) driver fatigue:
    - (ii) procedures to ensure that drivers adhere to the designated transport routes and speed limits; and
    - (iii) procedures to ensure that drivers implement safe driving practices;
  - (d) a program to ensure drivers working on the development receive suitable training on the code of conduct and any other relevant obligations under the Traffic Management Plan.

Following the Planning Secretary's approval, the Applicant must implement the Traffic Management Plan.

#### **BIODIVERSITY**

## **Vegetation Clearance**

B8. The Applicant must not clear any native vegetation or fauna habitat located outside the approved disturbance areas described in the EIS.

# **Biodiversity Offsets**

B9. Prior to carrying out any development that could directly or indirectly impact the biodiversity values requiring offset, the Applicant must retire biodiversity credits of a number and class specified in Table 1 and Table 2 below, unless the Planning Secretary agrees otherwise.

The retirement of these credits must be carried out in accordance with the NSW Biodiversity Offsets Scheme and can be achieved by:

- (a) acquiring or retiring 'biodiversity credits' within the meaning of the Biodiversity Conservation Act 2016;
- (b) making payments into an offset fund that has been developed by the NSW Government; or
- (c) funding a biodiversity conservation action that benefits the entity impacted and is listed in the ancillary rules of the biodiversity offset scheme.

Table 1: Ecosystem Credit Requirements

Vegetation Community	PCT ID	Credits Required
Scribbly Gum - Red Bloodwood - Angophora inopina heathy woodland on lowlands of the Central Coast (moderate condition)	1636	111
Prickly-leaved Paperbark Forest on coastal lowlands of the Central Coast and Lower North Coast (low condition)	1716	8

Table 2: Species Credit Requirements

Species Credit Species	Credits Required
Swift parrot (Lathamus discolor)	128
Squirrel glider (Petaurus norfolcensis)	135
Small- flower grevillea (Grevillea parviflora subsp. parviflora)	6
Black- eyed Susan (Tetratheca juncea)	6

#### **Biodiversity Management Plan**

- B10. Prior to commencing construction, the Applicant must prepare a Biodiversity Management Plan for the development in consultation with BCS, and to the satisfaction of the Planning Secretary. This plan must:
  - (a) include a description of the measures and timeframes that would be implemented for:
    - (i) protecting vegetation and fauna habitat outside the approved disturbance areas;
    - (ii) minimising clearing and avoiding unnecessary disturbance of vegetation that is associated with the construction and operation of the development;
    - (iii) minimising the impacts to fauna on site and implementing fauna management protocols;
    - (iv) avoiding the removal of hollow-bearing trees during spring to avoid the main breeding period for hollow-dependent fauna (or other reasonable and feasible measure);
    - (v) rehabilitating and revegetating temporary disturbance areas with species that are endemic to the area;
    - (vi) maximising the salvage of vegetative and soil resources within the approved disturbance area for beneficial reuse in the enhancement or the rehabilitation of the site; and
    - (vii) controlling weeds, feral pests and pathogens;
  - (b) include a program to monitor and report on the effectiveness of mitigation measures;
  - (c) include an incidental threatened species finds protocol to identify the avoid and/or minimise and/or offset options to be implemented if additional threatened species are discovered on site;
  - (d) include details of who would be responsible for monitoring, reviewing and implementing the plan.

Following the Planning Secretary's approval, the Applicant must implement the Biodiversity Management Plan.

Note: If the biodiversity credits are retired via a Biodiversity Stewardship Agreement, then the Biodiversity Management Plan does not need to include any of the matters that are covered under the Biodiversity Stewardship Agreement.

# **AMENITY**

# **Construction, Upgrading and Decommissioning Hours**

- B11. Unless the Planning Secretary agrees otherwise, the Applicant may only undertake construction, upgrading or decommissioning activities between:
  - (a) 7 am to 6 pm Monday to Friday;
  - (b) 8 am to 1 pm Saturdays; and
  - (c) at no time on Sundays and NSW public holidays.

The following construction, upgrading or decommissioning activities may be undertaken outside these hours without the approval of the Planning Secretary:

- the delivery of materials as requested by the NSW Police Force or other authorities for safety reasons; or
- emergency work to avoid the loss of life, property and/or material harm to the environment.

# Noise

# B12. The Applicant must:

- (a) minimise the noise generated by any construction, upgrading or decommissioning activities on site in accordance with the best practice requirements outlined in the *Interim Construction Noise Guideline* (DECC,2009), or its latest version;
- (b) take all reasonable and feasible steps to minimise operational noise and ensure that the noise generated by the operation of the development does not exceed the noise limits at the times and locations in Table 3 below and identified in the figure in Appendix 4 to be determined in accordance with the procedures in the NSW Noise Policy for Industry (EPA, 2017) at any non-associated residence.

Table 3: Noise Limit Requirements

Receiver type	Time of day	Recommended L <sub>Aeq</sub> Noise Level dB(A)
NCA 1 - Gradwells Road,	Day (7 am to 6 pm)	46
Dora Creek Eastern Border Street, Eraring	Evening (6 pm to 10 pm)	44
	Night (10 pm to 7 am)	43
NCA 2 - Dora Street and surrounds, Dora Creek	Day (7 am to 6 pm)	45
	Evening (6 pm to 10 pm)	43
	Night (10 pm to 7 am)	38
NCA 3 - Western Border Street, Eraring	Day (7 am to 6 pm)	48
	Evening (6 pm to 10 pm)	44
	Night (10 pm to 7 am)	42
NCA 4 - Eastern Border Street, Eraring	Day (7 am to 6 pm)	53
	Evening (6 pm to 10 pm)	46
	Night (10 pm to 7 am)	42
NCA 5 - Point Piper Road and surrounds, Eraring	Day (7 am to 6 pm)	40
	Evening (6 pm to 10 pm)	35
	Night (10 pm to 7 am)	35

#### **Dust**

B13. The Applicant must minimise the dust generated by the development.

#### Visual

# B14. The Applicant must:

- (a) minimise the off-site visual impacts of the development, including the potential for any glare or reflection;
- (b) ensure the appearance of all ancillary infrastructure (including paint colours) blends in as far as possible with the surrounding landscape; and
- (c) not mount any advertising signs or logos on site, except where this is required for identification or safety purposes..

# Lighting

# B15. The Applicant must:

- (a) minimise the off-site lighting impacts of the development; and
- (b) ensure that any external lighting associated with the development:
  - (i) is installed as low intensity lighting (except where required for safety or emergency purposes);
  - (ii) does not shine above the horizontal; and
  - (iii) complies with Australian/New Zealand Standard AS/NZS 4282:2019 Control of Obtrusive Effects of Outdoor Lighting, or its latest version.

# **HERITAGE**

# **Protection of Heritage Items**

B16. The Applicant must ensure the development does not cause any direct or indirect impacts on the Aboriginal heritage items located outside the approved development footprint.

#### **Chance Finds Protocol**

B17. Prior to the commencement of construction, the Applicant must prepare a Chance Finds Protocol for the development in consultation with the Aboriginal Stakeholders, and to the satisfaction of Heritage NSW. Following approval, the Applicant must implement the Chance Finds Protocol.

#### **SOIL AND WATER**

# **Water Supply**

B18. The Applicant must ensure that it has sufficient water for all stages of the development, and if necessary, adjust the scale of the development to match its available water supply.

Note: Under the Water Act 1912 and/or the Water Management Act 2000, the Applicant is required to obtain the necessary water licences for the development.

#### **Water Pollution**

B19. The Applicant must ensure that the development does not cause any water pollution, as defined under Section 120 of the POEO Act.

# **Operating Conditions**

- B20. The Applicant must:
  - (a) minimise any soil erosion and control sediment generation:
  - (b) ensure that construction, upgrading or decommissioning of the development has appropriate erosion and sedimentation controls, designed, installed and maintained in accordance with the relevant requirements in the *Managing Urban Stormwater: Soils and Construction* (Landcom, 2004) manual, or its latest version;
  - (c) ensure the battery storage and ancillary infrastructure (including security fencing) are designed, constructed and maintained to reduce impacts on surface water, localised flooding and groundwater at the site:
  - (d) ensure the battery storage and ancillary infrastructure are designed, constructed and maintained to avoid causing any erosion on site; and
  - (e) ensure all works are undertaken in accordance with *Guidelines for Controlled Activities on Waterfront Land* (NRAR, 2018), or its latest version, unless DPIE Water agrees otherwise.

# **HAZARDS**

# **Fire Safety Study**

- B21. Prior to commencing construction, the Applicant must prepare a Fire Safety Study for the development, and to the satisfaction of FRNSW and the Planning Secretary in writing. The study must:
  - (a) be consistent with the:
    - (i) Department's Hazardous Industry Planning Advisory Paper No. 2 'Fire Safety Study' guideline and relevant Australian Standards and International Guidelines; and
    - (ii) NSW Government's Best Practice Guidelines for Contaminated Water Retention and Treatment Systems; and
  - (b) describe the final design of the battery storage facility; and
  - (c) identify measures to eliminate the expansion of any fire incident including:
    - (i) adequate fire safety systems and water supply; and
    - (ii) separation and / or compartmentalisation of battery units; and
    - (iii) strategies and incident control measures specific to the battery storage facility design.

Following approval by the Planning Secretary, the Applicant must implement the measures described in the Fire Safety Study.

# **Storage and Handling of Dangerous Goods**

- B22. The Applicant must store and handle all chemicals, fuels and oils used on-site in accordance with:
  - (a) the requirements of all relevant Australian Standards; and
  - (b) the NSW EPA's Storing and Handling of Liquids: Environmental Protection Participants Handbook if the chemicals are liquids.

In the event of an inconsistency between the requirements (a) and (b) above, the most stringent requirement must prevail to the extent of the inconsistency.

# **Operating Conditions**

- B23. The Applicant must:
  - (a) minimise the fire risks of the development, including managing vegetation fuel loads on-site;
  - (b) ensure that the development:
    - (i) includes defendable space permitting unobstructed vehicle access to the site;

(ii)

- (iii) complies with the relevant construction and asset protection requirements in the RFS's Planning for Bushfire Protection 2019 (or equivalent) and Standards for Asset Protection Zones, including managing the site as an inner protection area and locating all project components to be outside the flame length;
- (iv) is suitably equipped to respond to any fires on site including provision of a 20,000 litre water supply tank fitted with a 65 mm Storz fitting and a FRNSW compatible suction connection located adjacent to an internal access road;
- (c) assist the RFS and emergency services as much as practicable if there is a fire in the vicinity of the site: and
- (d) notify the relevant local emergency management committee following construction of the development, and prior to commencing operations.

# **Emergency Plan**

- B24. Prior to commencing construction, the Applicant must develop and implement a comprehensive Emergency Plan and detailed emergency procedures for the development, and provide a copy of the plan to the local Fire Control Centre. The Applicant must keep two copies of the plan on-site in a prominent position adjacent to the site entry point at all times. The plan must:
  - (a) be consistent with the Department's Hazardous Industry Planning Advisory Paper No. 1, 'Emergency Planning' and RFS's Planning for Bushfire Protection 2019 (or equivalent), including preparation of an Emergency Services Information Package in accordance with Emergency services information package and tactical fire plan (FRNSW, 2019), to the satisfaction of FRNSW and RFS;
  - (b) identify the fire risks and hazards and detailed measures for the development to prevent or mitigate fires igniting;
  - (c) be prepared in accordance with the findings of the Fire Safety Study required under Condition B21;
  - (d) include procedures that would be implemented if there is a fire on-site or in the vicinity of the site;
  - (e) list works that should not be carried out during a total fire ban
  - (f) include availability of fire suppression equipment, access and water:
  - (g) include procedures for the storage and maintenance of any flammable materials;
  - (h) notification of the local RFS Fire Control Centre for any works that have the potential to ignite surrounding vegetation proposed to be carried out during a bushfire danger period to ensure whether conditions are appropriate:
  - (i) detail access provisions for emergency vehicles and contact details for both a primary and alternative site contact who may be reached 24/7 in the event of an emergency;
  - (j) include a figure showing site infrastructure, Asset Protection Zone and the on-site water supply tank;
  - (k) include location of hazards (physical, chemical and electrical) that may impact on fire fighting operations and procedures to manage identified hazards during fire fighting operations;
  - (i) include details of the location, management and maintenance of the Asset Protection Zone and who is responsible for the maintenance and management of the Asset Protection Zone;
  - (m) include bushfire emergency management planning; and
  - (n) include details of the how RFS would be notified, and procedures that would be implemented, in the event that:
    - (i) there is a fire on-site or in the vicinity of the site;
    - (ii) there are any activities on site that would have the potential to ignite surrounding vegetation; or
    - (iii) there are any proposed activities to be carried out during a bushfire danger period.
  - (o) include details on how the battery storage facility and sub-systems can be safely isolated in an emergency.

The applicant must implement the Emergency Plan for the duration of the development.

#### **WASTE**

- B25. The Applicant must:
  - (a) minimise the waste generated by the development;
  - (b) classify all waste generated on site in accordance with the EPA's Waste Classification Guidelines 2014 (or its latest version);
  - (c) store and handle all waste on site in accordance with its classification;
  - (d) not receive or dispose of any waste on site; and
  - (e) remove all waste from the site as soon as practicable, and ensure it is reused, recycled or sent to an appropriately licensed waste facility for disposal.

#### REMEDIATION

#### **Unexpected Finds**

B26. Prior to the commencement of construction, the Applicant must prepare an unexpected finds procedure to ensure that potentially contaminated material is appropriately managed. The procedure must form part of the Environmental Management Strategy for the development and must ensure any material identified as contaminated is to be disposed off-site, with the disposal location and results of testing submitted to the Planning Secretary, prior to its removal from the site.

# **Remedial Works**

B27. If unexpected contamination is found and remediation is required, the Applicant must develop and implement a Remedial Action Plan prepared in accordance with the relevant guidelines produced or approved under the *Contaminated Lands Management Act 1997.* Remediation works must be undertaken by a suitably qualified and experienced consultant(s).

# **Validation Report**

B28. Within one month of the completion of any required remediation works, the Applicant must submit a copy of a validation report/letter to the Planning Secretary, which has been prepared, or reviewed and approved, by a consultant certified under either the Environment Institute of Australia and New Zealand's Certified Environmental Practitioner (Site Contamination) Scheme (CEnvP(SC)) or the Soil Science Australia Certified Professional Soil Scientist Contaminated Site Assessment and Management (CPSS CSAM) Scheme.

# DECOMMISSIONING AND REHABILITATION

B29. Within 18 months of the cessation of operations, unless the Planning Secretary agrees otherwise, the Applicant must rehabilitate the site to the satisfaction of the Planning Secretary. This rehabilitation must comply with the objectives in Table 3.

Table 3: Rehabilitation Objectives

Feature	Objective
Site	Safe, stable and non-polluting
Battery storage infrastructure	To be decommissioned and removed, unless the Planning Secretary agrees otherwise
Land use	Restore land capability to pre-existing use
Community	Ensure public safety at all times.

# **SCHEDULE 4**

# PART C ENVIRONMENTAL MANAGEMENT, REPORTING and Auditing

#### **ENVIRONMENTAL MANAGEMENT**

#### **Environmental Management Strategy**

- C1. Prior to commencing construction, the Applicant must prepare an Environmental Management Strategy for the development to the satisfaction of the Planning Secretary. This strategy must:
  - (a) provide the strategic framework for environmental management of the development;
  - (b) identify the statutory approvals that apply to the development;
  - describe the role, responsibility, authority and accountability of all key personnel involved in the environmental management of the development;
  - (d) set out the procedures that would be implemented to:
    - (i) keep the local community and relevant agencies informed about the operation and environmental performance of the development;
    - (ii) receive, handle, respond to, and record complaints;
    - (iii) resolve any disputes that may arise;
    - (iv) respond to any non-compliance;
    - (v) respond to emergencies; and
  - (e) include:
    - references to any strategies, plans and programs approved under the conditions of this consent; and
    - (ii) a clear plan depicting all the monitoring to be carried out in relation to the development, including a table summarising all the monitoring and reporting obligations under the conditions of this consent.

Following the Planning Secretary's approval, the Applicant must implement the Environmental Management Strategy.

# Revision of Strategies, Plans and Programs

- C2. The Applicant must:
  - (f) update the strategies, plans or programs required under this consent to the satisfaction of the Planning Secretary prior to carrying out any upgrading or decommissioning activities on site; and
  - (g) review and, if necessary, revise the strategies, plans or programs required under this consent to the satisfaction of the Planning Secretary within 1 month of the:
    - (i) submission of an incident report under condition C10;
    - (ii) submission of an audit report under condition C14; or
    - (iii) any modification to the conditions of this consent.

# Staging, Combining and Updating Strategies, Plans or Programs

- C3. With the approval of the Planning Secretary, the Applicant may:
  - (a) prepare and submit any strategy, plan or program required by this consent on a staged basis (if a clear description is provided as to the specific stage and scope of the development to which the strategy, plan or program applies, the relationship of the stage to any future stages and the trigger for updating the strategy, plan or program);
  - (b) combine any strategy, plan or program required by this consent (if a clear relationship is demonstrated between the strategies, plans or programs that are proposed to be combined); and
  - (c) update any strategy, plan or program required by this consent (to ensure the strategies, plans and programs required under this consent are updated on a regular basis and incorporate additional measures or amendments to improve the environmental performance of the development).
- C4. If the Planning Secretary agrees, a strategy, plan or program may be staged or updated without consultation being undertaken with all parties required to be consulted in the relevant condition in this consent.
- C5. If approved by the Planning Secretary, updated strategies, plans or programs supersede the previous versions of them and must be implemented in accordance with the condition that requires the strategy, plan or program.

C6. If the Planning Secretary agrees, a strategy, plan or program may be staged without addressing particular requirements of the relevant condition of this consent if those requirements are not applicable to the particular stage.

#### **NOTIFICATIONS**

#### **Notification of Department**

C7. Prior to commencing the construction, operations, upgrading or decommissioning of the development or the cessation of operations, the Applicant must notify the Department in writing via the Major Projects website portal of the date of commencement, or cessation, of the relevant phase.

If any of these phases of the development are to be staged, then the Applicant must notify the Department in writing prior to commencing the relevant stage, and clearly identify the development that would be carried out during the relevant stage.

# **Final Layout Plans**

C8. Prior to commencing construction, the Applicant must submit detailed plans of the final layout of the development to the Department via the Major Projects website, showing comparison to the approved layout and including details on the siting of the battery storage and ancillary infrastructure, via the Major Projects website.

The Applicant must ensure that the development is constructed in accordance with the Final Layout Plans.

#### Work as Executed Plans

C9. Prior to commencing operations or following the upgrades of any battery storage infrastructure or ancillary infrastructure, the Applicant must submit work as executed plans of the development showing comparison to the final layout plans to the Department via the Major Projects website.

#### **Incident Notification**

C10. The Department must be notified in writing via the Major Projects website immediately after the Applicant becomes aware of an incident. The notification must identify the development (including the development application number and the name of the development if it has one) and set out the location and nature of the incident. Subsequent notification requirements must be given, and reports submitted in accordance with the requirements set out in Appendix 4.

# **Non-Compliance Notification**

- C11. The Planning Secretary must be notified in writing via the Major Projects website within seven days after the Applicant becomes aware of any non-compliance.
- C12. A non-compliance notification must identify the development and the application number for it, set out the condition of consent that the development is non-compliant with, the way in which it does not comply and the reasons for the non-compliance (if known) and what actions have been, or will be, undertaken to address the non-compliance.
- C13. A non-compliance which has been notified as an incident does not need to also be notified as a non-compliance.

# INDEPENDENT ENVIRONMENTAL AUDIT

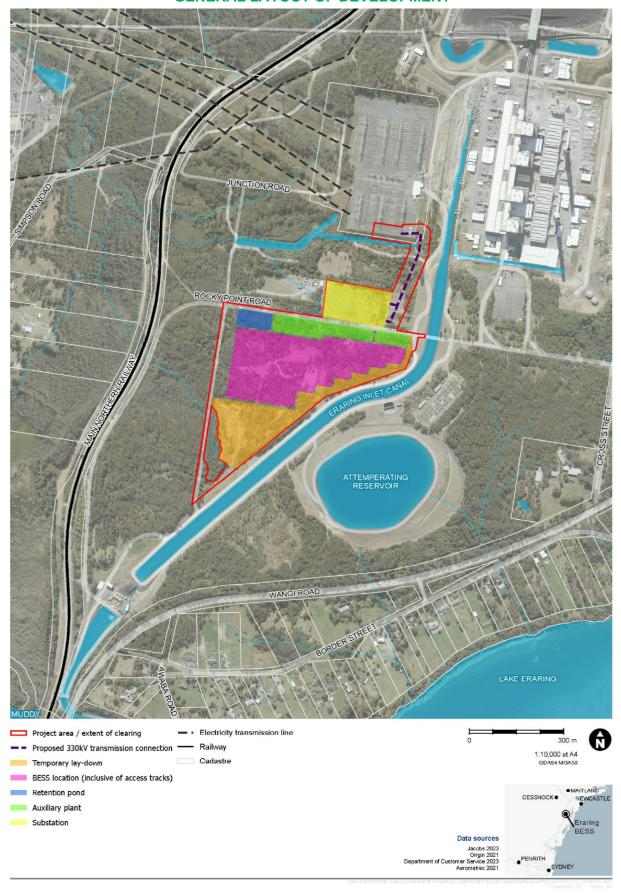
- C14. Independent Audits of the development must be conducted and carried out at the frequency and in accordance with the *Independent Audit Post Approval Requirements* (2020) to the following frequency: .
  - (a) within 3 months of commencing construction; and
  - (b) within 3 months of commencing operations.
- C15. Proposed independent auditors must be agreed to in writing by the Planning Secretary prior to the commencement of an Independent Audit.
- C16. The Planning Secretary may require the initial and subsequent Independent Audits to be undertaken at different times to those specified in condition C14 upon giving at least 4 weeks' notice to the Applicant of the date upon which the audit must be commenced.
- C16. In accordance with the specific requirements in the *Independent Audit Post Approval Requirements* (2020), the Applicant must:
  - review and respond to each Independent Audit Report prepared under condition C14 of this consent, or condition C16 of Schedule 4 where notice is given by the Planning Secretary;

- (b) submit the response to the Planning Secretary; and
- (c) make each Independent Audit Report, and response to it, publicly available within 60 days of submission to the Planning Secretary, unless otherwise agreed by the Planning Secretary.
- C17. Independent Audit Reports and the Applicant's response to audit findings must be submitted to the Planning Secretary within 2 months of undertaking the independent audit site inspection as outlined in the *Independent Post Approvals Requirements* (2020) unless otherwise agreed by the Planning Secretary.
- C18. Notwithstanding the requirements of the *Independent Audit Post Approvals Requirements* (2020), the Planning Secretary may approve a request for ongoing independent operational audits to be ceased, where it has been demonstrated to the Planning Secretary's satisfaction that independent operational audits have demonstrated operational compliance.

# **ACCESS TO INFORMATION**

- C19. The Applicant must:
  - (a) make the following information publicly available on its website as relevant to the stage of the development:
    - (i) the EIS;
    - (ii) the final layout plans for the development;
    - (iii) current statutory approvals for the development;
    - (iv) approved strategies, plans or programs required under the conditions of this consent;
    - the proposed staging plans for the development if the construction, operation and/or decommissioning of the development is to be staged;
    - (vi) a comprehensive summary of the monitoring results of the development, which have been reported in accordance with the various plans and programs approved under the conditions of this consent;
    - (vii) how complaints about the development can be made;
    - (viii) any independent environmental audit, and the Applicant's response to the recommendations in any audit; and
    - (ix) any other matter required by the Planning Secretary; and
  - (b) keep this information up to date.

# APPENDIX 1: GENERAL LAYOUT OF DEVELOPMENT



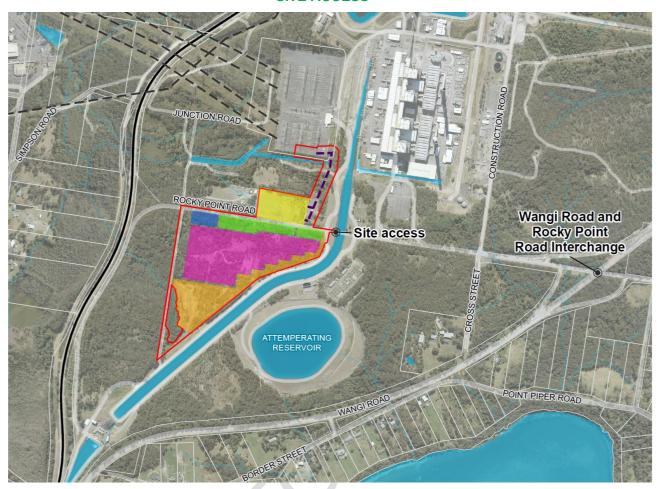
# APPENDIX 2: SCHEDULE OF LANDS

Lot Number	Deposit Plan (DP)
10	1050120
11	1050120

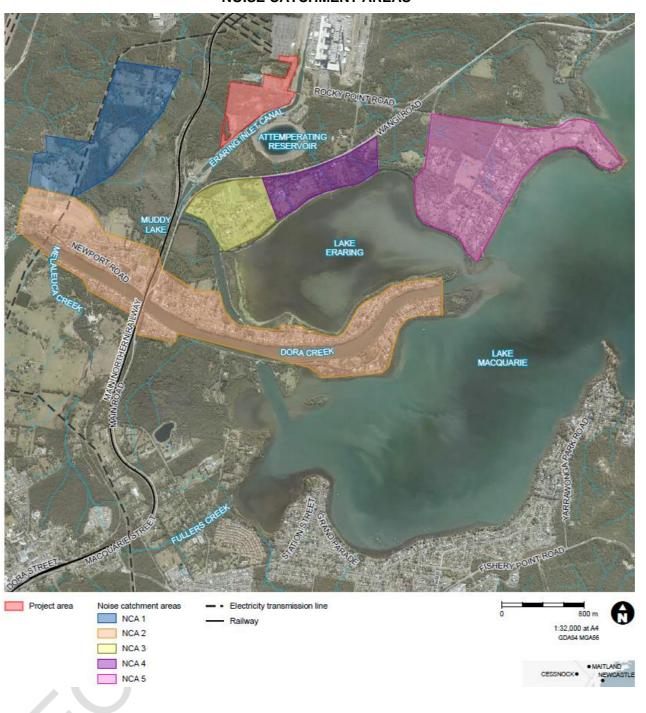
Note: The project site will also be taken to include any crown land and road reserves contained within the project site.



# **APPENDIX 3: SITE ACCESS**



# APPENDIX 4: NOISE CATCHMENT AREAS



# APPENDIX 5: INCIDENT NOTIFICATION AND REPORTING REQUIREMENTS WRITTEN INCIDENT NOTIFICATION REQUIREMENTS

- 1. A written incident notification addressing the requirements set out below must be submitted to the Planning Secretary via the Major Projects website within seven days after the Applicant becomes aware of an incident. Notification is required to be given under this condition even if the Applicant fails to give the notification required under condition 44 of Schedule 4 or, having given such notification, subsequently forms the view that an incident has not occurred.
- 2. Written notification of an incident must:
  - (a) identify the development and application number;
  - (b) provide details of the incident (date, time, location, a brief description of what occurred and why it is classified as an incident);
  - (c) identify how the incident was detected;
  - (d) identify when the applicant became aware of the incident;
  - (e) identify any actual or potential non-compliance with conditions of consent;
  - (f) describe what immediate steps were taken in relation to the incident;
  - (g) identify further action(s) that will be taken in relation to the incident; and
  - (h) identify a project contact for further communication regarding the incident.
- 3. Within 30 days of the date on which the incident occurred or as otherwise agreed to by the Planning Secretary, the Applicant must provide the Planning Secretary and any relevant public authorities (as determined by the Planning Secretary) with a detailed report on the incident addressing all requirements below, and such further reports as may be requested.
- 4. The Incident Report must include:
  - (a) a summary of the incident;
  - (b) outcomes of an incident investigation, including identification of the cause of the incident;
  - (c) details of the corrective and preventative actions that have been, or will be, implemented to address the incident and prevent recurrence; and
  - (d) details of any communication with other stakeholders regarding the incident.