# WESTMEAD CATHOLIC COMMUNITY

Westmead NSW 2145

# LANDSCAPE DOCUMENTATION

### **DOCUMENT REGISTER**

DRAWING NUMBER	DRAWING NAME	SCALE / DRAWING SIZE
LA-001	LANDSCAPE COVER SHEET	
LA-101	LANDSCAPE MASTERPLAN	1:1000 / A1
LA-102	GENERAL ARRANGEMENT PLAN	1:500 / A1
LA-201	EXISTING TREE PLAN	1:500 / A1
LA-301	PARISH LANDSCAPE PLAN	1:250 / A1
LA-302	PARISH LANDSCAPE SECTION	1:100 / A1
LA-401	PRIMARY SCHOOL LANDSCAPE PLAN - GROUND LEVEL	1:250 / A1
LA-402	PRIMARY SCHOOL LANDSCAPE SECTION	1:100 / A1
LA-403	PRIMARY SCHOOL LANDSCAPE PLAN - LEVEL 1	1:250 / A1
LA-404	PRIMARY SCHOOL LANDSCAPE PLAN - LEVEL 2	1:250 / A1
LA-405	PRIMARY SCHOOL LANDSCAPE PLAN - LEVEL 3	1:250 / A1
LA-406	PRIMARY SCHOOL LANDSCAPE PLAN - LEVEL 4	1:250 / A1
LA-407	PRIMARY SCHOOL LANDSCAPE PLAN - LEVEL 5	1:250 / A1
LA-501	CELC LANDSCAPE PLAN AND SECTION	1:200 / A1
LA-601	INDICATIVE PLANTING PALETTE	-
LA-701	EXTERNAL FINISHES PALETTE	
LA-801	LANDSCAPE ROOFTOP SOIL DEPTHS- LEVEL 5	1:200 / A1
LA-802	WAYFINDING ANALYSIS	1:1000 / A1
LA-803	TREE CANOPY COVERAGE	1:500 / A1

# FOR DEVELOPMENT APPLICATION



© GROUND INK PTY LTD THIS DESIGN AND DRAWING IS PROTECTED BY COPYRIGHT.





https://www.alleanza.com.au/





SYDNEY, NSW 2000

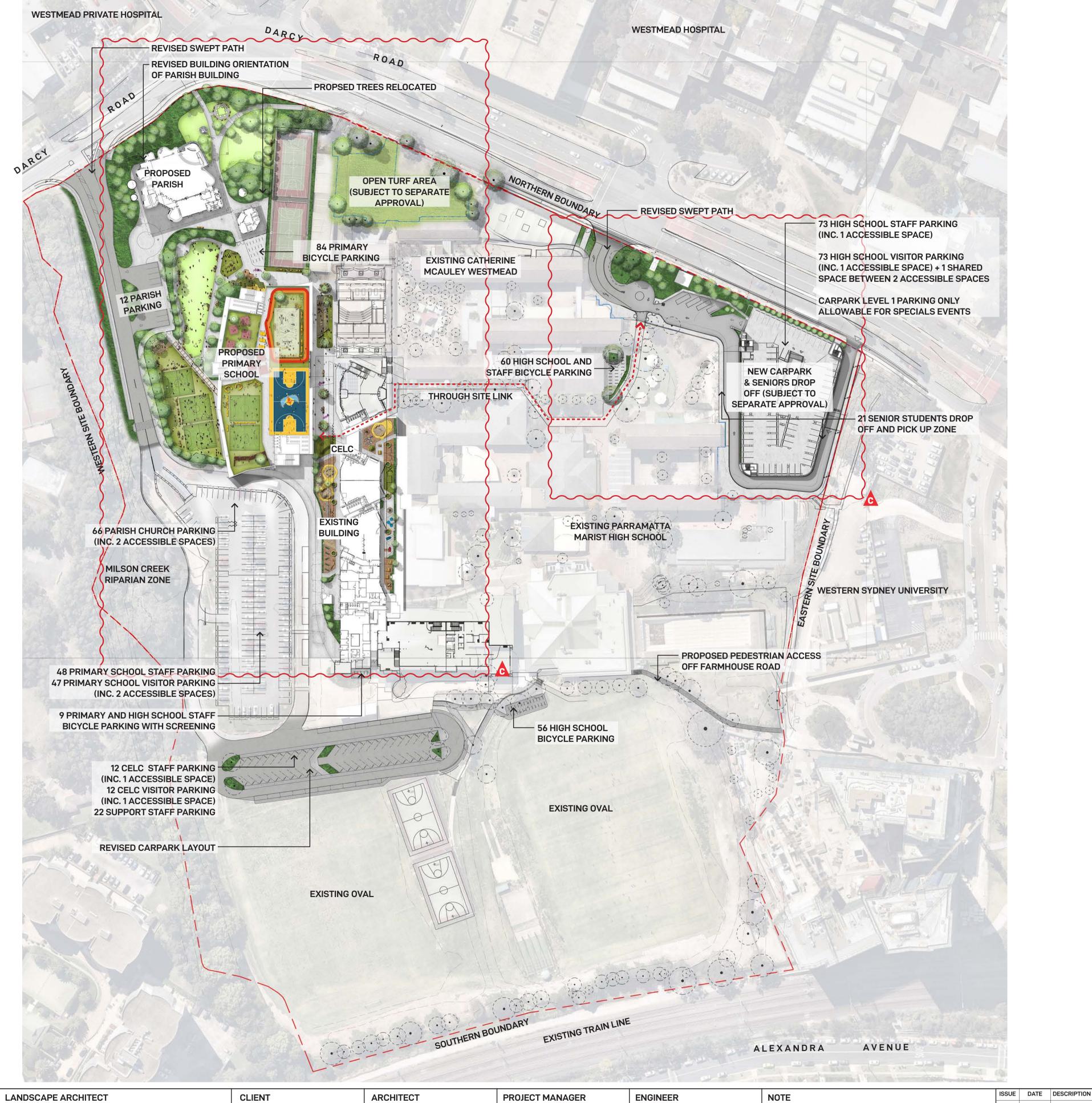
https://northrop.com.au/

PH. (02) 9241 4188

VERIFY ALL DIMENSIONS ON SITE BEFORE COMMENCING WORK. REPORT ALL DISCREPANCIES TO LANDSCAPE ARCHITECT PRIOR TO CONSTRUCTION. FIGURED DIMENSIONS TO BE TAKEN IN PREFERENCE TO SCALED DRAWINGS. ALL WORK IS TO CONFORM TO RELEVANT AUSTRALIAN STANDARDS AND OTHER CODES AS APPLICABLE. LOCATION OF UNDERGROUND SERVICES TO BE PROVEN ON SITE AND PROTECTED IF NECESSARY PRIOR TO CONSTRUCTION. DIAL BEFORE YOU DIG. PLANT SPECIES AND QUANTITIES SHOWN ARE INDICATIVE ONLY AND ARE SUBJECT TO CHANGE BASED ON FUTURE PROJECT REQUIREMENTS.

SSUE	DATE	DESCRIPTION	DRAWN	CHECKED	DRAWING TITLE	D/
А	4 Mar 20	FOR DEVELOPMENT APPLICATION	MC	RL		30
В	11 Jun 20	AMENDMENT FOR DEVELOPMENT APPLICATION	ML	RL		PF
С	30 May 22	AMENDMENT FOR DEVELOPMENT APPLICATION	МІ	RL		٧
					LANDOGADE GOVED GUEET	WI
					LANDSCAPE COVER SHEET	SC
						N

	DATE	JOB NUMBER	DRAWN	CHECKED	DRAWING NUMBER
	30-May-22	20190722	MI	RL	LA-001
	PROJECT				
_	WESTM WESTMEAD, N		THOLIC	COMMUN	NITY
•	SCALE				REV
	N/A				С
	ı				



GROUND INK
SUITE 201, 75 ARCHER ST. CHATSWOOD NSW 2067 PH. (02) 9411 3279

WWW.GROUNDINK.COM.AU ABN 55 163 025 456 ACN 163 025 456

© GROUND INK PTY LTD THIS DESIGN AND DRAWING IS PROTECTED BY COPYRIGHT.

DIOCESE of PARRAMATTA

12 VICTORIA RD, PARRAMATTA NSW 2150

PH. (02) 8838 3400

https://parracatholic.org/

ARCHITECT

ARCHITECT

ARCHITECT

ARCHITECT

LEVEL 1, 695-699 GEORGE STREET

HAYMARKET, NSW 2000

https://www.alleanza.com.au/

PH. (02) 8039 8822

214 / 40 YEO STREET
NEUTRAL BAY, NSW 2089

PH. (02) 8021 7667

https://winim.com.au/

NORTHROP

LEVEL 11, 345 GEORGE STREET

SYDNEY, NSW 2000

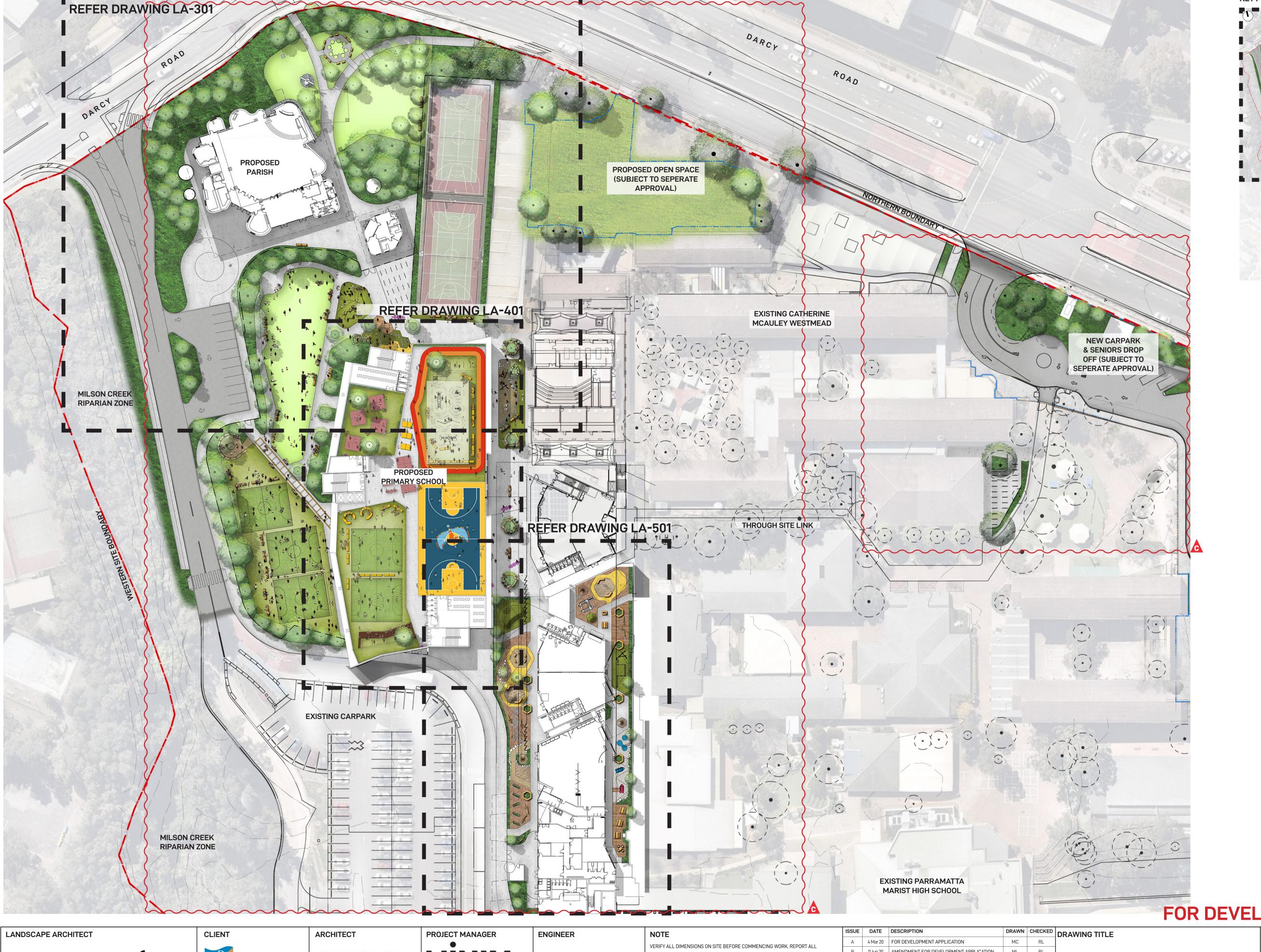
https://northrop.com.au/

PH. (02) 9241 4188

VERIFY ALL DIMENSIONS ON SITE BEFORE COMMENCING WORK. REPORT ALL DISCREPANCIES TO LANDSCAPE ARCHITECT PRIOR TO CONSTRUCTION. FIGURED DIMENSIONS TO BE TAKEN IN PREFERENCE TO SCALED DRAWINGS. ALL WORK IS TO CONFORM TO RELEVANT AUSTRALIAN STANDARDS AND OTHER CODES AS APPLICABLE. LOCATION OF UNDERGROUND SERVICES TO BE PROVEN ON SITE AND PROTECTED IF NECESSARY PRIOR TO CONSTRUCTION. DIAL BEFORE YOU DIG. PLANT SPECIES AND QUANTITIES SHOWN ARE INDICATIVE ONLY AND ARE SUBJECT TO CHANGE BASED ON FUTURE PROJECT REQUIREMENTS.

Ī	ISSUE	DATE	DESCRIPTION	DRAWN	CHECKED	DRAWING TITLE
ĺ	Α	4 Mar 20	FOR DEVELOPMENT APPLICATION	MC	RL	
ĺ	В	11 Jun 20	AMENDMENT FOR DEVELOPMENT APPLICATION	ML	RL	
ĺ	С	30 May 22	AMENDMENT FOR DEVELOPMENT APPLICATION	MI	RL	
						LANDSCAPE MASTERPLAN
I						

				<u> </u>	
	DATE	JOB NUMBE	R DRAWN	CHECKED	DRAWING NUMBER
	30-May-2	2 20190722	MI	RL	LA-101
	PROJECT				
N		MEAD CA D, NSW 2145	ATHOLI	С СОММ	UNITY
	SCALE	/ 1			REV
	1:1000	AI			С
	0 10 I I	20 30 I I	) 40M I		





GROUND INK

SUITE 201, 75 ARCHER ST, CHATSWOOD NSW 2067 PH. (02) 9411 3279 WWW.GROUNDINK.COM.AU ABN 55 163 025 456 ACN 163 025 456 © GROUND INK PTY LTD THIS DESIGN AND DRAWING IS PROTECTED BY COPYRIGHT.

12 VICTORIA RD, PARRAMATTA NSW 2150 PH. (02) 8838 3400 https://parracatholic.org/

LEVEL 1, 695-699 GEORGE STREET HAYMARKET, NSW 2000 PH. (02) 8039 8822 https://www.alleanza.com.au/

214 / 40 YEO STREET

NEUTRAL BAY, NSW 2089

https://winim.com.au/

PH. (02) 8021 7667

NORTHROP LEVEL 11, 345 GEORGE STREET

https://northrop.com.au/

SYDNEY, NSW 2000

PH. (02) 9241 4188

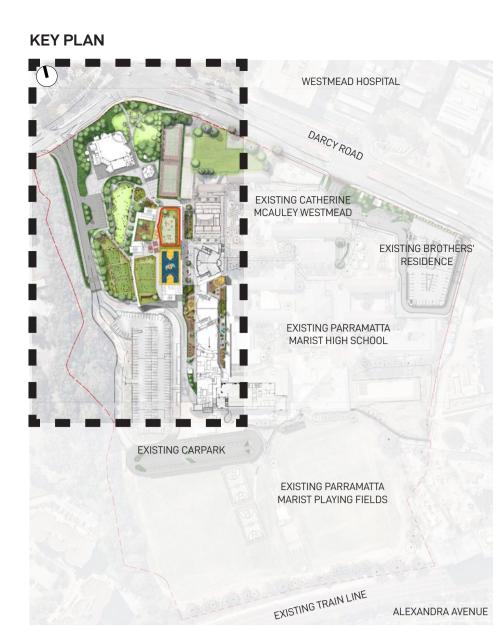
DISCREPANCIES TO LANDSCAPE ARCHITECT PRIOR TO CONSTRUCTION. FIGURED DIMENSIONS TO BE TAKEN IN PREFERENCE TO SCALED DRAWINGS. ALL WORK IS TO CONFORM TO RELEVANT AUSTRALIAN STANDARDS AND OTHER CODES AS APPLICABLE. LOCATION OF UNDERGROUND SERVICES TO BE PROVEN ON SITE AND PROTECTED IF NECESSARY PRIOR TO CONSTRUCTION. DIAL BEFORE YOU DIG. PLANT SPECIES AND QUANTITIES SHOWN ARE INDICATIVE ONLY AND ARE SUBJECT TO CHANGE BASED ON FUTURE PROJECT REQUIREMENTS.

10002	DAIL	DEGORII TION	DIVATOR	OHLORED	IDRA
А	4 Mar 20	FOR DEVELOPMENT APPLICATION	MC	RL	
В	11 Jun 20	AMENDMENT FOR DEVELOPMENT APPLICATION	ML	RL	
С	30 May 22	AMENDMENT FOR DEVELOPMENT APPLICATION	MI	RL	
					Ŀ
					]

**GENERAL ARRANGEMENT PLAN** 

.OPI	ME	N	TΑ	PPL	<b>ICATION</b>
DATE <b>30-May-22</b>	JOB NU <b>20190</b> 7		DRAWN <b>MI</b>	CHECKED <b>RL</b>	DRAWING NUMBER <b>LA-102</b>
PROJECT					
WESTN WESTMEAD,			THOLIC	COMMUI	NITY
SCALE	١.1				REV
1:500 / 4	λI				C
0 5 I I	10 I	15 I	20M 		





#### **LEGEND**

EXISTING TREE TO BE RETAINED

EXISTING TREE TO BE REMOVED

#### EXISTING TREE SCHEDULE

ID	DESCRIPTION	EXISTING HEIGHT	PROPOSED ACTION				
158	MELALEUCA BRACTEATA (BLACK TEA TREE)	9m	RETAIN				
159	MELALEUCA BRACTEATA (BLACK TEA TREE)	9m	RETAIN				
160	MELALEUCA BRACTEATA (BLACK TEA TREE)	9m	RETAIN				
161	CALLISTEMON VIMINALIS (WEEPING BOTTLEBRUSH)	4m	RETAIN				
162	QUERCUS PALUSTRIS (PIN OAK)	9m	REMOVE				
163	QUERCUS PALUSTRIS (PIN OAK)	2m	REMOVE				
164	QUERCUS PALUSTRIS (PIN OAK)	9m	REMOVE				
165	QUERCUS PALUSTRIS (PIN OAK)	11m	REMOVE				
166	QUERCUS PALUSTRIS (PIN OAK)	11m	REMOVE				
167	QUERCUS PALUSTRIS (PIN OAK)	9m	REMOVE				
193	CASUARINA GLAUCA (SWAMP SHE OAK)	10m	REMOVE				
194	CORYMBIA MACULATA (SPOTTED GUM)	15m	REMOVE				
195	CORYMBIA MACULATA (SPOTTED GUM)	9m	REMOVE				
196	CASUARINA CUNNINGHAMIANA (RIVER SHE OAK)	10m	REMOVE				
197	CORYMBIA MACULATA (SPOTTED GUM)	8m	REMOVE				
198	CORYMBIA MACULATA (SPOTTED GUM)	15m	REMOVE				
199	JACARANDA MIMOSIFOLIA (JACARANDA)	6m	REMOVE				
200	CORYMBIA MACULATA (SPOTTED GUM)	15m	REMOVE				
201	CORYMBIA MACULATA (SPOTTED GUM)	15m	REMOVE				
202	EUCALYPTUS MICROCORYS (TALLOWWOOD)	15m	REMOVE				
203	EUCALYPTUS MICROCORYS (TALLOWWOOD)	15m	REMOVE				
204	EUCALYPTUS MICROCORYS (TALLOWWOOD)	13m	REMOVE				
205	EUCALYPTUS MICROCORYS (TALLOWWOOD)	12m	REMOVE				
206	EUCALYPTUS MICROCORYS (TALLOWWOOD)	13m	REMOVE				
207	EUCALYPTUS MICROCORYS (TALLOWWOOD)	17m	REMOVE				
208	EUCALYPTUS MICROCORYS (TALLOWWOOD)	17m	REMOVE				
209	EUCALYPTUS MICROCORYS (TALLOWWOOD)	15m	REMOVE				
210	EUCALYPTUS SIDEROXYLON (RED IRONBARK)	17m	REMOVE				
211	EUCALYPTUS MICROCORYS (TALLOWWOOD)	10m	REMOVE				
212	CORYMBIA MACULATA (SPOTTED GUM)	19m	REMOVE				
213	EUCALYPTUS MICROCORYS (TALLOWWOOD)	18m	REMOVE				
214	CORYMBIA MACULATA (SPOTTED GUM)	18m	RETAIN				
215	EUCALYPTUS MICROCORYS (TALLOWWOOD)	16m	RETAIN				
216	EUCALYPTUS MICROCORYS (TALLOWWOOD)	15m	RETAIN				
* EXISTING TREE HEIGHTS AND SPECIES SOURCED FROM TREE IQ ARBORIST REPORT DATED JAN 2020							

SUITE 201, 75 ARCHER ST, CHATSWOOD NSW 2067 PH. (02) 9411 3279

© GROUND INK PTY LTD THIS DESIGN AND DRAWING IS PROTECTED BY COPYRIGHT.

WWW.GROUNDINK.COM.AU ABN 55 163 025 456 ACN 163 025 456

PH. (02) 8838 3400 https://parracatholic.org/

LEVEL 1, 695-699 GEORGE STREET

https://www.alleanza.com.au/

HAYMARKET, NSW 2000

PH. (02) 8039 8822

214 / 40 YEO STREET

NEUTRAL BAY, NSW 2089

https://winim.com.au/

PH. (02) 8021 7667

NORTHROP

VERIFY ALL DIMENSIONS ON SITE BEFORE COMMENCING WORK. REPORT ALL DISCREPANCIES TO LANDSCAPE ARCHITECT PRIOR TO CONSTRUCTION. FIGURED DIMENSIONS TO BE TAKEN IN PREFERENCE TO SCALED DRAWINGS. ALL WORK IS TO CONFORM TO RELEVANT AUSTRALIAN STANDARDS AND OTHER CODES AS APPLICABLE. LOCATION OF UNDERGROUND SERVICES TO BE PROVEN ON SITE AND PROTECTED IF NECESSARY PRIOR TO CONSTRUCTION. DIAL BEFORE YOU DIG. PLANT SPECIES AND QUANTITIES SHOWN ARE INDICATIVE ONLY AND ARE SUBJECT TO CHANGE BASED ON FUTURE PROJECT REQUIREMENTS.

ISSUE	DATE	DESCRIPTION	DRAWN	CHECKED	DRAWI
А	4 Mar 20	FOR DEVELOPMENT APPLICATION	MC	RL	
В	11 Jun 20	AMENDMENT FOR DEVELOPMENT APPLICATION	ML	RL	
С	30 May 22	AMENDMENT FOR DEVELOPMENT APPLICATION	MI	RL	

**EXISTING TREE PLAN** 

FOR DEVEL	.OPI	MEN.	TA	PPLI	CATION
	DATE <b>30-May-22</b>	JOB NUMBER <b>20190722</b>	DRAWN <b>MI</b>	CHECKED <b>RL</b>	DRAWING NUMBER <b>LA-201</b>
	PROJECT WESTM	NORTH NORTH			
TREE PLAN	SCALE 1:500 / A				REV C
	0 4 I I	8 12 16 I I I	20m 		

GROUND INK


12 VICTORIA RD, PARRAMATTA NSW 2150

LEVEL 11, 345 GEORGE STREET SYDNEY, NSW 2000 PH. (02) 9241 4188 https://northrop.com.au/





© GROUND INK PTY LTD THIS DESIGN AND DRAWING IS PROTECTED BY COPYRIGHT.



https://parracatholic.org/



PH. (02) 8039 8822

https://www.alleanza.com.au/

214 / 40 YEO STREET
NEUTRAL BAY, NSW 2089
PH. (02) 8021 7667

https://winim.com.au/

NORTHROP

LEVEL 11, 345 GEORGE STREET


SYDNEY, NSW 2000

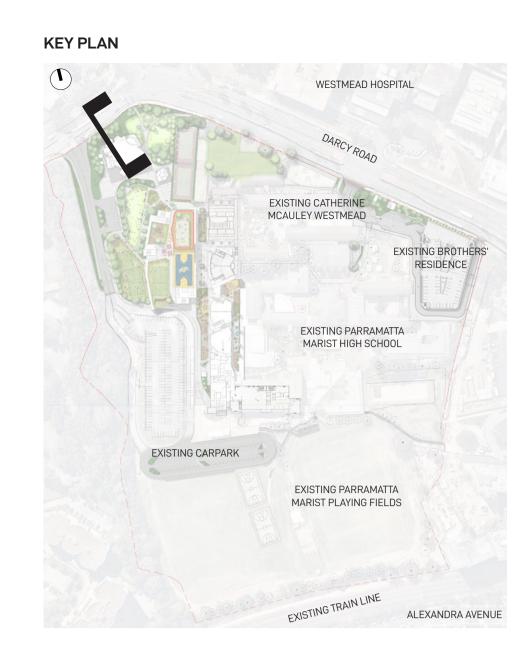
https://northrop.com.au/

PH. (02) 9241 4188

VERIFY ALL DIMENSIONS ON SITE BEFORE COMMENCING WORK. REPORT ALL DISCREPANCIES TO LANDSCAPE ARCHITECT PRIOR TO CONSTRUCTION. FIGURED DIMENSIONS TO BE TAKEN IN PREFERENCE TO SCALED DRAWINGS. ALL WORK IS TO CONFORM TO RELEVANT AUSTRALIAN STANDARDS AND OTHER CODES AS APPLICABLE. LOCATION OF UNDERGROUND SERVICES TO BE PROVEN ON SITE AND PROTECTED IF NECESSARY PRIOR TO CONSTRUCTION. DIAL BEFORE YOU DIG. PLANT SPECIES AND QUANTITIES SHOWN ARE INDICATIVE ONLY AND ARE SUBJECT TO CHANGE BASED ON FUTURE PROJECT REQUIREMENTS.

IOOOL	DAIL	DESCRIPTION	DIVATOR	OHLOKED	DRAWING TITLE
А	4 Mar 20	FOR DEVELOPMENT APPLICATION	MC	RL	
В	11 Jun 20	AMENDMENT FOR DEVELOPMENT APPLICATION	ML	RL	
С	30 May 22	AMENDMENT FOR DEVELOPMENT APPLICATION	MI	RL	
					PARISH LANDSCAPE PLAN









© GROUND INK PTY LTD THIS DESIGN AND DRAWING IS PROTECTED BY COPYRIGHT.





PH. (02) 8039 8822

https://www.alleanza.com.au/



https://winim.com.au/



SYDNEY, NSW 2000

PH. (02) 9241 4188

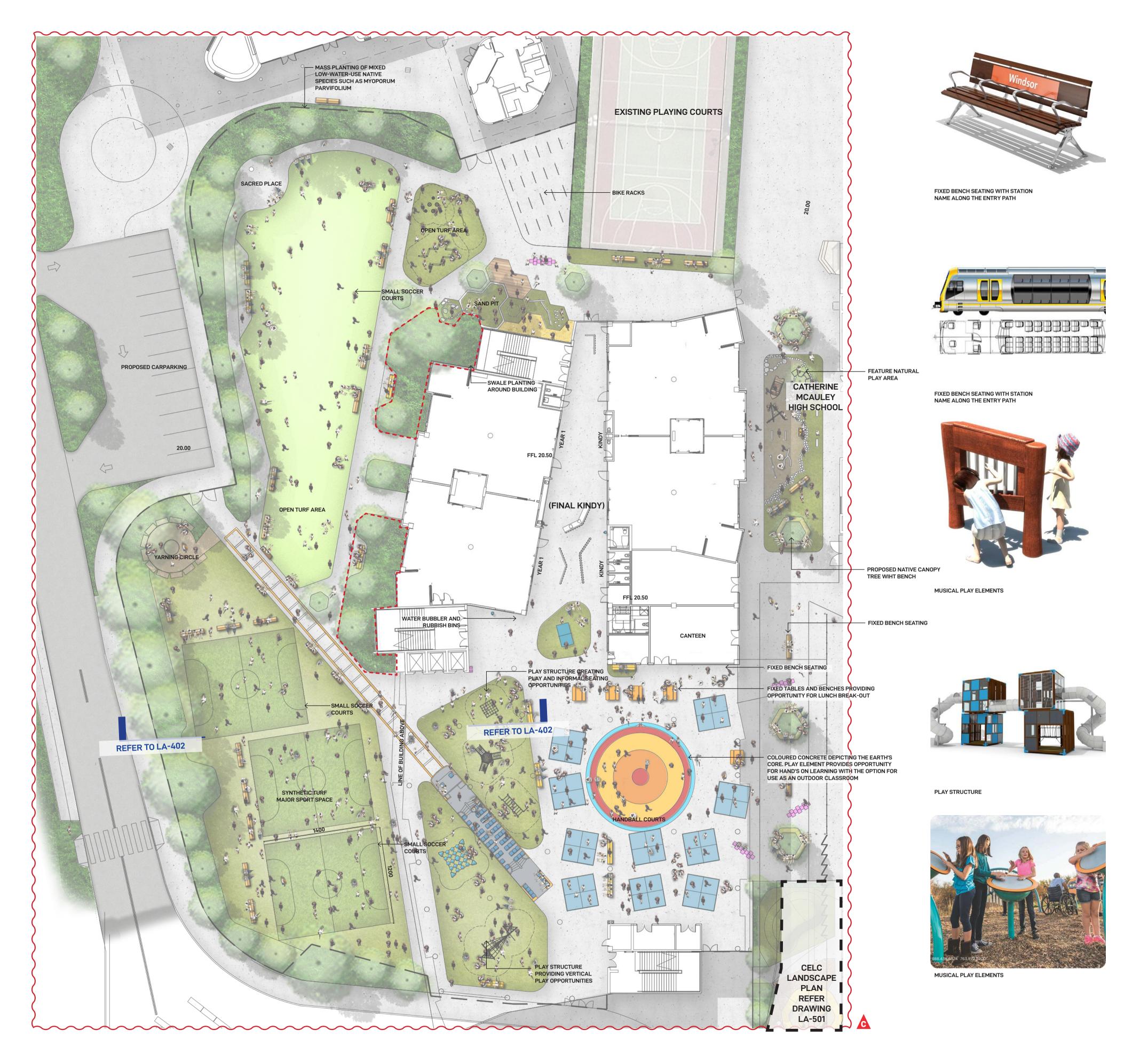
https://northrop.com.au/

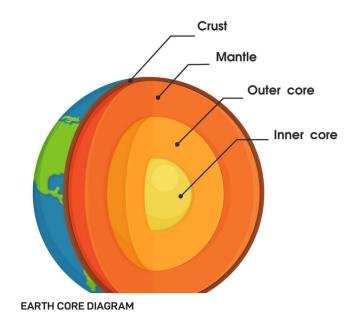
NOTE
VERIFY ALL DIMENSIONS ON SITE BEFORE COMMENCING WORK. REPORT ALL
DISCREPANCIES TO LANDSCAPE ARCHITECT PRIOR TO CONSTRUCTION. FIGURED
DIMENSIONS TO BE TAKEN IN PREFERENCE TO SCALED DRAWINGS. ALL WORK
IS TO CONFORM TO RELEVANT AUSTRALIAN STANDARDS AND OTHER CODES AS
APPLICABLE. LOCATION OF UNDERGROUND SERVICES TO BE PROVEN ON SITE AND
PROTECTED IF NECESSARY PRIOR TO CONSTRUCTION. DIAL BEFORE YOU DIG. PLANT
SPECIES AND QUANTITIES SHOWN ARE INDICATIVE ONLY AND ARE SUBJECT TO
CHANGE BASED ON FUTURE PROJECT REQUIREMENTS.

RAWING TITLE	CHECKED	DRAWN	DESCRIPTION	DATE	ISSUE
	RL	MC	FOR DEVELOPMENT APPLICATION	4 Mar 20	Α
	RL	ML	FOR DEVELOPMENT APPLICATION	11 Jun 20	В
	RL	MI	FOR DEVELOPMENT APPLICATION	30 May 22	С
PARIS					

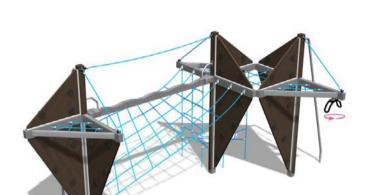
PARISH LANDSCAPE SECTION

.01		<u> </u>		<u> </u>		ICATION.
DATE <b>30-May-</b> :	-	IOB NUN		DRAWN <b>MI</b>	CHECKED <b>RL</b>	DRAWING NUMBER <b>LA-302</b>
PROJECT		2017072			NL .	NORTH
WESTMEA			CA	THOLI	С СОММІ	JNITY
SCALE						REV
1:100 /	A1					С
0 1	1 I	2 	3 	4m I		



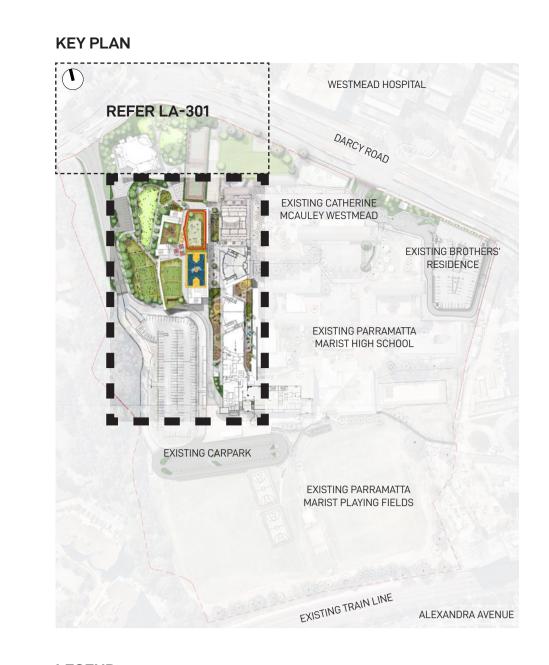












#### LEGEND

---- EXISTING CONTOUR LINE

SITE BOUNDARY LINE

PROPOSED SECURE LINE SCREENED WITH LANDSCAPING

PROPOSED SWALE PLANTING

EXISTING SPOT LEVEL

PROPOSED SPOT LEVEL

+ FFL FINISHED FLOOR LEVEL

PROPOSED TREE REFER TO INDICATIVE PLANT PALETTE ON DRAWING LA-601

PROPOSED NATURAL TURF AREA

MASS PLANTING CONSISTING OF MIXED SHRUBS, GRASSES AND GROUNDCOVERS REFER TO INDICATIVE PLANT PALETTE ON DRAWING LA-601 FOR FURTHER DETAILS

PROPOSED SYNTHETIC TURF PLAY AREA

INDICATIVE HAND-BALL COURT

PROPOSED BENCH SEATING

TABLE AND CHAIRS

# FOR DEVELOPMENT APPLICATION

LANDSCAPE ARCHITECT GROUND INK SUITE 201, 75 ARCHER ST, CHATSWOOD NSW 2067 PH. (02) 9411 3279 WWW.GROUNDINK.COM.AU ABN 55 163 025 456 ACN 163 025 456 https://parracatholic.org/

© GROUND INK PTY LTD THIS DESIGN AND DRAWING IS PROTECTED BY COPYRIGHT.





PH. (02) 8039 8822

https://www.alleanza.com.au/

PROJECT MANAGER 214 / 40 YEO STREET NEUTRAL BAY, NSW 2089

PH. (02) 8021 7667

https://winim.com.au/



SYDNEY, NSW 2000

https://northrop.com.au/

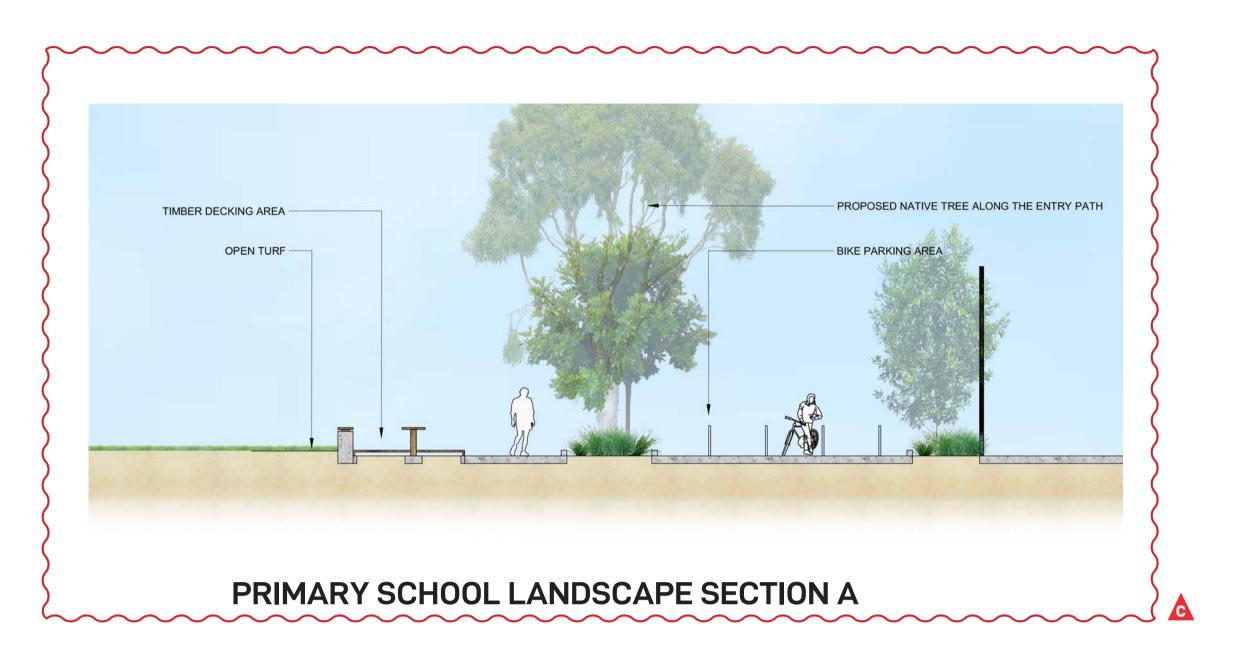
PH. (02) 9241 4188

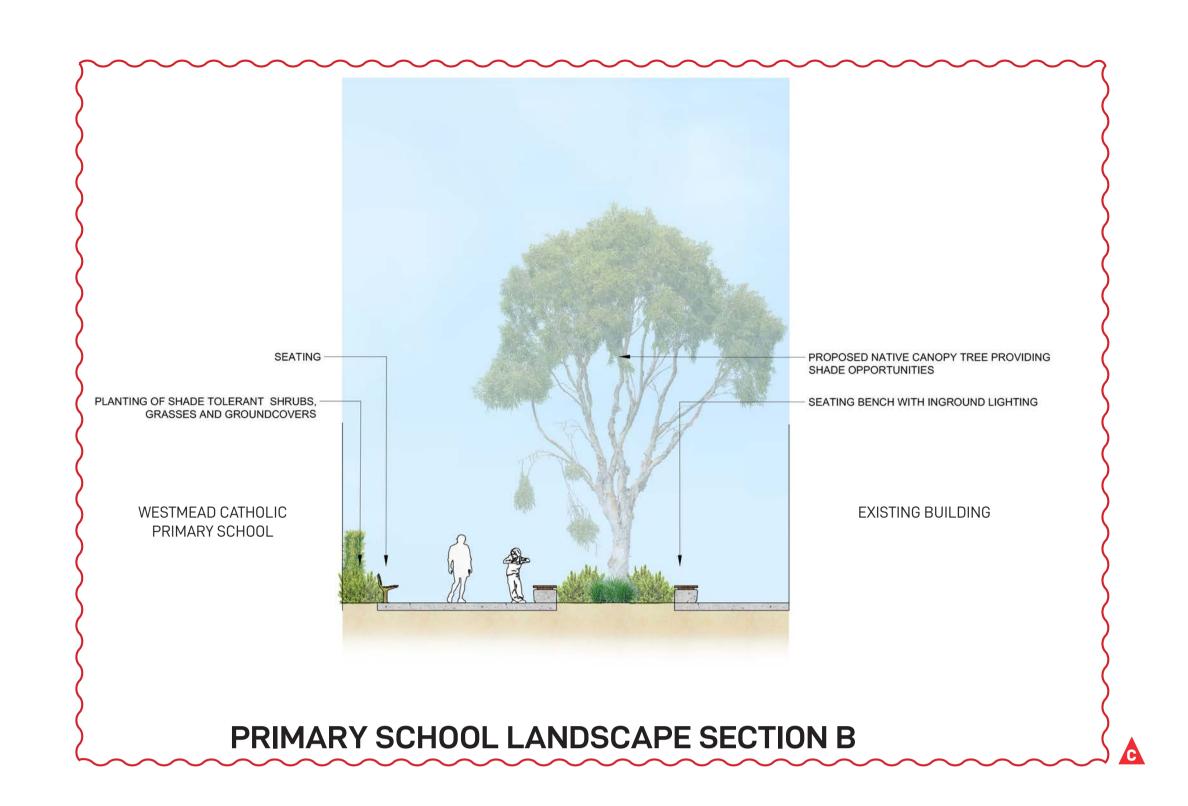
NOTE VERIFY ALL DIMENSIONS ON SITE BEFORE COMMENCING WORK. REPORT ALL DISCREPANCIES TO LANDSCAPE ARCHITECT PRIOR TO CONSTRUCTION. FIGURED DIMENSIONS TO BE TAKEN IN PREFERENCE TO SCALED DRAWINGS. ALL WORK IS TO CONFORM TO RELEVANT AUSTRALIAN STANDARDS AND OTHER CODES AS APPLICABLE. LOCATION OF UNDERGROUND SERVICES TO BE PROVEN ON SITE AND PROTECTED IF NECESSARY PRIOR TO CONSTRUCTION. DIAL BEFORE YOU DIG. PLANT SPECIES AND QUANTITIES SHOWN ARE INDICATIVE ONLY AND ARE SUBJECT TO CHANGE BASED ON FUTURE PROJECT REQUIREMENTS.

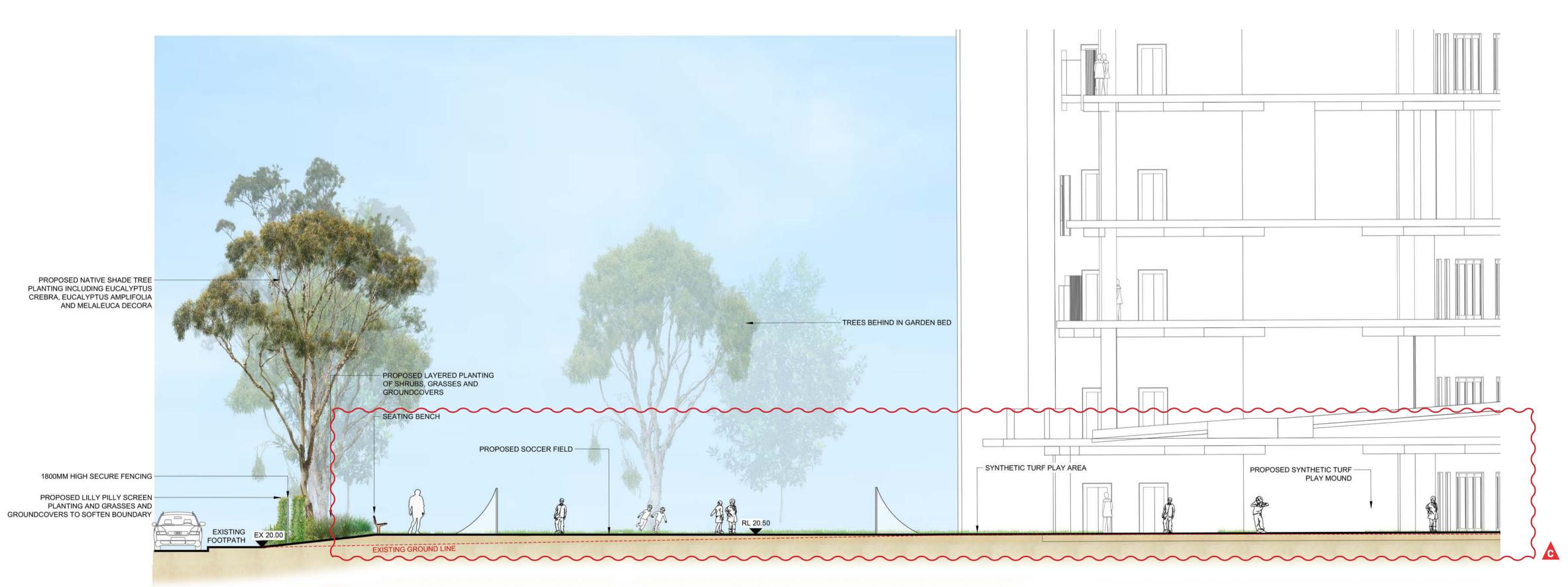
DRAWING TITLE	CHECKED	DRAWN	DESCRIPTION	SSUE
	RL	MC	FOR DEVELOPMENT APPLICATION	Α
	RL	ML	AMENDMENT FOR DEVELOPMENT APPLICATION	В
PRII	RL	MI	AMENDMENT FOR DEVELOPMENT APPLICATION	С
LANI				
GF				
A         4 Mar 20         FOR DEVELOPMENT APPLICATION         MC         RL           B         11 Jun 20         AMENDMENT FOR DEVELOPMENT APPLICATION         ML         RL	A 4 Mar 20 FOR DEVELOPMENT APPLICATION MC B 11 Jun 20 AMENDMENT FOR DEVELOPMENT APPLICATION ML	A 4 Mar 20 FOR DEVELOPMENT APPLICATION  B 11 Jun 20 AMENDMENT FOR DEVELOPMENT APPLICATION	A 4 Mar 20 B 11 Jun 20	

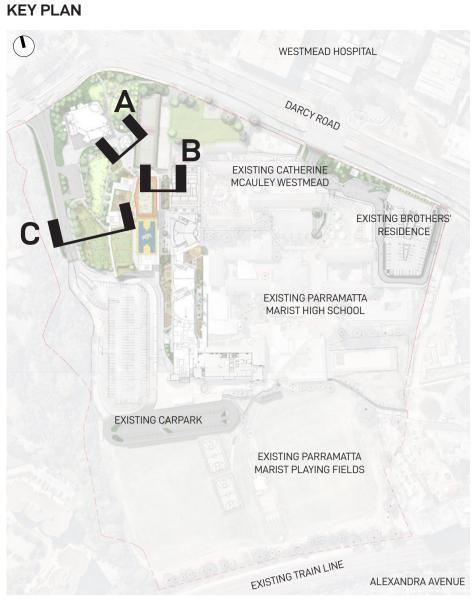
PRIMARY SCHOOL LANDSCAPE PLAN -**GROUND LEVEL** 

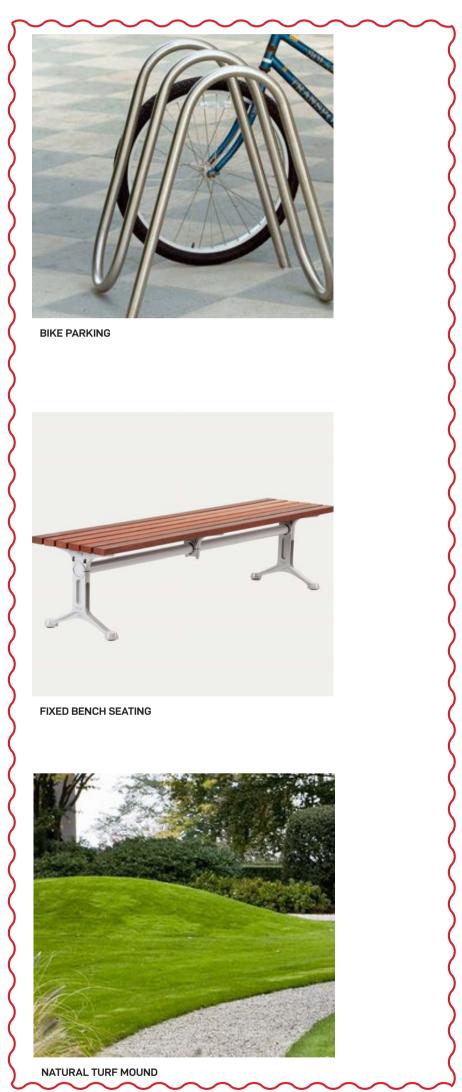
DATE <b>30-M</b>	ay-22		B NUMBER <b>190722</b>	DRAWN <b>MI</b>	CHECKED <b>RL</b>	DRAWING NUMBER <b>LA-401</b>
PROJE	СТ					NORTH
<b>* * L</b>	. 🔾 1 1	*IL/	TO CA		COMMUN	111 /
WEST	MEAD,	NSW :	2145			
SCALI			2145			REV C











### PRIMARY SCHOOL LANDSCAPE SECTION C



© GROUND INK PTY LTD THIS DESIGN AND DRAWING IS PROTECTED BY COPYRIGHT.







ENGINEER	NOTE
	VERIFY ALL D
NODELLOGO	DISCREPANC
NORTHROP	DIMENSIONS
The state of the s	IS TO CONFO
	APPLICABLE
LEVEL 11, 345 GEORGE STREET	PROTECTED I
SYDNEY, NSW 2000	SPECIES AND

PH. (02) 9241 4188

https://northrop.com.au/

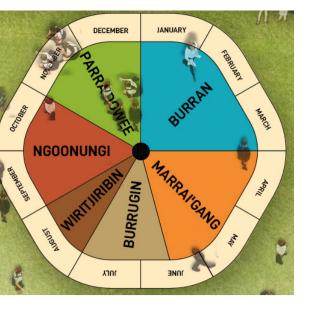
NOTE
VERIFY ALL DIMENSIONS ON SITE BEFORE COMMENCING WORK. REPORT ALL
DISCREPANCIES TO LANDSCAPE ARCHITECT PRIOR TO CONSTRUCTION. FIGURED
DIMENSIONS TO BE TAKEN IN PREFERENCE TO SCALED DRAWINGS. ALL WORK
IS TO CONFORM TO RELEVANT AUSTRALIAN STANDARDS AND OTHER CODES AS
APPLICABLE. LOCATION OF UNDERGROUND SERVICES TO BE PROVEN ON SITE AND
${\tt PROTECTED} \ {\tt IF} \ {\tt NECESSARY} \ {\tt PRIOR} \ {\tt TO} \ {\tt CONSTRUCTION}. \ {\tt DIAL} \ {\tt BEFORE} \ {\tt YOU} \ {\tt DIG}. \ {\tt PLANT}$
SPECIES AND QUANTITIES SHOWN ARE INDICATIVE ONLY AND ARE SUBJECT TO
CHANGE BASED ON FUTURE PROJECT REQUIREMENTS.

Ε	DATE	DESCRIPTION	DRAWN	CHECKED	DRAWING TITLE
	4 Mar 20	FOR DEVELOPMENT APPLICATION	MC	RL	
	11 Jun 20	AMENDMENT FOR DEVELOPMENT APPLICATION	ML	RL	
	30 May 22	AMENDMENT FOR DEVELOPMENT APPLICATION	MI	RL	
					PRI
					LAND
					LAND

	PROJECT
PRIMARY SCHOOL	WESTMEA WESTMEAD, NSW 214
LANDSCAPE SECTIONS	SCALE 1:100 / <b>Δ</b> 1

FOR DEVEL	.OPN	MEN.	TA	PPLI	CATION
	DATE <b>30-May-22</b>	JOB NUMBER <b>20190722</b>	DRAWN <b>MI</b>	CHECKED <b>RL</b>	DRAWING NUMBER <b>LA-402</b>
'SCHOOL	PROJECT  WESTM  WESTMEAD, N	_	THOLIC	COMMUN	NORTH NORTH
E SECTIONS	SCALE 1:100 / A	1 2 3 1 1	4m 		REV C





INDIGENOUS D'HAWARAL CALENDAR OF THE 6 SEASONS




FIXED BENCH SEATING AROUND COLUMN



PLANTER BOX



FIXED BENCH SEATING





PROPOSED TV LOCATION

**KEY PLAN** 

WESTMEAD HOSPITAL

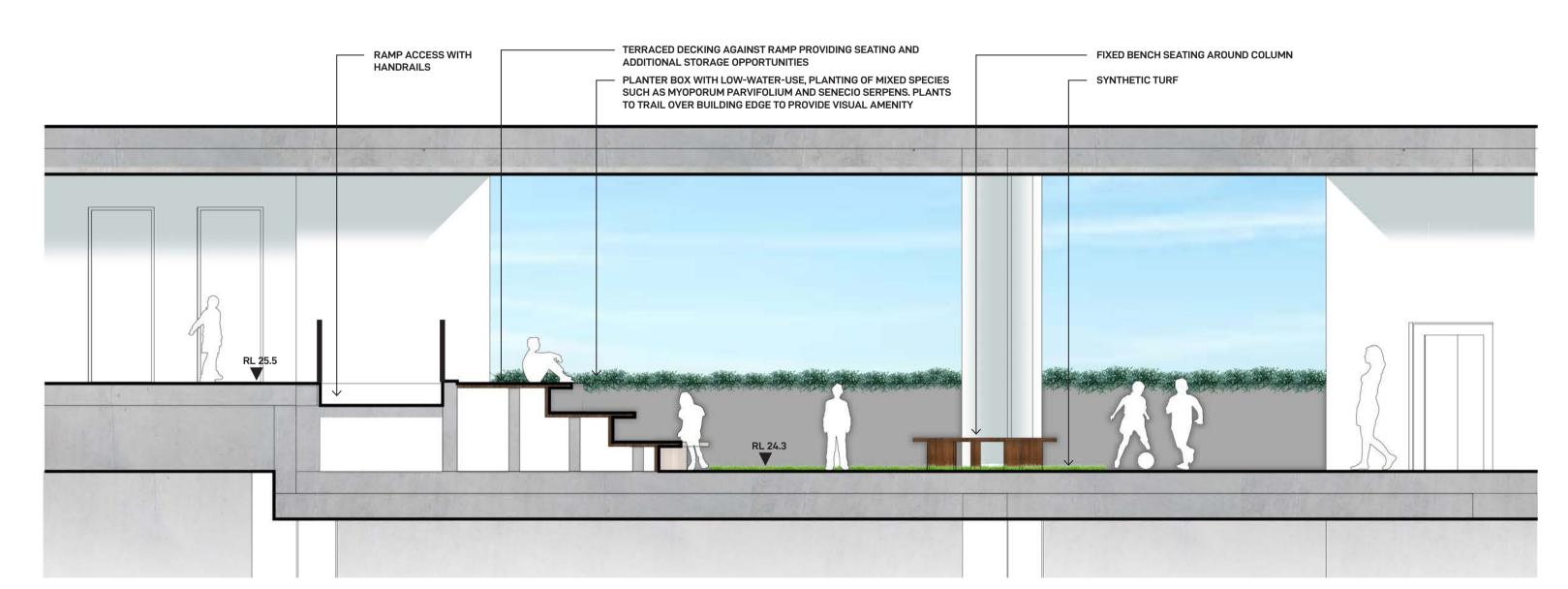
EXISTING BROTHERS'

ALEXANDRA AVENUE

EXISTING CATHERINE MCAULEY WESTMEAD

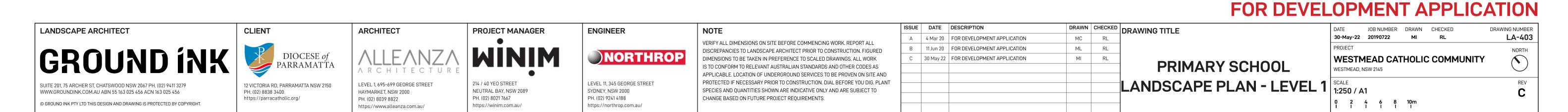
EXISTING PARRAMATTA MARIST HIGH SCHOOL

EXISTING PARRAMATTA MARIST PLAYING FIELDS



PRIMARY SCHOOL LANDSCAPE PLAN - LEVEL 1

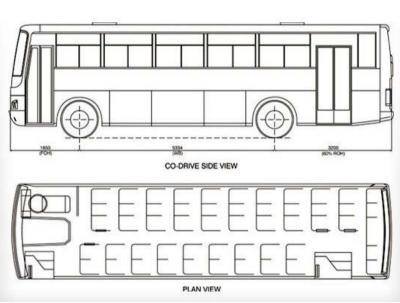
LANDSCAPE SECTION/ ELEVATION - 1:50







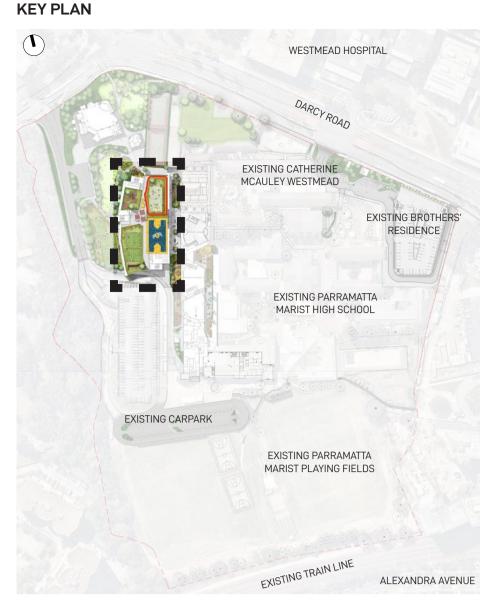
FIXED TABLES AND BENCHES




SYDNEY BUS SEATING LAYOUT



**COLUMN DESIGN** 





### PRIMARY SCHOOL LANDSCAPE PLAN - LEVEL 2

# FOR DEVELOPMENT APPLICATION











PH. (02) 9241 4188

https://northrop.com.au/

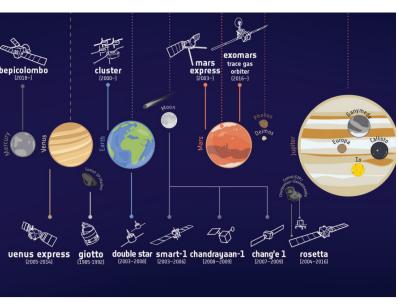
NOTE VERIFY ALL DIMENSIONS ON SITE BEFORE COMMENCING WORK. REPORT ALL DISCREPANCIES TO LANDSCAPE ARCHITECT PRIOR TO CONSTRUCTION. FIGURED DIMENSIONS TO BE TAKEN IN PREFERENCE TO SCALED DRAWINGS. ALL WORK IS TO CONFORM TO RELEVANT AUSTRALIAN STANDARDS AND OTHER CODES AS APPLICABLE. LOCATION OF UNDERGROUND SERVICES TO BE PROVEN ON SITE AND PROTECTED IF NECESSARY PRIOR TO CONSTRUCTION. DIAL BEFORE YOU DIG. PLANT SPECIES AND QUANTITIES SHOWN ARE INDICATIVE ONLY AND ARE SUBJECT TO CHANGE BASED ON FUTURE PROJECT REQUIREMENTS.

	ISSUE	DATE	DESCRIPTION	DRAWN	CHECKED	DRAWING TITLE
	А	4 Mar 20	FOR DEVELOPMENT APPLICATION	MC	RL	
	В	11 Jun 20	FOR DEVELOPMENT APPLICATION	ML	RL	
	С	30 May 22	FOR DEVELOPMENT APPLICATION	MI	RL	
						PRIM
т						ANIDOOA
						LANDSCA

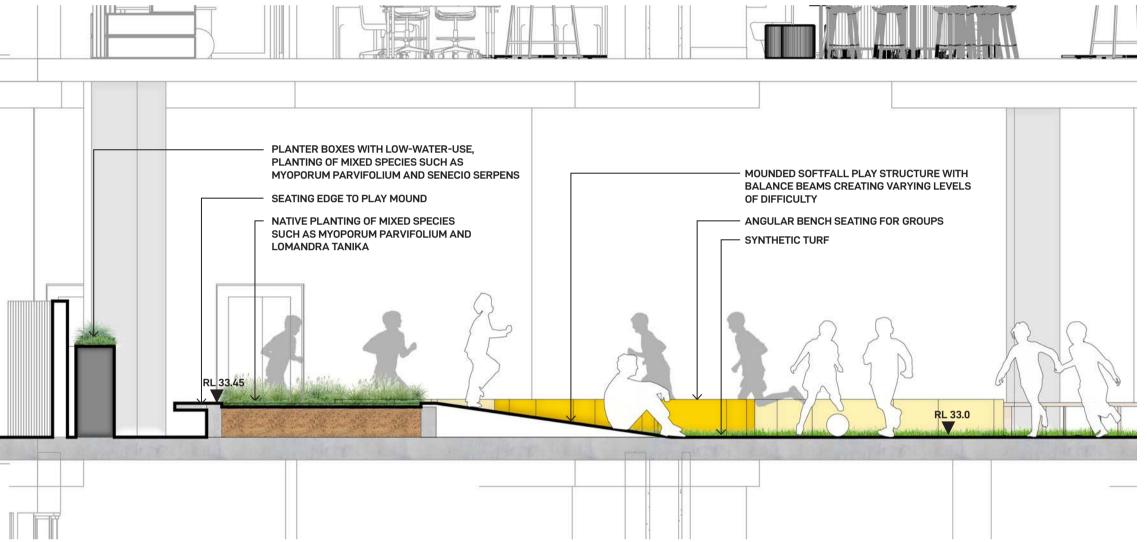
PRIMARY SCHOOL LANDSCAPE PLAN - LEVEL 2 SCALE 1:250 / A1

JOB NUMBER DRAWN CHECKED 30-May-22 20190722 MI RL LA-404 WESTMEAD CATHOLIC COMMUNITY WESTMEAD, NSW 2145 REV 0 2 4 6 8 10m I I I I I





SOLAR SYSTEM LINE MARK



LANDSCAPE SECTION/ ELEVATION 1 - 1:50

ISSUE DATE DESCRIPTION

WESTMEAD HOSPITAL

DARCY ROAD

EXISTING CATHERINE MCAULEY WESTMEAD

EXISTING PARRAMATTA MARIST HIGH SCHOOL

EXISTING PARRAMATTA MARIST PLAYING FIELDS

EXISTING FIRAIN LINE

EXISTING TRAIN LINE

ALEXANDRA AVENUE

 LEGEND

 + RL
 PROPOSED SPOT LEVEL

 + FFL
 FINISHED FLOOR LEVEL


 PROPOSED SYNTHETIC TURF PLAY AREA

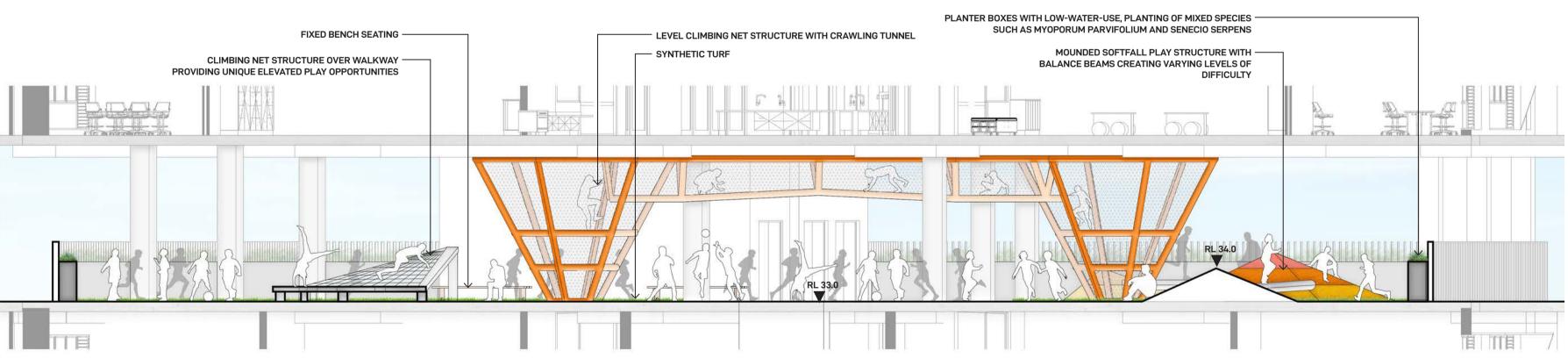
 INDICATIVE HAND-BALL COURT

 PROPOSED SEATING ELEMENT

 PROPOSED BENCH SEATING

 PROPOSED BENCH SEATING AROUND COLUMN






PRIMARY SCHOOL LANDSCAPE PLAN - LEVEL 3

LANDSCAPE SECTION/ ELEVATION 2 - 1:100

# FOR DEVELOPMENT APPLICATION









ENGINEER
NORTHROP
LEVEL 11, 345 GEORGE STREET

SYDNEY, NSW 2000

https://northrop.com.au/

PH. (02) 9241 4188

NOTE
VERIFY ALL DIMENSIONS ON SITE BEFORE COMMENCING WORK. REPORT ALL
DISCREPANCIES TO LANDSCAPE ARCHITECT PRIOR TO CONSTRUCTION. FIGURED
DIMENSIONS TO BE TAKEN IN PREFERENCE TO SCALED DRAWINGS. ALL WORK
IS TO CONFORM TO RELEVANT AUSTRALIAN STANDARDS AND OTHER CODES AS
APPLICABLE. LOCATION OF UNDERGROUND SERVICES TO BE PROVEN ON SITE AND
PROTECTED IF NECESSARY PRIOR TO CONSTRUCTION. DIAL BEFORE YOU DIG. PLANT
SPECIES AND QUANTITIES SHOWN ARE INDICATIVE ONLY AND ARE SUBJECT TO
CHANGE BASED ON FUTURE PROJECT REQUIREMENTS.

А	4 Mar 20	FOR DEVELOPMENT APPLICATION	MC	RL	
В	11 Jun 20	FOR DEVELOPMENT APPLICATION	ML	RL	
С	30 May 22	FOR DEVELOPMENT APPLICATION	MI	RL	
					PRIMARY SCHOOL
					ANDOGADE DI ANI I EVEL O
					LANDSCAPE PLAN - LEVEL 3

DRAWING TITLE

DATE <b>30-May-22</b>	JOB NUMBE 20190722	R DRAWN <b>MI</b>	CHECKED <b>RL</b>	DRAWING NUMBER <b>LA-405</b>
PROJECT				NORTH
WESTM WESTMEAD, N		ATHOLI	C COMMUNI	ITY 🕥
SCALE				REV
1:250 / A	.1			С
0 2 I I	4 6 8	3 10m I I		

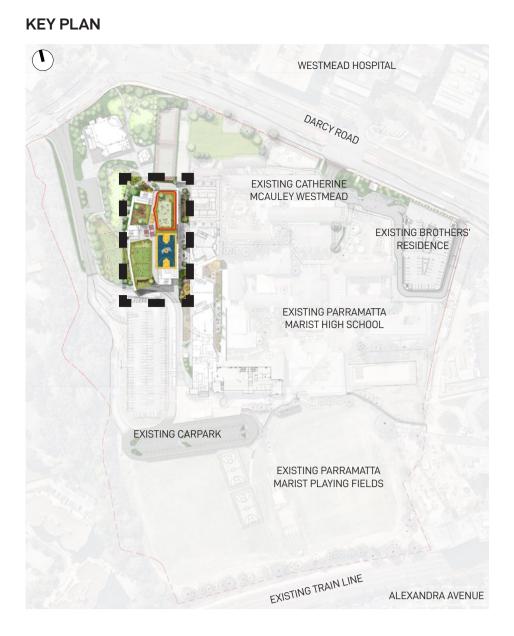


SYNTHETIC TURF
FIXED BENCH SEATING

PROPOSED PLANTER BOX WITH LOW-WATER-USE,
NATIVE PLANTING OF MIXED SPECIES SUCH AS
MYOPORUM PARVIPOLIUM AND CASUARINA GLAUA AS
PLANTS TO TRAIL OVER BUILDING EDGE TO PROVIDE
VISUAL AMENITY

RL 38.0

**LANDSCAPE SECTION 1:50** 






### PRIMARY SCHOOL LANDSCAPE PLAN - LEVEL 4

# FOR DEVELOPMENT APPLICATION









ENGINEER

VE
DI
DI
IS

LEVEL 11, 345 GEORGE STREET
SYDNEY, NSW 2000

SF

PH. (02) 9241 4188

https://northrop.com.au/

VERIFY ALL DIMENSIONS ON SITE BEFORE COMMENCING WORK. REPORT ALL DISCREPANCIES TO LANDSCAPE ARCHITECT PRIOR TO CONSTRUCTION. FIGURED DIMENSIONS TO BE TAKEN IN PREFERENCE TO SCALED DRAWINGS. ALL WORK IS TO CONFORM TO RELEVANT AUSTRALIAN STANDARDS AND OTHER CODES AS APPLICABLE. LOCATION OF UNDERGROUND SERVICES TO BE PROVEN ON SITE AND PROTECTED IF NECESSARY PRIOR TO CONSTRUCTION. DIAL BEFORE YOU DIG. PLANT SPECIES AND QUANTITIES SHOWN ARE INDICATIVE ONLY AND ARE SUBJECT TO CHANGE BASED ON FUTURE PROJECT REQUIREMENTS.

PORT ALL	А	4 Mar 20	FOR DEVELOPMENT APPLICATION
ON. FIGURED	В	11 Jun 20	FOR DEVELOPMENT APPLICATION
ALL WORK	С	30 May 22	FOR DEVELOPMENT APPLICATION
R CODES AS			
N ON SITE AND			
YOU DIG. PLANT UBJECT TO			
OBJECT TO			
	I		

ISSUE DATE DESCRIPTION

PRIMARY SCHOOL

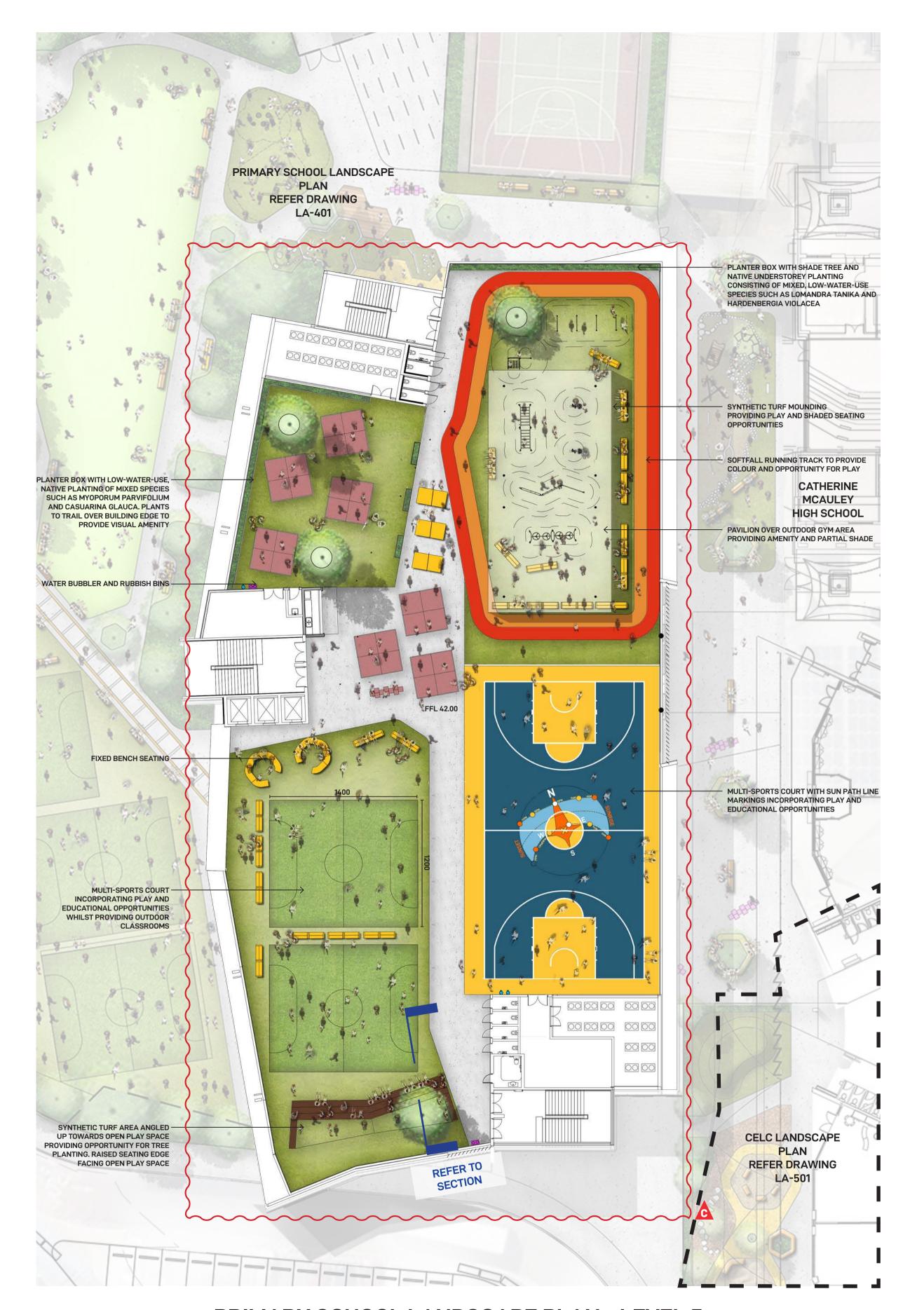
LANDSCAPE PLAN - LEVEL 4

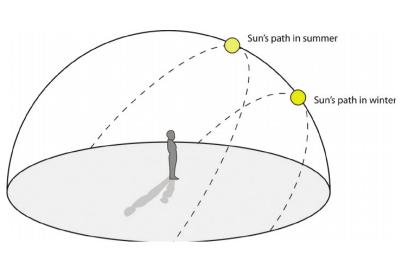
SCALE
1:250 / A1

DRAWING TITLE

ML

MI





SUN PATH DIAGRAM LINE MARK

EXERCISE TRACK ON ROOF

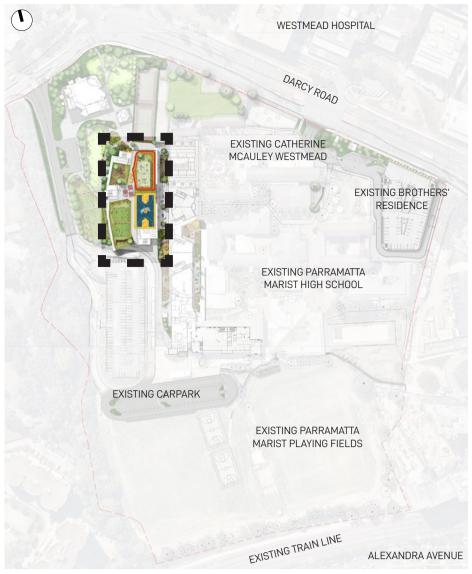


**COVERED WALKWAY** 





**KEY PLAN** 



#### LEGEND

- PROPOSED SPOT LEVEL
- + FFL FINISHED FLOOR LEVEL



PROPOSED TREE REFER TO INDICATIVE PLANT PALETTE ON DRAWING LA-601



PROPOSED SYNTHETIC TURF PLAY AREA



INDICATIVE HAND-BALL COURT



PROPOSED BENCH SEATING



DRAWING TITLE

### PRIMARY SCHOOL LANDSCAPE PLAN - LEVEL 5

### **LANDSCAPE SECTION 1:50**

# FOR DEVELOPMENT APPLICATION



© GROUND INK PTY LTD THIS DESIGN AND DRAWING IS PROTECTED BY COPYRIGHT.





https://www.alleanza.com.au/



https://winim.com.au/



SYDNEY, NSW 2000

https://northrop.com.au/

PH. (02) 9241 4188

NOTE VERIFY ALL DIMENSIONS ON SITE BEFORE COMMENCING WORK. REPORT ALL DISCREPANCIES TO LANDSCAPE ARCHITECT PRIOR TO CONSTRUCTION. FIGUR DIMENSIONS TO BE TAKEN IN PREFERENCE TO SCALED DRAWINGS. ALL WORK IS TO CONFORM TO RELEVANT AUSTRALIAN STANDARDS AND OTHER CODES A APPLICABLE. LOCATION OF UNDERGROUND SERVICES TO BE PROVEN ON SITE. PROTECTED IF NECESSARY PRIOR TO CONSTRUCTION. DIAL BEFORE YOU DIG. SPECIES AND QUANTITIES SHOWN ARE INDICATIVE ONLY AND ARE SUBJECT TO CHANGE BASED ON FUTURE PROJECT REQUIREMENTS.

.	Α	4 Mar 20	FOR DEVELOPMENT APPLICATION	MC	RL	
red	В	11 Jun 20	FOR DEVELOPMENT APPLICATION	ML	RL	
RK	С	30 May 22	FOR DEVELOPMENT APPLICATION	MI	RL	
AS						
E AND						
S. PLANT TO						LΑ
10						

ISSUE DATE DESCRIPTION

PRIMARY SCHOOL ANDSCAPE PLAN - LEVEL 5

DATE	JO	В NUM	BER	DRAWN	CHECKED	DRAWING NUMBER
30-May-22	20	19072	2	MI	RL	LA-407
PROJECT						NORTH
WESTI WESTMEAD,			CAT	HOLI	C COMMUNIT	Y
SCALE						REV
1:250 / /	Δ1					С
0 2 I I	4 1	6 1	8 I	10m 		



# **CELC LANDSCAPE SECTION 1:50**

# FOR DEVELOPMENT APPLICATION



© GROUND INK PTY LTD THIS DESIGN AND DRAWING IS PROTECTED BY COPYRIGHT.



**ARCHITECT** LEVEL 1, 695-699 GEORGE STREET NEUTRAL BAY, NSW 2089 HAYMARKET, NSW 2000

PH. (02) 8039 8822

https://www.alleanza.com.au/

PROJECT MANAGER

PH. (02) 8021 7667

https://winim.com.au/

ENGINEER NORTHROP

LEVEL 11, 345 GEORGE STREET

SYDNEY, NSW 2000

https://northrop.com.au/

PH. (02) 9241 4188

NOTE VERIFY ALL DIMENSIONS ON SITE BEFORE COMMENCING WORK. REPORT ALL DISCREPANCIES TO LANDSCAPE ARCHITECT PRIOR TO CONSTRUCTION. FIGURED DIMENSIONS TO BE TAKEN IN PREFERENCE TO SCALED DRAWINGS. ALL WORK IS TO CONFORM TO RELEVANT AUSTRALIAN STANDARDS AND OTHER CODES AS APPLICABLE. LOCATION OF UNDERGROUND SERVICES TO BE PROVEN ON SITE AND PROTECTED IF NECESSARY PRIOR TO CONSTRUCTION. DIAL BEFORE YOU DIG. PLANT SPECIES AND QUANTITIES SHOWN ARE INDICATIVE ONLY AND ARE SUBJECT TO CHANGE BASED ON FUTURE PROJECT REQUIREMENTS.

ISSUE	DATE	DESCRIPTION	DRAWN	CHECKED	DRAWING TITLE
А	4 Mar 20	FOR DEVELOPMENT APPLICATION	MC	RL	
В	11 Jun 20	AMENDMENT FOR DEVELOPMENT APPLICATION	ML	RL	
С	30 May 22	AMENDMENT FOR DEVELOPMENT APPLICATION	MI	RL	
					Al

**CELC LANDSCAPE PLAN** AND SECTION

DATE <b>30-May-22</b>	JOB NUMBER <b>20190722</b>	DRAWN <b>MI</b>	CHECKED <b>RL</b>	DRAWING NUMBER <b>LA-50</b> 1
PROJECT				NORTH
WESTN	1EAD CAT	THOLIC	COMMUN	ITY 🔨 🔪
WESTMEAD, N		THOLIC	COMMUN	ITY 🕥
WESTMEAD, N	NSW 2145	THOLIC	COMMUN	REV
WESTMEAD, N	NSW 2145	THOLIC	COMMUN	

WESTMEAD HOSPITAL

EXISTING BROTHERS'

ALEXANDRA AVENUE


EXISTING CATHERINE MCAULEY WESTMEAD


> EXISTING PARRAMATTA MARIST HIGH SCHOOL


EXISTING PARRAMATTA

MARIST PLAYING FIELDS

### **TREES**















#### **SHRUBS**







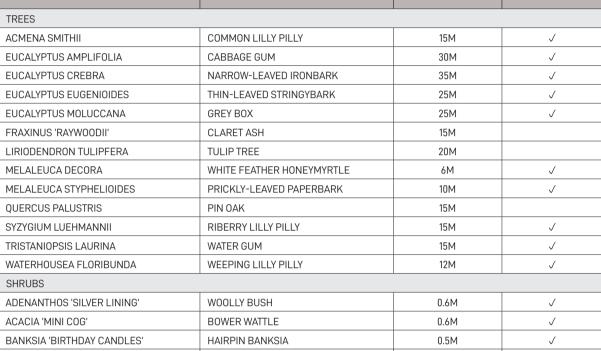








BOTANICAL NAME



COMMON NAME











		Marie Company ( Company ) ( Co	377 Code 100 100 100 100 100 100 100 100 100 10
		6,00	You de la company of the latest terms of the l
	SIN 1		
	1		

FRAXINUS RAYWOODII'	CLARET ASH	15M		200L	/
LIRIODENDRON TULIPFERA	TULIP TREE	20M		200L	3
MELALEUCA DECORA	WHITE FEATHER HONEYMYRTLE	6M	✓	75L	14
MELALEUCA STYPHELIOIDES	PRICKLY-LEAVED PAPERBARK	10M	✓	75L	18
QUERCUS PALUSTRIS	PIN OAK	15M		200L	14
SYZYGIUM LUEHMANNII	RIBERRY LILLY PILLY	15M	<b>√</b>	100L	7
TRISTANIOPSIS LAURINA	WATER GUM	15M	✓	100L	21
WATERHOUSEA FLORIBUNDA	WEEPING LILLY PILLY	12M	✓	200L	13
SHRUBS					
ADENANTHOS 'SILVER LINING'	WOOLLY BUSH	0.6M	✓	200mm	-
ACACIA 'MINI COG'	BOWER WATTLE	0.6M	✓	200mm	-
BANKSIA 'BIRTHDAY CANDLES'	HAIRPIN BANKSIA	0.5M	✓	200mm	-
CALLISTEMON 'BETTER JOHN'	BOTTLE BRUSH	1.2M	✓	300mm	-
CRASSULA 'BLUE BIRD'	JADE PLANT	0.6M		200mm	-
CRASSULA 'MAX COOK'	JADE PLANT	0.6M		200mm	-
DORYANTHES EXCELSA	GYMEA LILY	3M	✓	300mm	-
EREMOPHILA 'BLUE HORIZON'	TAR BUSH	0.4M	✓	200mm	-
GREVILLEA LONGIFOLIA	FERN-LEAF SPIDER FLOWER	1.5M	✓	300mm	-
OZOTHAMNUS DIOSMIFOLIUS	RICE FLOWER	0.8M	✓	200mm	-
RHAPHIOLEPIS 'ORIENTAL PEARL'	INDIAN HAWTHORN	1M		300mm	-
SYZYGIUM 'AUSSIE BOOMER'	LILLY PILLY	2.5M	✓	300mm	-
WESTRINGIA FRUTICOSA	COASTAL ROSEMARY	2M	✓	200mm	-
XANTHORRHOEA GLAUCA	GRASS TREE	1M	✓	300mm	-
GRASSES AND GROUNDCOVERS					
ANIGOZANTHOS 'AMBER VELVET'	KANGAROO PAW	0.5M	✓	200mm	-
ARTHROPODIUM 'TE PUNA'	NEW ZEALAND ROCK LILY	0.5M		200mm	-
CALLISTEMON 'RED ROVER'	BOTTLE BRUSH	0.4M	✓	200mm	-
CARPOBROTUS GLAUSESCENS	PIGFACE	TRAILING	✓	200mm	-
CASUARINA 'COUSIN IT'	COUSIN IT	0.3M	✓	200mm	-
CLEMATIS ARISTATA	OLD MAN'S BEARD	TRAILING	<b>√</b>	200mm	-
DIANELLA CAERULEA	BLUE FLAX LILY	1M	✓	200mm	-
DICHONDRA REPENS	KIDNEY WEED	TRAILING	✓	200mm	-
DIETES 'GRAND STAR'	WILD IRIS	0.6M		200mm	-
HARDENBERGIA VIOLACEA	NATIVE SARSAPARILLA	0.8M	✓	200mm	-
LIRIOPE 'JUST RIGHT'	LILY TURF	0.5M		200mm	-
LOMANDRA HYSTRIX	MAT RUSH	1M	✓	200mm	-
LOMANDRA LONGIFOLIA	BASKET RUSH	1M	✓	200mm	-
LOMANDRA 'TANIKA'	TANIKA	0.6M	✓	200mm	-
MENTHA SUAVEOLENS	APPLE MINT	0.3M		200mm	-
MYOPORUM PARVIFOLIUM	CREEPING BOOBIALLA	TRAILING	<b>√</b>	200mm	-
PENNISETUM 'NAFRAY'	DWARF FOUNTAIN GRASS	0.6M	<b>√</b>	200mm	-
ROSMARINUS PROSTRATUS	PROSTRATE ROSEMARY	0.6M		200mm	-
SENECIO SERPENS	BLUE CHALKSTICKS	TRAILING		200mm	-
STACHYS BYZANTINA	LAMBS EARS	0.3M		200mm	-













ISSUE DATE DESCRIPTION

A 4 Mar 20 FOR DEVELOPMENT APPLICATION

11 Jun 20 AMENDMENT FOR DEVELOPMENT APPLICATION

C 30 May 22 AMENDMENT FOR DEVELOPMENT APPLICATION



STAR JASMINE

NATIVE VIOLET

TRACHELOSPERMUM 'TRICOLOUR'

VIOLA HEDERACEA

DRAWING TITLE



200mm











# FOR DEVELOPMENT APPLICATION

TRAILING

LANDSCAPE ARCHITECT GROUND INK

CLIENT 12 VICTORIA RD, PARRAMATTA NSW 2150 PH. (02) 8838 3400

https://parracatholic.org/

**ARCHITECT** HAYMARKET, NSW 2000

PH. (02) 8039 8822

https://www.alleanza.com.au/

PROJECT MANAGER

ENGINEER NORTHROP LEVEL 11, 345 GEORGE STREET

SYDNEY, NSW 2000

https://northrop.com.au/

PH. (02) 9241 4188

NOTE VERIFY ALL DIMENSIONS ON SITE BEFORE COMMENCING WORK. REPORT ALL DISCREPANCIES TO LANDSCAPE ARCHITECT PRIOR TO CONSTRUCTION. FIGURED DIMENSIONS TO BE TAKEN IN PREFERENCE TO SCALED DRAWINGS. ALL WORK IS TO CONFORM TO RELEVANT AUSTRALIAN STANDARDS AND OTHER CODES AS APPLICABLE. LOCATION OF UNDERGROUND SERVICES TO BE PROVEN ON SITE AND PROTECTED IF NECESSARY PRIOR TO CONSTRUCTION. DIAL BEFORE YOU DIG. PLANT SPECIES AND QUANTITIES SHOWN ARE INDICATIVE ONLY AND ARE SUBJECT TO CHANGE BASED ON FUTURE PROJECT REQUIREMENTS.

**INDICATIVE** PLANTING PALETTE

DATE	JOB NUMBER	DRAWN	CHECKED	DRAWING NUMBER
30-May-22	20190722	MI	RL	LA-601
PROJECT				
WESTM WESTMEAD, N	_	THOLIC	COMMU	NITY
SCALE				REV
N/A				С


SUITE 201, 75 ARCHER ST, CHATSWOOD NSW 2067 PH. (02) 9411 3279

WWW.GROUNDINK.COM.AU ABN 55 163 025 456 ACN 163 025 456

© GROUND INK PTY LTD THIS DESIGN AND DRAWING IS PROTECTED BY COPYRIGHT.


LEVEL 1, 695-699 GEORGE STREET

NEUTRAL BAY, NSW 2089 PH. (02) 8021 7667 https://winim.com.au/


































PH. (02) 8039 8822

https://www.alleanza.com.au/









# FOR DEVELOPMENT APPLICATION

LANDSCAPE ARCHITECT

GROUNDINK

SUITE 201, 75 ARCHER ST, CHATSWOOD NSW 2067 PH. (02) 9411 3279

WWW.GROUNDINK.COM.AU ABN 55 163 025 456 ACN 163 025 456

© GROUND INK PTY LTD THIS DESIGN AND DRAWING IS PROTECTED BY COPYRIGHT.



ARCHITECT

PROJECT MANAGER

ARCHITECT

ARCHITECT

PROJECT MANAGER

214 / 40 YEO STREET

NEUTRAL BAY, NSW 2089

PH. (02) 8021 7667

https://winim.com.au/

MANAGER ENGINEER

LEVEL 11, 345 GEORGE STREET
SYDNEY, NSW 2000
PH. (02) 9241 4188

https://northrop.com.au/

VERIFY ALL DIMENSIONS ON SITE BEFORE COMMENCING WORK. REPORT ALL DISCREPANCIES TO LANDSCAPE ARCHITECT PRIOR TO CONSTRUCTION. FIGURED DIMENSIONS TO BE TAKEN IN PREFERENCE TO SCALED DRAWINGS. ALL WORK IS TO CONFORM TO RELEVANT AUSTRALIAN STANDARDS AND OTHER CODES AS APPLICABLE. LOCATION OF UNDERGROUND SERVICES TO BE PROVEN ON SITE AND PROTECTED IF NECESSARY PRIOR TO CONSTRUCTION. DIAL BEFORE YOU DIG. PLANT SPECIES AND QUANTITIES SHOWN ARE INDICATIVE ONLY AND ARE SUBJECT TO CHANGE BASED ON FUTURE PROJECT REQUIREMENTS.

	ISSUE	DATE	DESCRIPTION	DRAWN	CHECKED	ı
	А	4 Mar 20	FOR DEVELOPMENT APPLICATION	MC	RL	ľ
	В	11 Jun 20	FOR DEVELOPMENT APPLICATION	ML	RL	
	С	30 May 22	FOR DEVELOPMENT APPLICATION	MI	RL	
Т						
ı						
						ı

DATE JOB NUMBER DRAWN CHECKED DRAWING NUMBER 30-May-22 20190722 MI RL LA-701

PROJECT

WESTMEAD CATHOLIC COMMUNITY WESTMEAD, NSW 2145

SCALE N/A

REV
C



# **FOR DEVI**



© GROUND INK PTY LTD THIS DESIGN AND DRAWING IS PROTECTED BY COPYRIGHT.





PH. (02) 8039 8822

https://www.alleanza.com.au/



PH. (02) 8021 7667

https://winim.com.au/

CELC LANDSCAPE PLAN REFER DRAWING LA-501

> ENGINEER NORTHROP LEVEL 11, 345 GEORGE STREET

SYDNEY, NSW 2000

PH. (02) 9241 4188

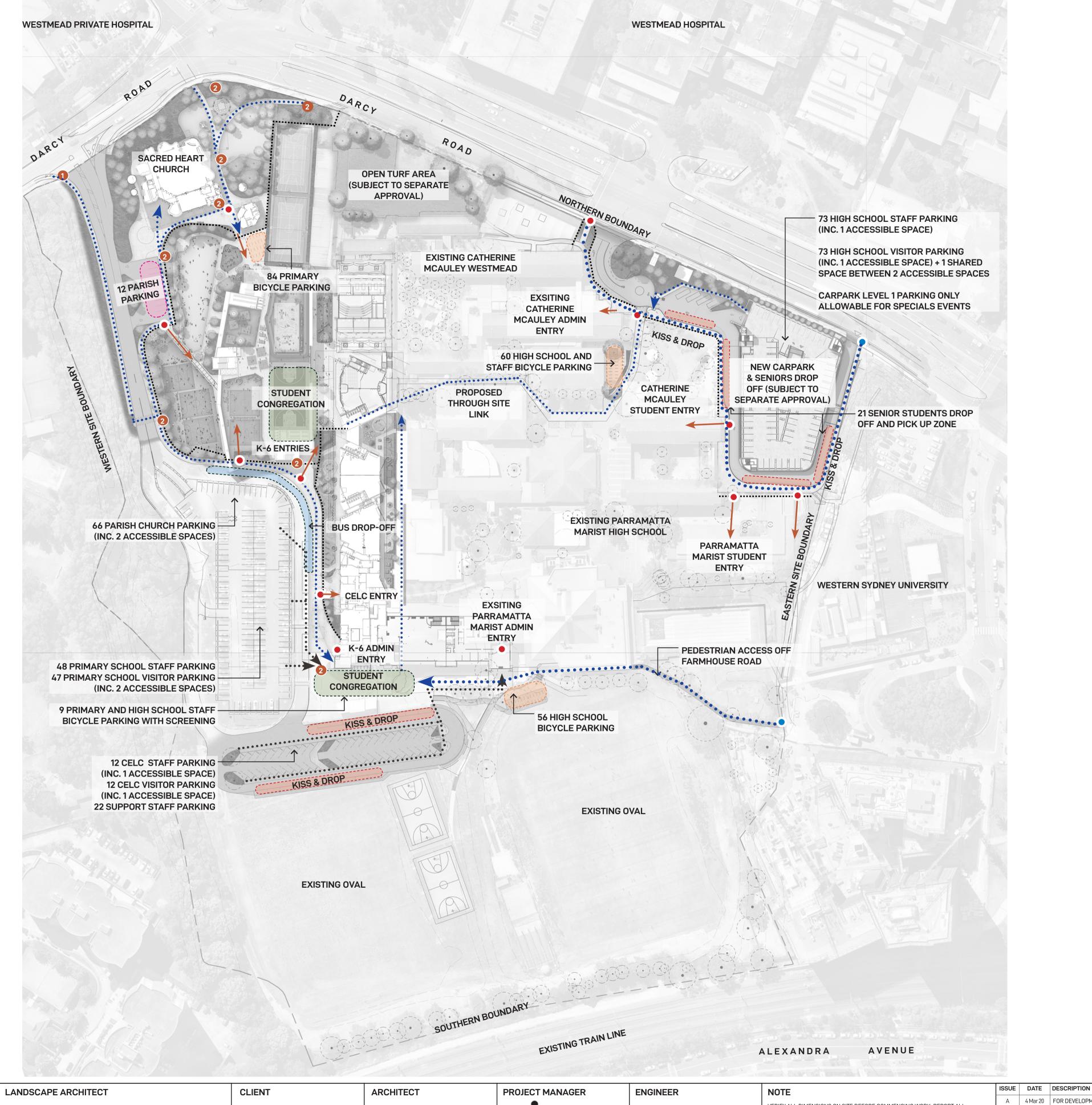
https://northrop.com.au/


NOTE VERIFY ALL DIMENSIONS ON SITE BEFORE COMMENCING WORK. REPORT ALL DISCREPANCIES TO LANDSCAPE ARCHITECT PRIOR TO CONSTRUCTION. FIGURED DIMENSIONS TO BE TAKEN IN PREFERENCE TO SCALED DRAWINGS. ALL WORK IS TO CONFORM TO RELEVANT AUSTRALIAN STANDARDS AND OTHER CODES AS APPLICABLE. LOCATION OF UNDERGROUND SERVICES TO BE PROVEN ON SITE AND PROTECTED IF NECESSARY PRIOR TO CONSTRUCTION. DIAL BEFORE YOU DIG. PLANT SPECIES AND QUANTITIES SHOWN ARE INDICATIVE ONLY AND ARE SUBJECT TO CHANGE BASED ON FUTURE PROJECT REQUIREMENTS.

ISSUE	DATE	DESCRIPTION	DRAWN	CHECKED	DRAWING TITLE
А	4 Mar 20	FOR DEVELOPMENT APPLICATION	MC	RL	
В	11 Jun 20	AMENDMENT FOR DEVELOPMENT APPLICATION	ML	RL	
С	30 May 22	AMENDMENT FOR DEVELOPMENT APPLICATION	MI	RL	LANDOO
					LANDSC
					DE5
					DEP

LANDSCAPE ROOFTOP SO **DEPTHS-LEVEL 5** 

/EL	.OPI	<b>ME</b>	N	ΓΔ	PPL	ICATION			
	DATE <b>30-May-22</b>	JOB NUM <b>2019072</b>		DRAWN <b>MI</b>	CHECKED <b>RL</b>	DRAWING NUMBER <b>LA-801</b>			
OIL	PROJECT								
	WESTMEAD CATHOLIC COMMUNITY WESTMEAD, NSW 2145								
	SCALE					REV			
	1:250 / A	.1				C			
	0 2 I I	4 6 I I	8 I	10m 					





GROUND 1NK
SUITE 201, 75 ARCHER ST, CHATSWOOD NSW 2067 PH. (02) 9411 3279

WWW.GROUNDINK.COM.AU ABN 55 163 025 456 ACN 163 025 456

© GROUND INK PTY LTD THIS DESIGN AND DRAWING IS PROTECTED BY COPYRIGHT.

DIOCESE of PARRAMATTA

12 VICTORIA RD, PARRAMATTA NSW 2150

PH. (02) 8838 3400

https://parracatholic.org/

ARCHITECT

ARCHITECT

ARCHITECTURE

LEVEL 1, 695-699 GEORGE STREET

HAYMARKET, NSW 2000

https://www.alleanza.com.au/

PH. (02) 8039 8822

PROJECT MANAGER

214 / 40 YEO STREET
NEUTRAL BAY, NSW 2089

PH. (02) 8021 7667

https://winim.com.au/

NORTHROP

LEVEL 11, 345 GEORGE STREET

SYDNEY, NSW 2000

https://northrop.com.au/

PH. (02) 9241 4188

VERIFY ALL DIMENSIONS ON SITE BEFORE COMMENCING WORK. REPORT ALL DISCREPANCIES TO LANDSCAPE ARCHITECT PRIOR TO CONSTRUCTION. FIGURED DIMENSIONS TO BE TAKEN IN PREFERENCE TO SCALED DRAWINGS. ALL WORK IS TO CONFORM TO RELEVANT AUSTRALIAN STANDARDS AND OTHER CODES AS APPLICABLE. LOCATION OF UNDERGROUND SERVICES TO BE PROVEN ON SITE AND PROTECTED IF NECESSARY PRIOR TO CONSTRUCTION. DIAL BEFORE YOU DIG. PLANT SPECIES AND QUANTITIES SHOWN ARE INDICATIVE ONLY AND ARE SUBJECT TO CHANGE BASED ON FUTURE PROJECT REQUIREMENTS.

ISSUE DATE DESCRIPTION

A 4 Mar 20 FOR DEVELOPMENT APPLICATION

B 11 Jun 20 AMENDMENT FOR DEVELOPMENT APPLICATION

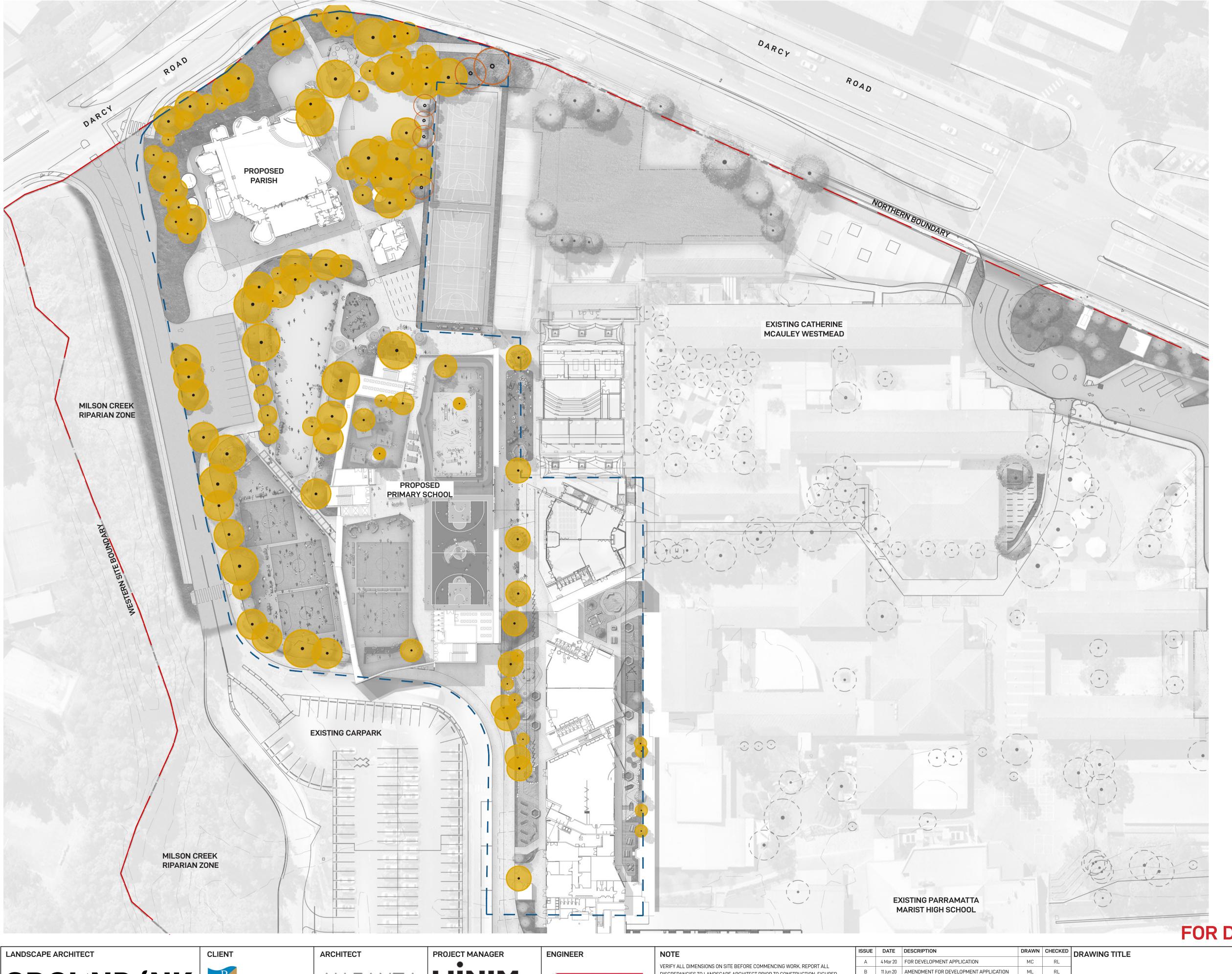
C 30 May 22 AMENDMENT FOR DEVELOPMENT APPLICATION

MI RL

WAYF

WAYFINDING ANALYSIS

	1111			OAHOH					
DATE	JOB NUMBER	DRAWN	CHECKED	DRAWING NUMBER					
30-May-22	20190722	MI	RL	LA-802					
PROJECT									
	WESTMEAD CATHOLIC COMMUNITY WESTMEAD, NSW 2145								
SCALE				REV					
1:1000 / /	41			С					
0 10 I I	20 30 I I	40M I							



**LEGEND** 

\_\_\_\_ . \_\_\_ SITE BOUNDARY LINE

SCOPE OF WORKS AREA

SCOPE OF WORKS AREA

REE CANOPY COVERAGE 4472.49m<sup>2</sup>

PROPOSED TREE CANOPY COVERAGE (WITHIN SCOPE OF WORKS AREA) = 4686.69M<sup>2</sup>

EXISTING TREE CANOPY COVERAGE (WITHIN SCOPE OF WORKS AREA) = 207.17M<sup>2</sup>

18,581.04m<sup>2</sup>

24.1% of SCOPE OF WORKS AREA

GROUND INK

© GROUND INK PTY LTD THIS DESIGN AND DRAWING IS PROTECTED BY COPYRIGHT.

12 VICTORIA RD, PARRAMATTA NSW 2150 SUITE 201, 75 ARCHER ST, CHATSWOOD NSW 2067 PH. (02) 9411 3279 WWW.GROUNDINK.COM.AU ABN 55 163 025 456 ACN 163 025 456 PH. (02) 8838 3400

https://parracatholic.org/

LEVEL 1, 695-699 GEORGE STREET

https://www.alleanza.com.au/

HAYMARKET, NSW 2000

PH. (02) 8039 8822

214 / 40 YEO STREET NEUTRAL BAY, NSW 2089

PH. (02) 8021 7667

https://winim.com.au/

NORTHROP

LEVEL 11, 345 GEORGE STREET SYDNEY, NSW 2000 PH. (02) 9241 4188 https://northrop.com.au/

DISCREPANCIES TO LANDSCAPE ARCHITECT PRIOR TO CONSTRUCTION. FIGURED DIMENSIONS TO BE TAKEN IN PREFERENCE TO SCALED DRAWINGS. ALL WORK IS TO CONFORM TO RELEVANT AUSTRALIAN STANDARDS AND OTHER CODES AS APPLICABLE. LOCATION OF UNDERGROUND SERVICES TO BE PROVEN ON SITE AND PROTECTED IF NECESSARY PRIOR TO CONSTRUCTION. DIAL BEFORE YOU DIG. PLANT SPECIES AND QUANTITIES SHOWN ARE INDICATIVE ONLY AND ARE SUBJECT TO CHANGE BASED ON FUTURE PROJECT REQUIREMENTS.

JOL	DAIL	DESCRIPTION	DIVATIVIT	OFFICIALD	DRAWING TITLE
Α	4 Mar 20	FOR DEVELOPMENT APPLICATION	MC	RL	
В	11 Jun 20	AMENDMENT FOR DEVELOPMENT APPLICATION	ML	RL	
С	30 May 22	AMENDMENT FOR DEVELOPMENT APPLICATION	MI	RL	
					TREE CANORY COVERAGE
					TREE CANOPY COVERAG

							IOAIIOII		
	DATE		JOB NU	JMBER	DRAWN	CHECKED	DRAWING NUMBER		
	30-May	-22	201907	722	MI	RL	LA-802		
Ε	PROJECT								
	WESTMEAD CATHOLIC COMMUNITY WESTMEAD, NSW 2145								
	SCALE						REV		
	1:500	C							
	0	5 I	10 I	15 I	20M I				