

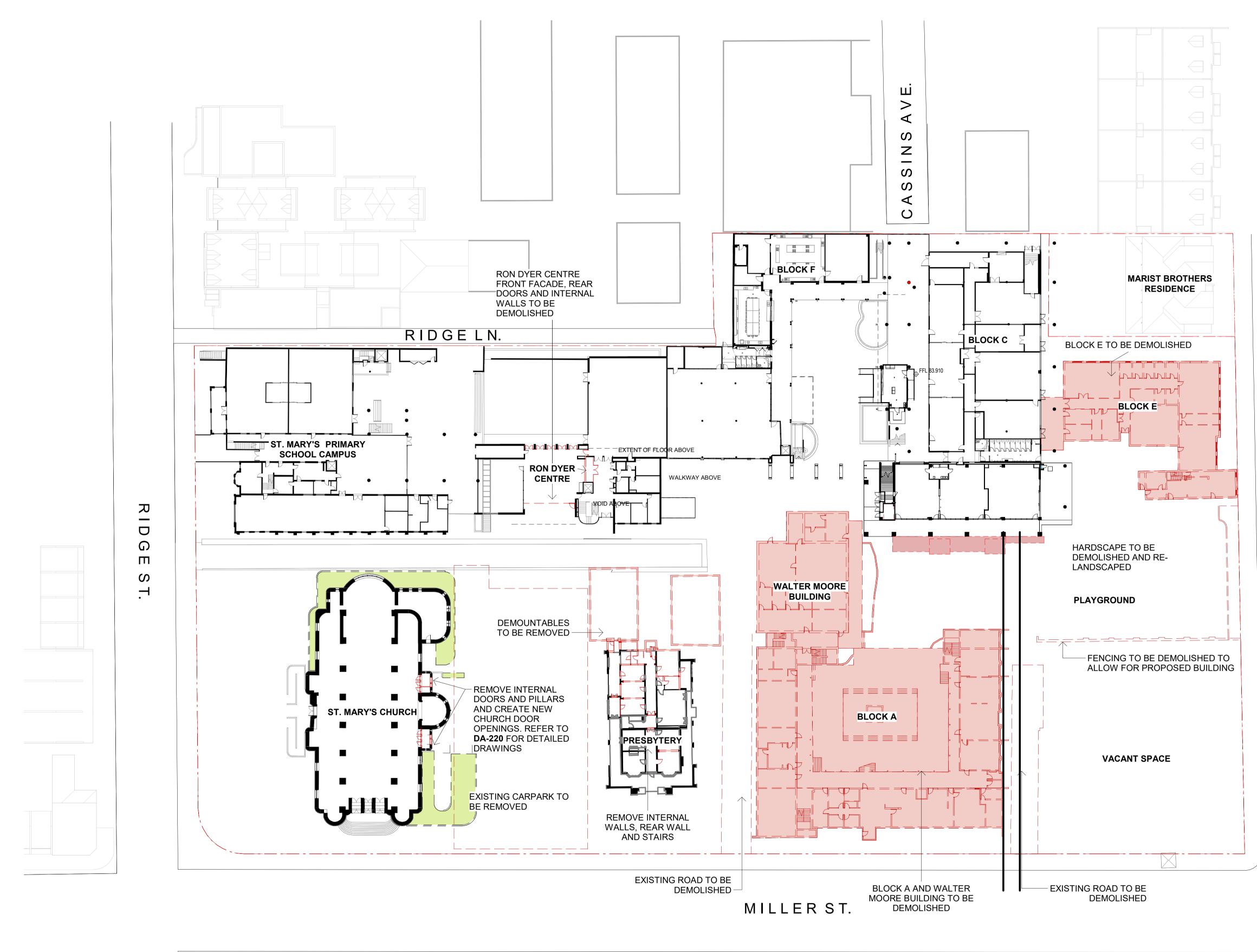
-000	COVER SHEET	D	20/05/22	DA-211	BUILDING ELEVATIONS	А	20/0
-001	SITE ANALYSIS PLAN	D	20/05/22	DA-220	ST. MARY'S CHURCH DRAWINGS	Α	20/0
-010	EXISTING AND DEMOLITION PLAN - GROUND LEVEL	D	20/05/22	DA-221	PARISH CENTRE & CANTEEN DEMOLITION PLANS	Α	20/0
A-011	EXISTING AND DEMOLITION PLAN - LEVEL 1	D	20/05/22	DA-222	PARISH CENTRE/CANTEEN DEMOLITION ELEVATIONS	Α	20/0
-021	SITE (ROOF) PLAN	D	20/05/22	DA-223	PARISH CENTRE & CANTEEN PLANS	Α	20/0
A-100	GA PLAN - BASEMENT ZONE 1	D	20/05/22	DA-224	PARISH CENTRE & CANTEEN PLANS	А	20/0
A-101	GA PLAN - BASEMENT ZONE 2	D	20/05/22	DA-225	PARISH CENTRE & CANTEEN ELEVATIONS	А	20/0
-102	GA PLAN - GROUND ZONE 1	D	20/05/22	DA-226	RON DYER CENTRE DEMOLITION PLAN - BASEMENT	Α	20/0
-103	GA PLAN - GROUND ZONE 2	D	20/05/22	DA-227	RON DYER CENTRE DEMOLITION PLAN - GROUND	А	20/0
-104	GA PLAN - LEVEL 1 ZONE 1	D	20/05/22	DA-228	RON DYER CENTRE DEMOLITION PLAN - LEVEL 1	А	20/0
-105	GA PLAN - LEVEL 1 ZONE 2	D	20/05/22	DA-229	RON DYER CENTRE FLOOR PLAN - BASEMENT	А	20/0
-106	GA PLAN - LEVEL 2 ZONE 1	Α	20/05/22	DA-230	RON DYER CENTRE FLOOR PLAN - GROUND	А	20/0
A-107	GA PLAN - LEVEL 2 ZONE 2	D	20/05/22	DA-231	RON DYER CENTRE PLAN	А	20/0
-108	GA PLAN - LEVEL 3 ZONE 2	D	20/05/22	DA-232	RON DYER CENTRE ELEVATIONS	А	20/0
-109	GA PLAN - LEVEL 4 ZONE 2	D	20/05/22	DA-233	PARISH & RON DYER SECTIONS	А	20/0
A-110	ROOF PLAN - ZONE 1	А	20/05/22	DA-300	BUILDING SECTIONS	D	20/0
A-111	ROOF PLAN - ZONE 2	А	20/05/22	DA-600	FACADE SECTION	D	20/0
A-112	TEMPORARY BUILDINGS PLAN & ELEVATION	Α	20/05/22	DA-800	PERSPECTIVES	D	20/0
-200	STREETSCAPE ELEVATIONS	D	20/05/22	DA-801	PERSPECTIVES	D	20/0
-210	BUILDING ELEVATIONS	D	20/05/22	DA-802	PERSPECTIVES	D	20/0
				DA-900	SHADOW DIAGRAMS - MID WINTER	D	20/0
				DA-901	SHADOW DIAGRAMS - MARIST BROTHERS HOUSE	А	20/0
				DA-902	CHILDCARE SOLAR STUDY - WINTER	А	20/0
				DA-1000	GFA DIAGRAMS	D	20/0

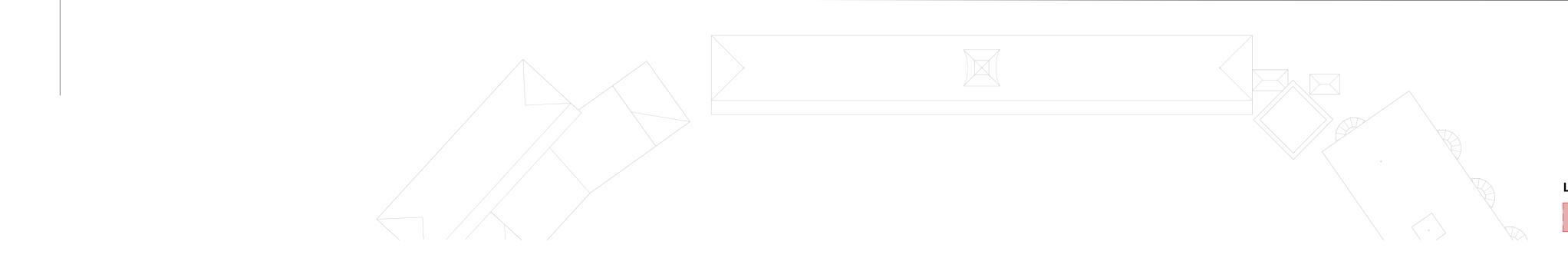
′05/22
′05/22
′05/22
′05/22
′05/22
′05/22
′05/22
′05/22
′05/22
′05/22
′05/22
′05/22
′05/22
′05/22
′05/22
′05/22
′05/22
′05/22
′05/22
′05/22
′05/22
′05/22
′05/22
′05/22






dimensions on site before construction. All inconsistencies to be reported to the Architect immediately. This drawing and its contents remain the copyright of WMK Architecture Pty Ltd ©



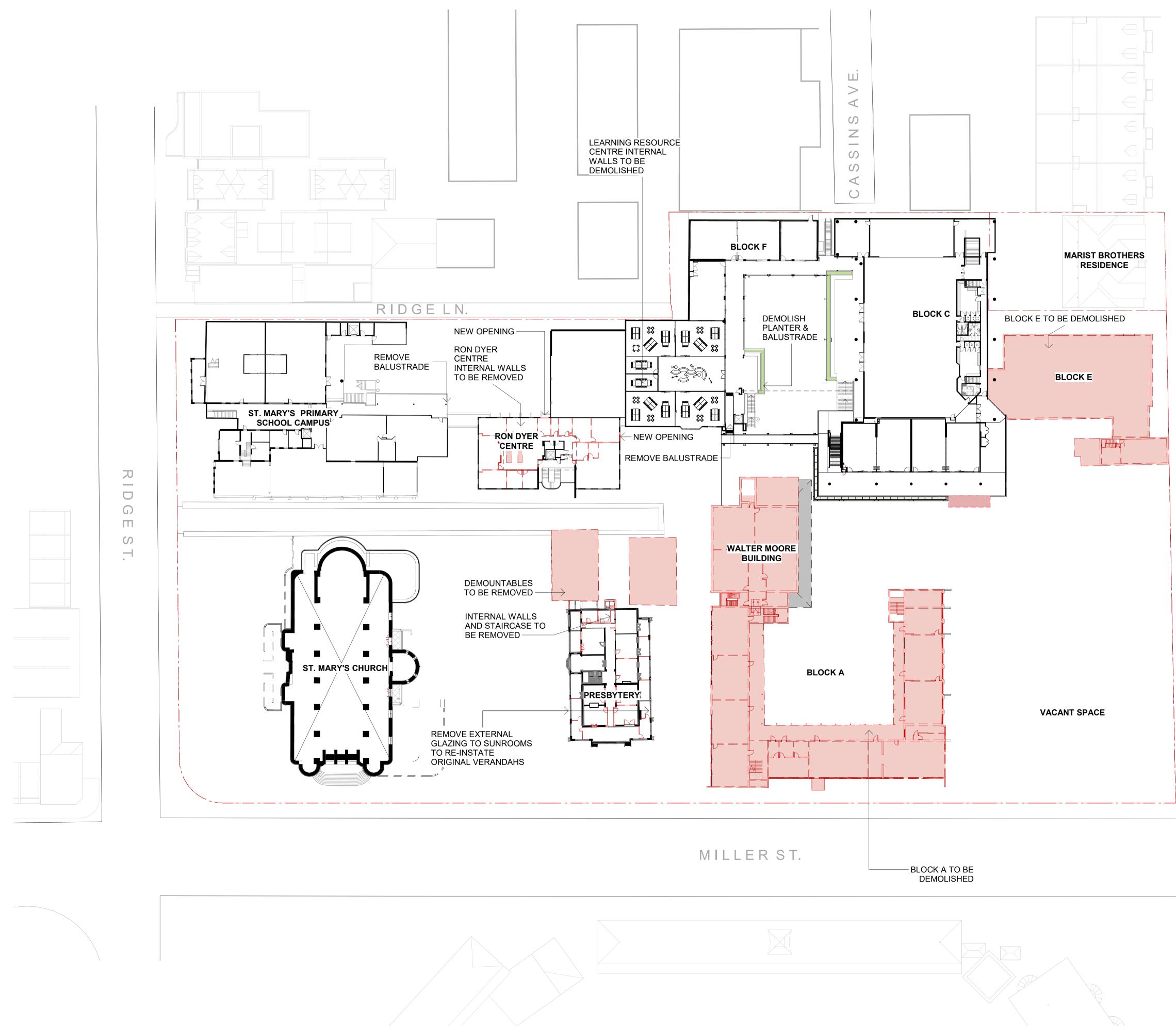


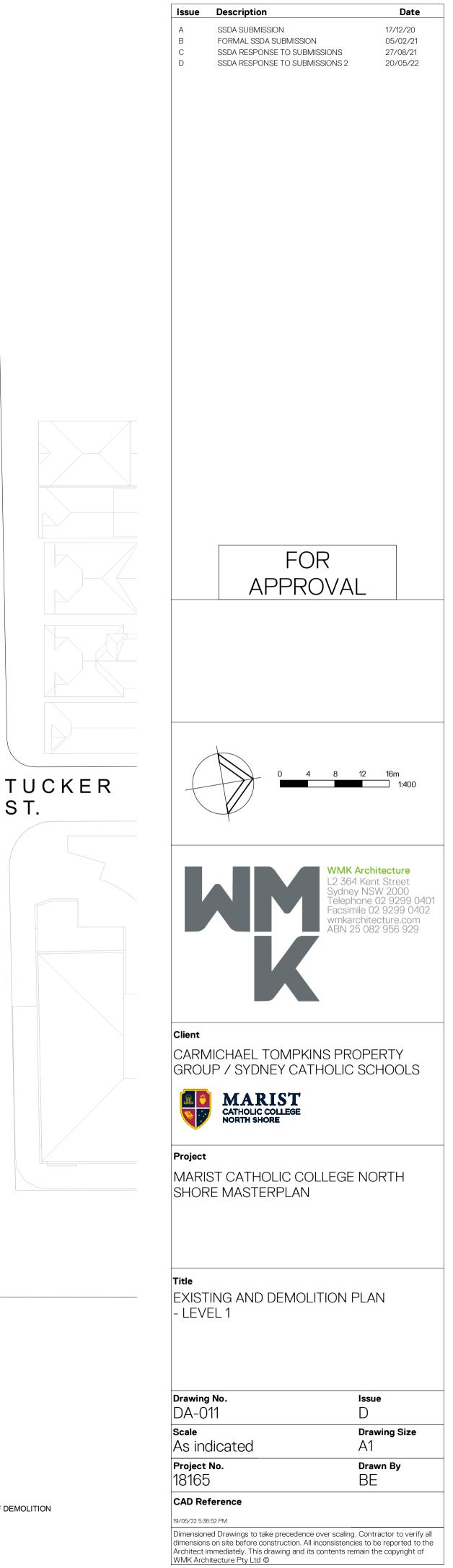


⊢. S  $\geq$ 0  $\mathcal{L}$  $\triangleleft$  $\mathbf{O}$ 

LEGEND:

EXTENT OF DEMOLITION

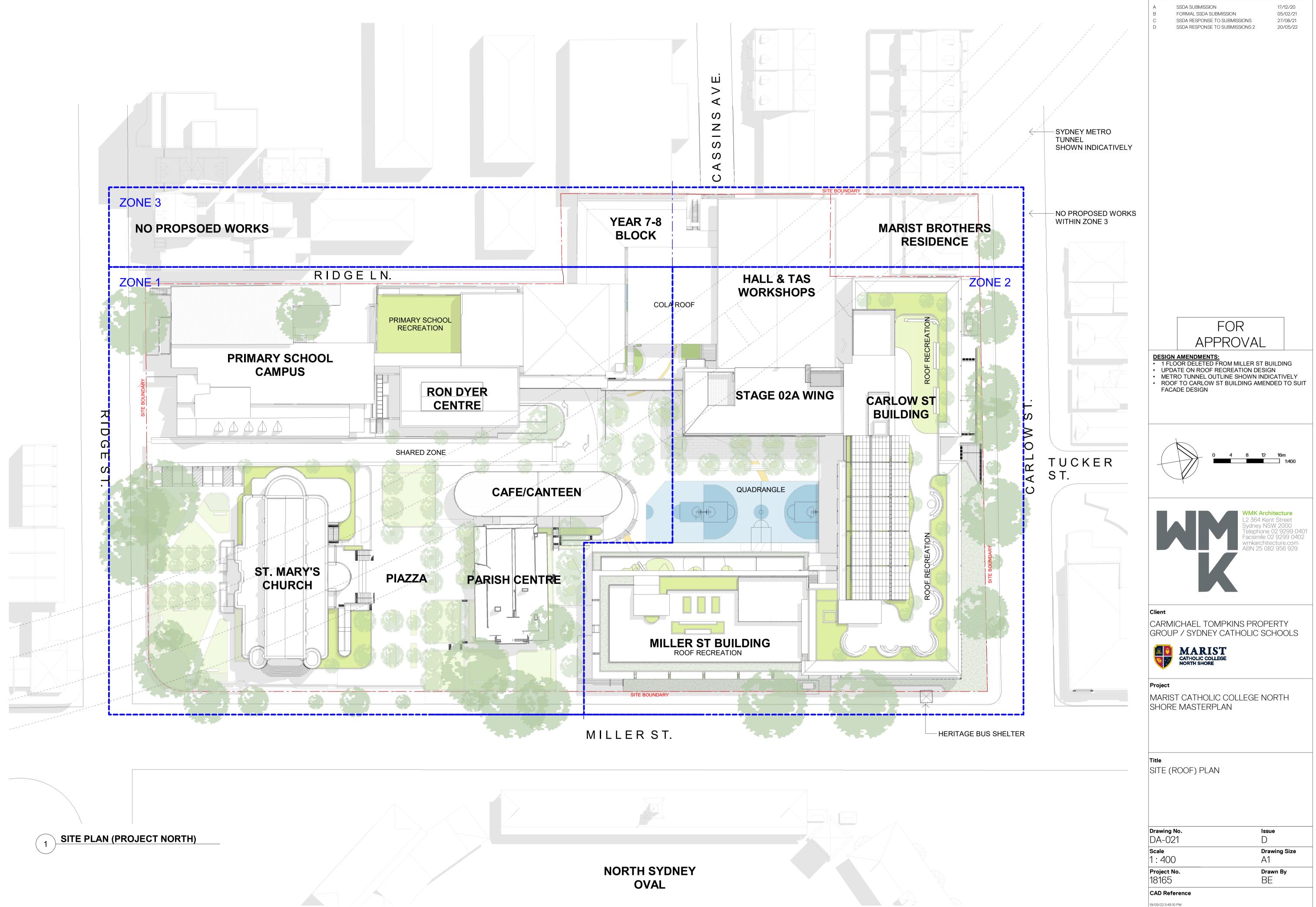


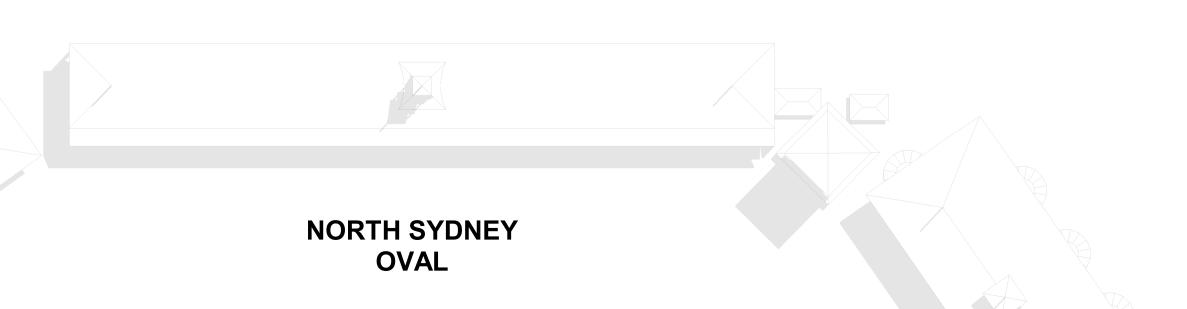


 $\vdash$ ပ  $\geq$  $\bigcirc$ ſ  $\triangleleft$  $\bigcirc$ 

LEGEND:

EXTENT OF DEMOLITION






Dimensioned Drawings to take precedence over scaling. Contractor to verify all dimensions on site before construction. All inconsistencies to be reported to the Architect immediately. This drawing and its contents remain the copyright of WMK Architecture Pty Ltd ©

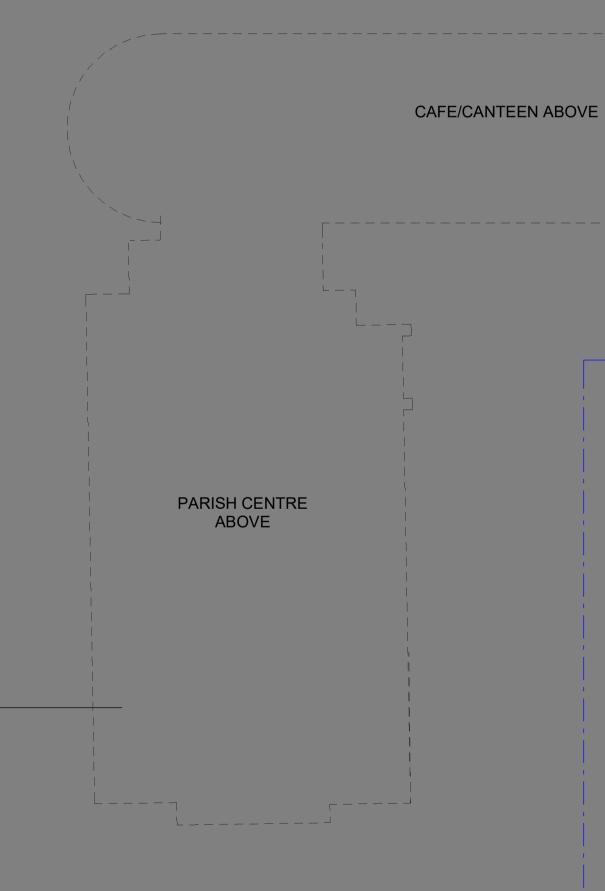
Date

Description

Issue



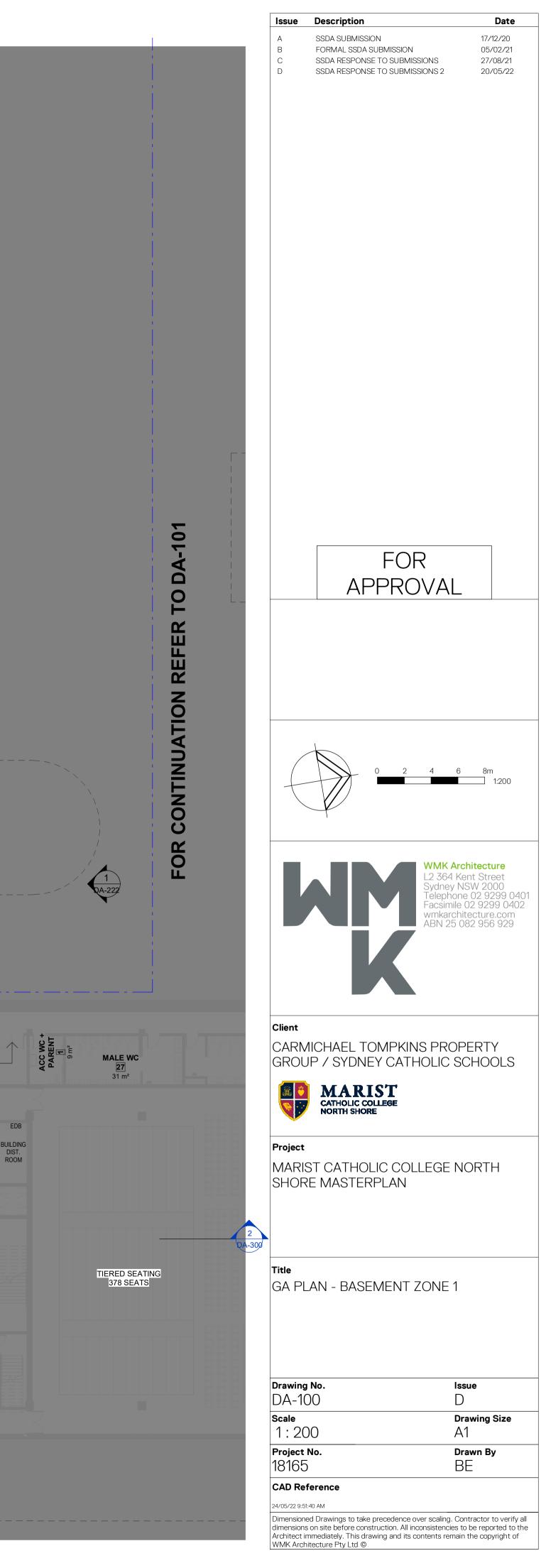


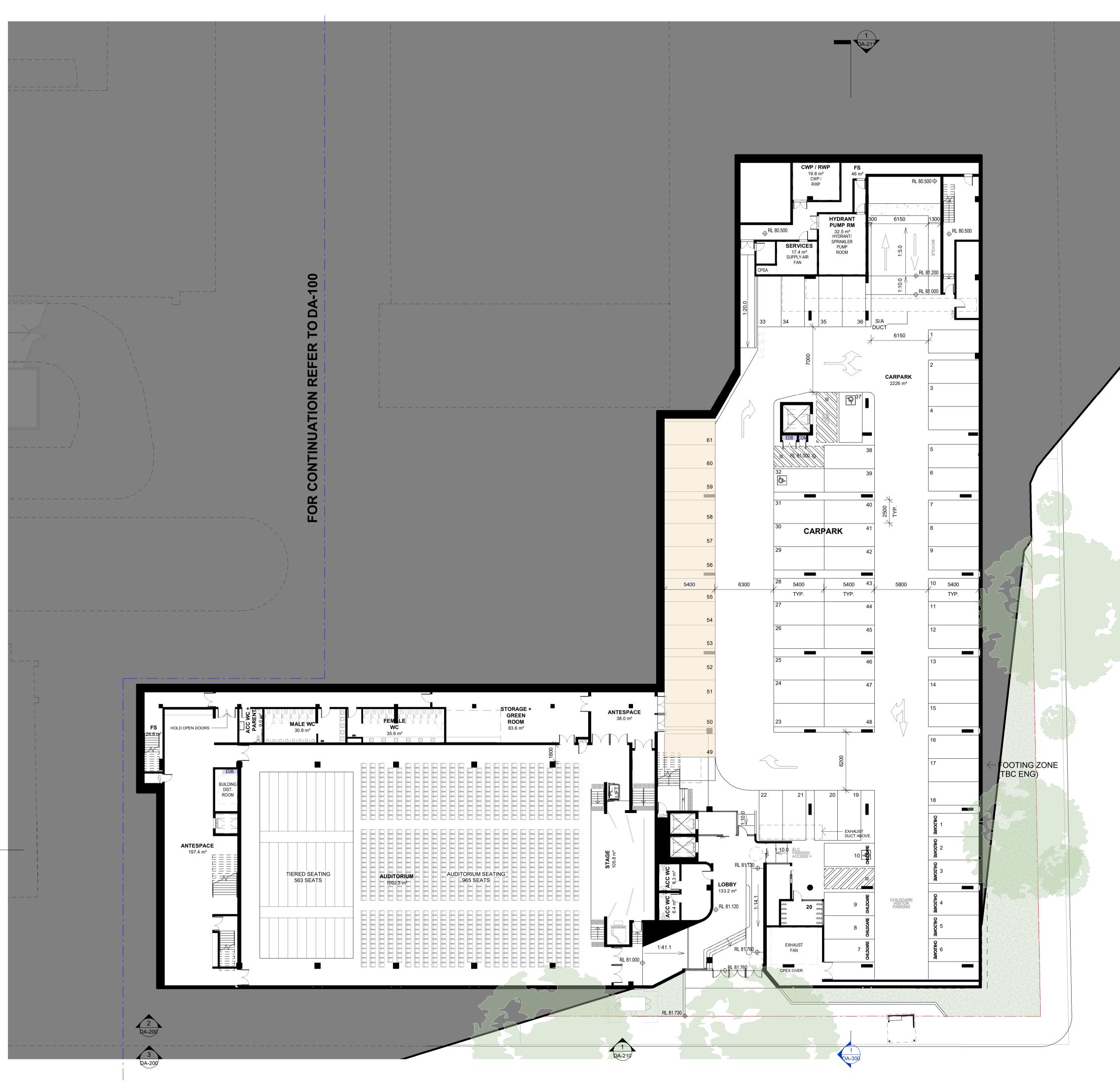


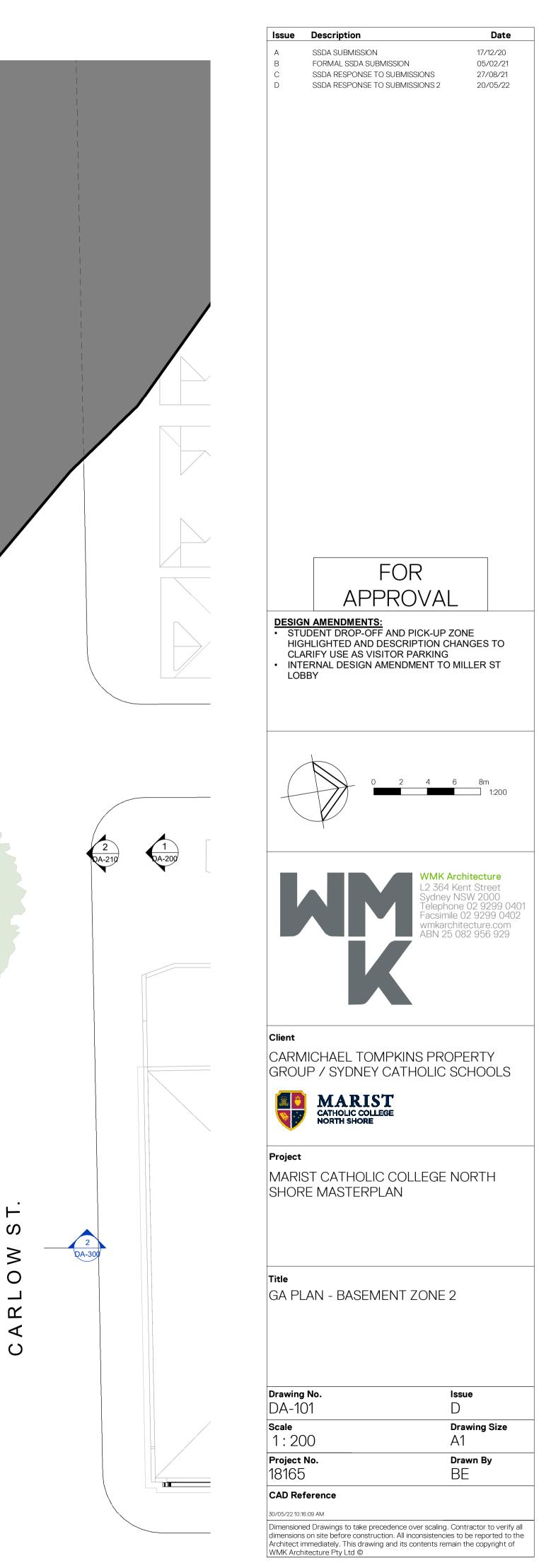
2 RA-220 FS 13 25 m<sup>2</sup> HOLD OPEN DOORS EDB BUILDING DIST. ROOM

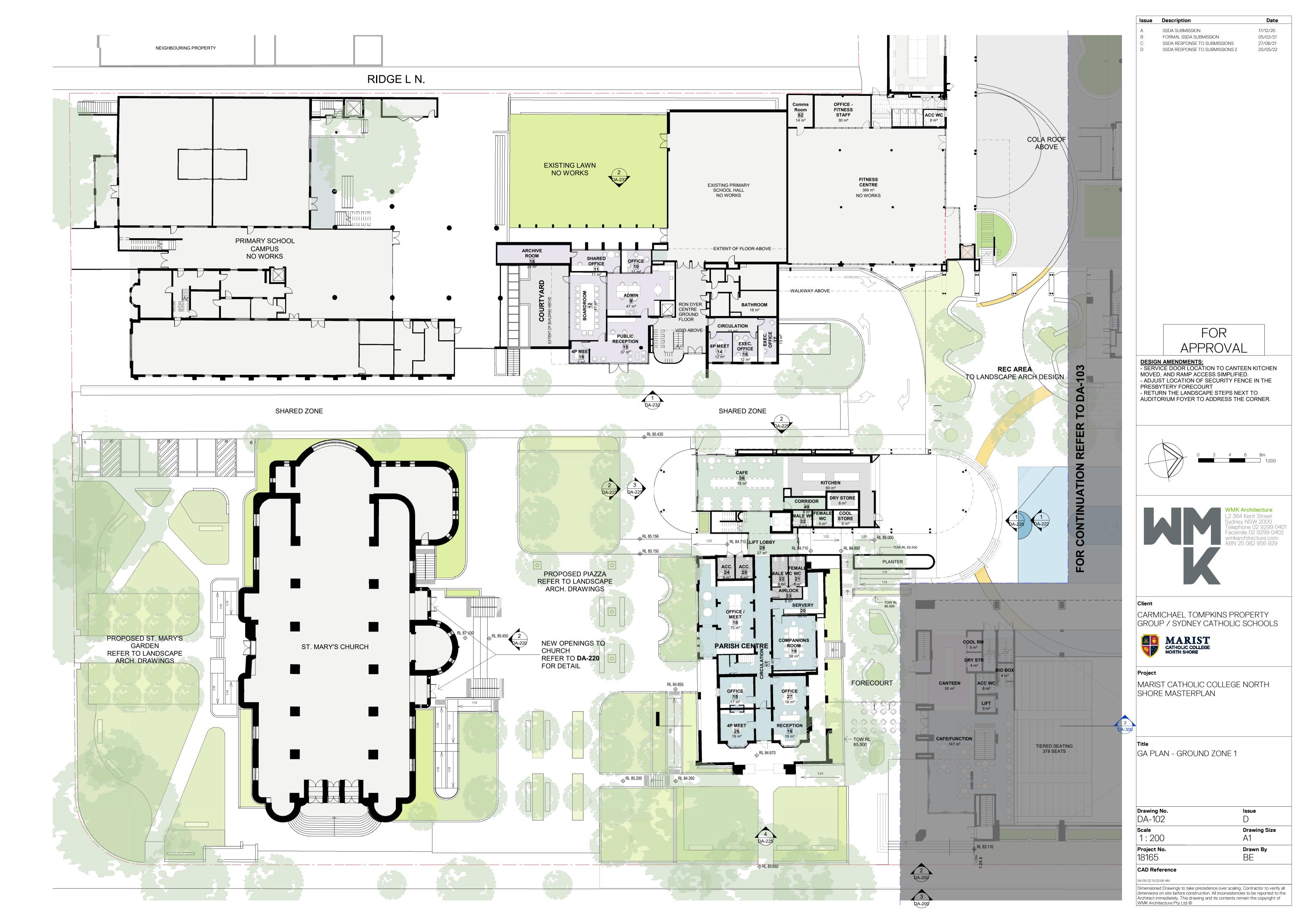
2 DA-200

3 DA-200

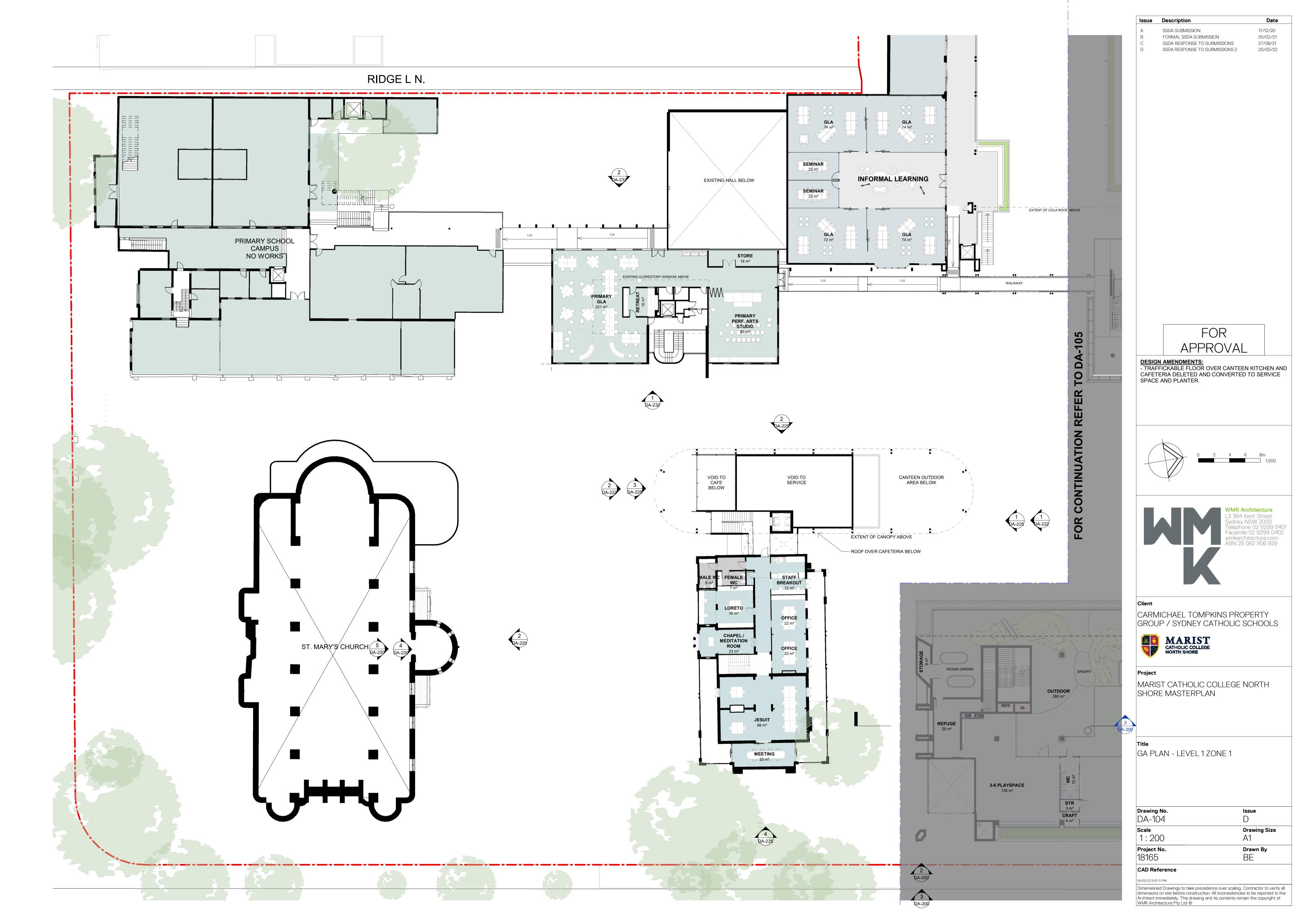











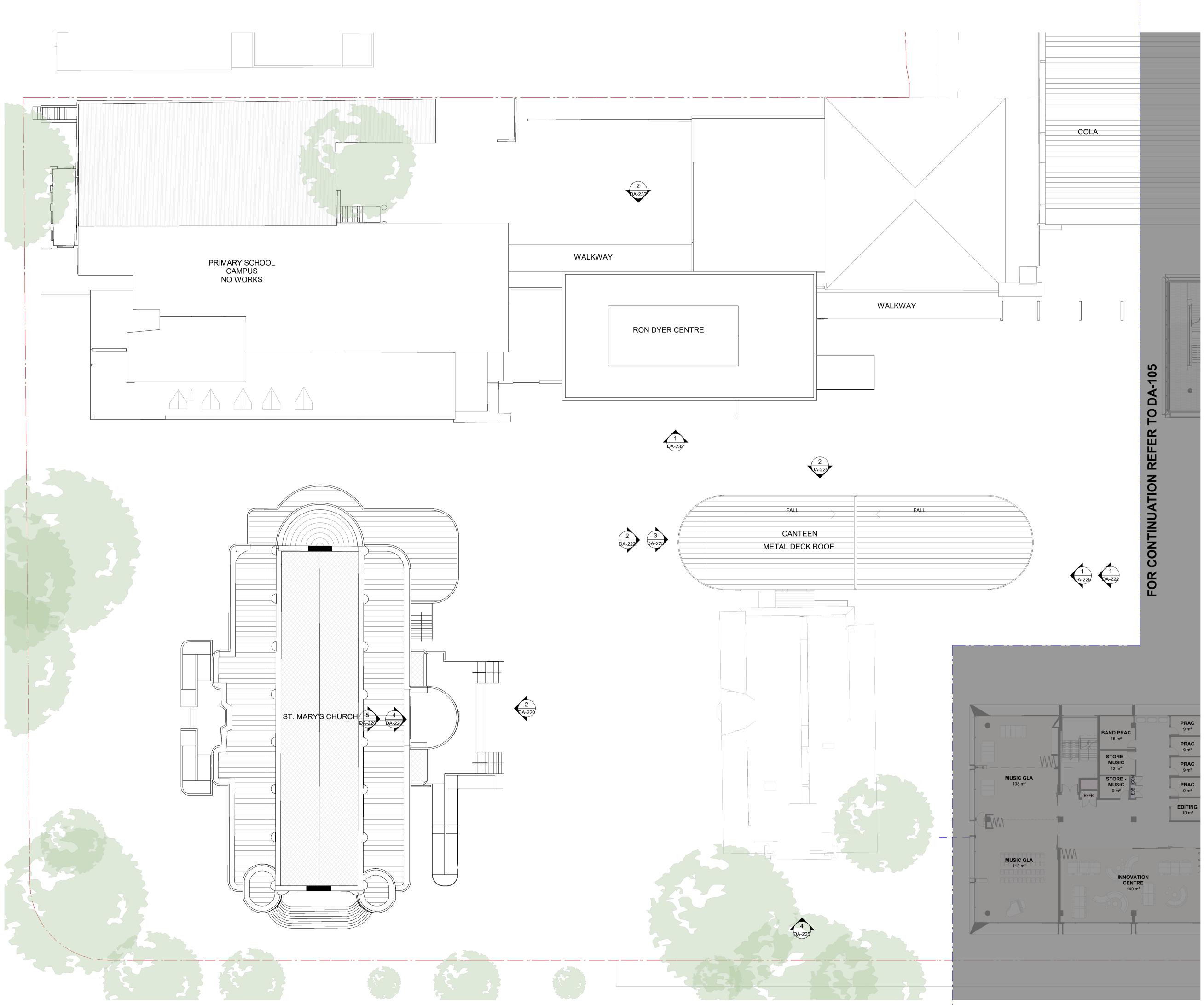







 $\vdash$ S  $\geq$  $\bigcirc$ Ŷ  $\triangleleft$ 



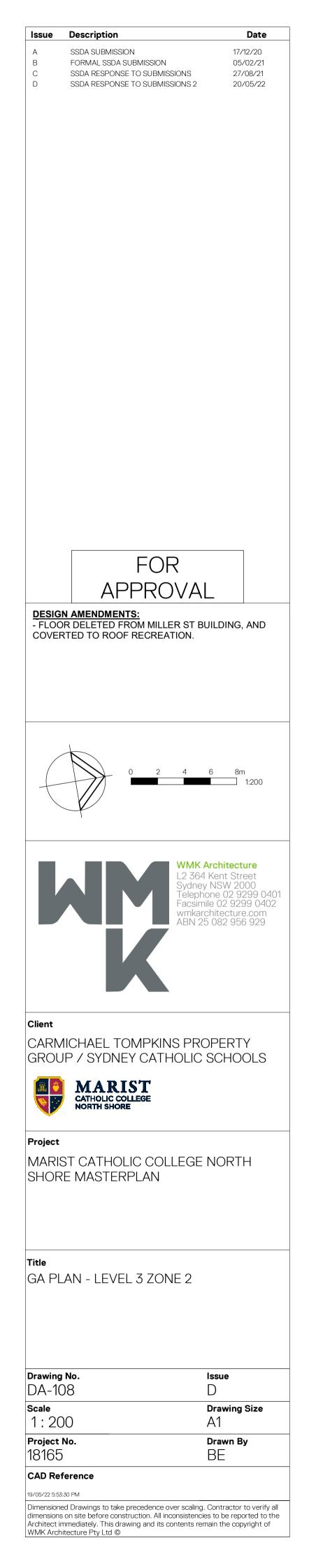


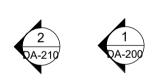
Issue	Description	Date
А	SSDA RESPONSE TO SUBMISSIONS 2	20/05/22
	FOR	
	APPROVAL	_
	0 4 8	12 140mm
$\left( - \right)$		11:400
	¥	
	,	
		rchitecture Kent Street
	Sydney Telepho	NSW 2000 one 02 9299 0401 e 02 9299 0402
	wmkarc	6 02 9299 0402 hitecture.com 082 956 929
Client		
	ICHAEL TOMPKINS PRO	
GROUI	P / SYDNEY CATHOLIC S	SCHOOLS
<b>.</b>	MARIST	
	CATHOLIC COLLEGE NORTH SHORE	
Project		
	T CATHOLIC COLLEGE I E MASTERPLAN	NORTH
<b>Fitle</b>		
-	AN - LEVEL 2 ZONE 1	
Drawing		ssue ∆
∩∆_1∩		⊢ Drawing Size
		41
Scale 1:20 Project N	lo. I	Drawn By
<b>Project N</b> 18165	lo.	<b>Drawn By</b> BE
Scale 1:20 Project N	lo. I erence	-




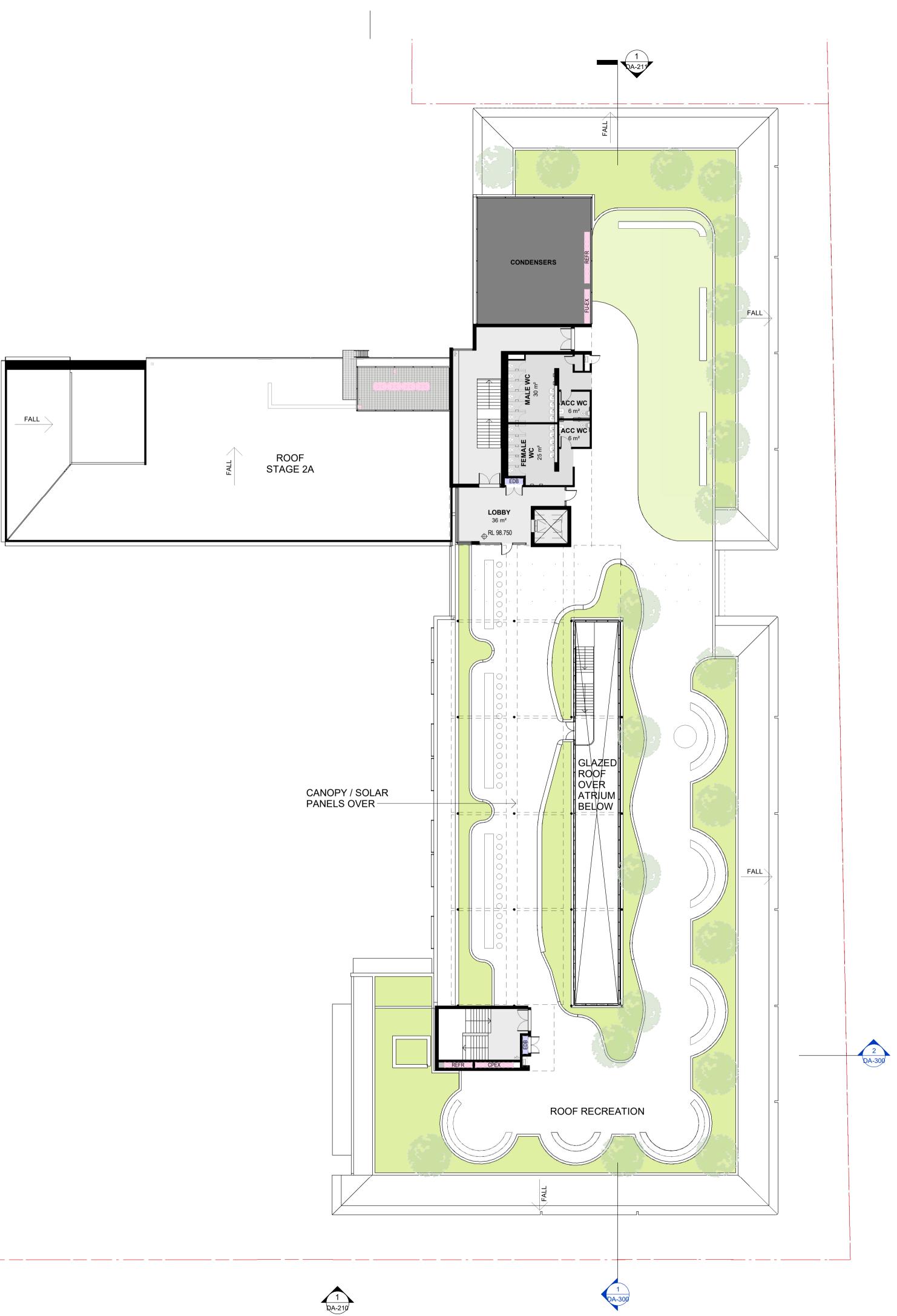


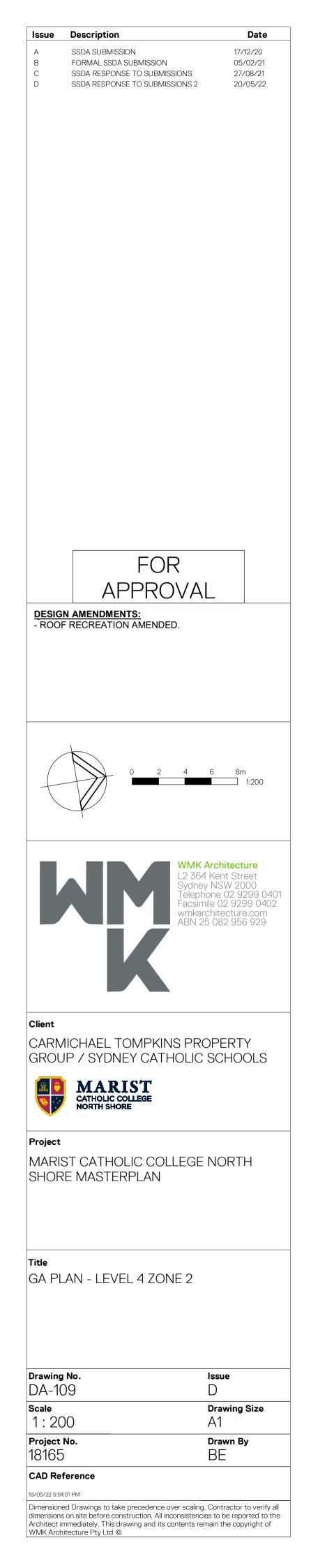






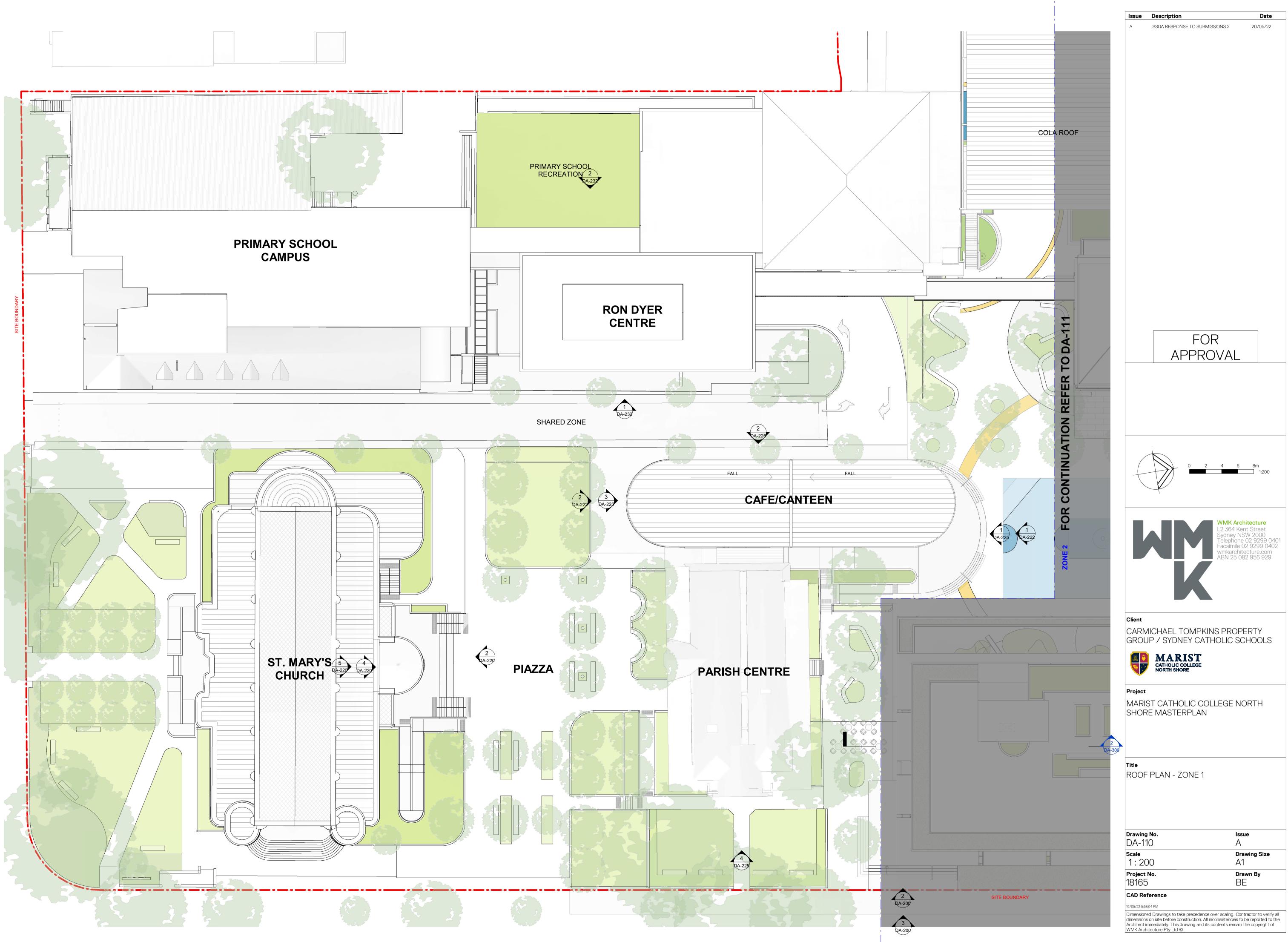


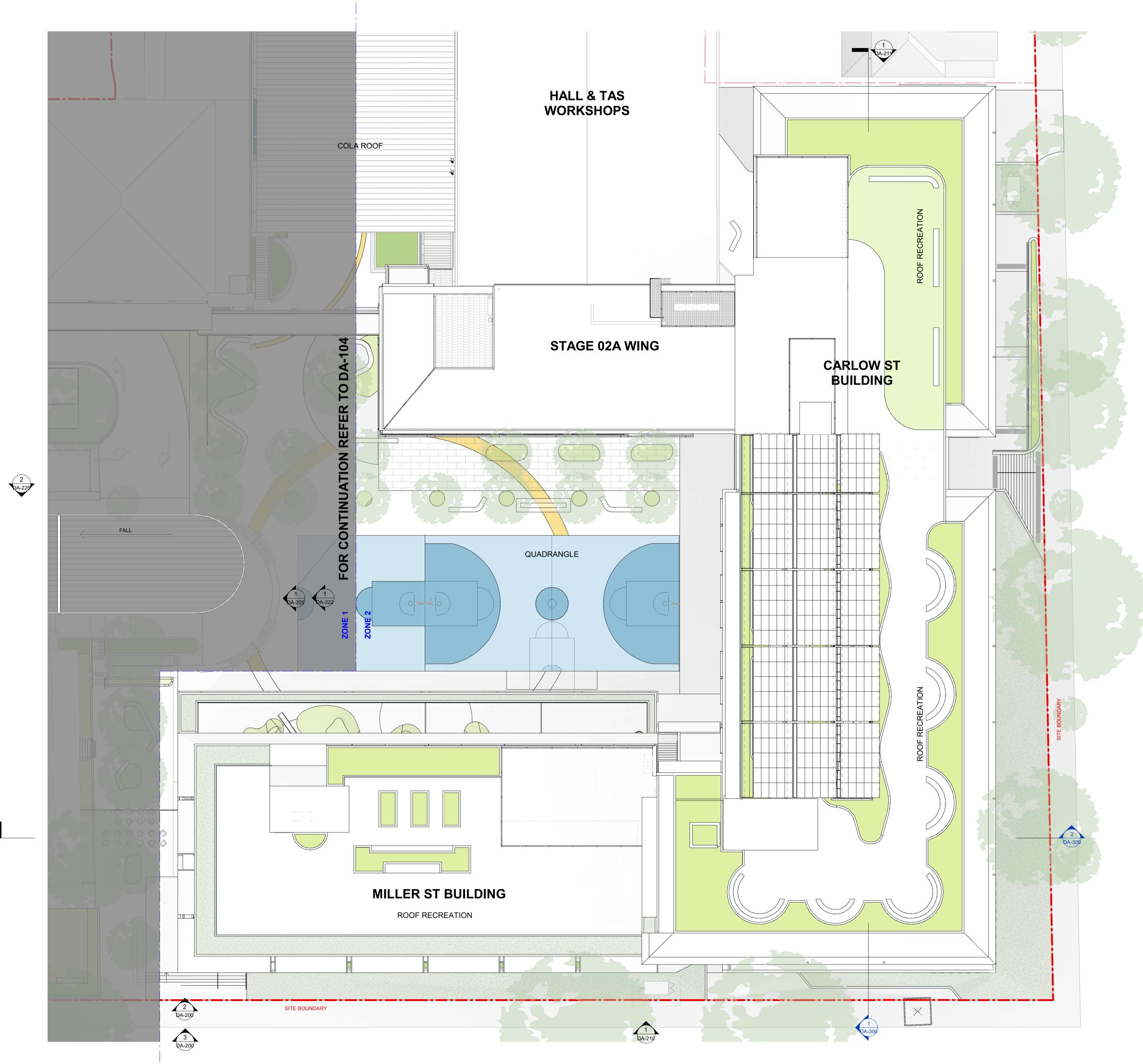










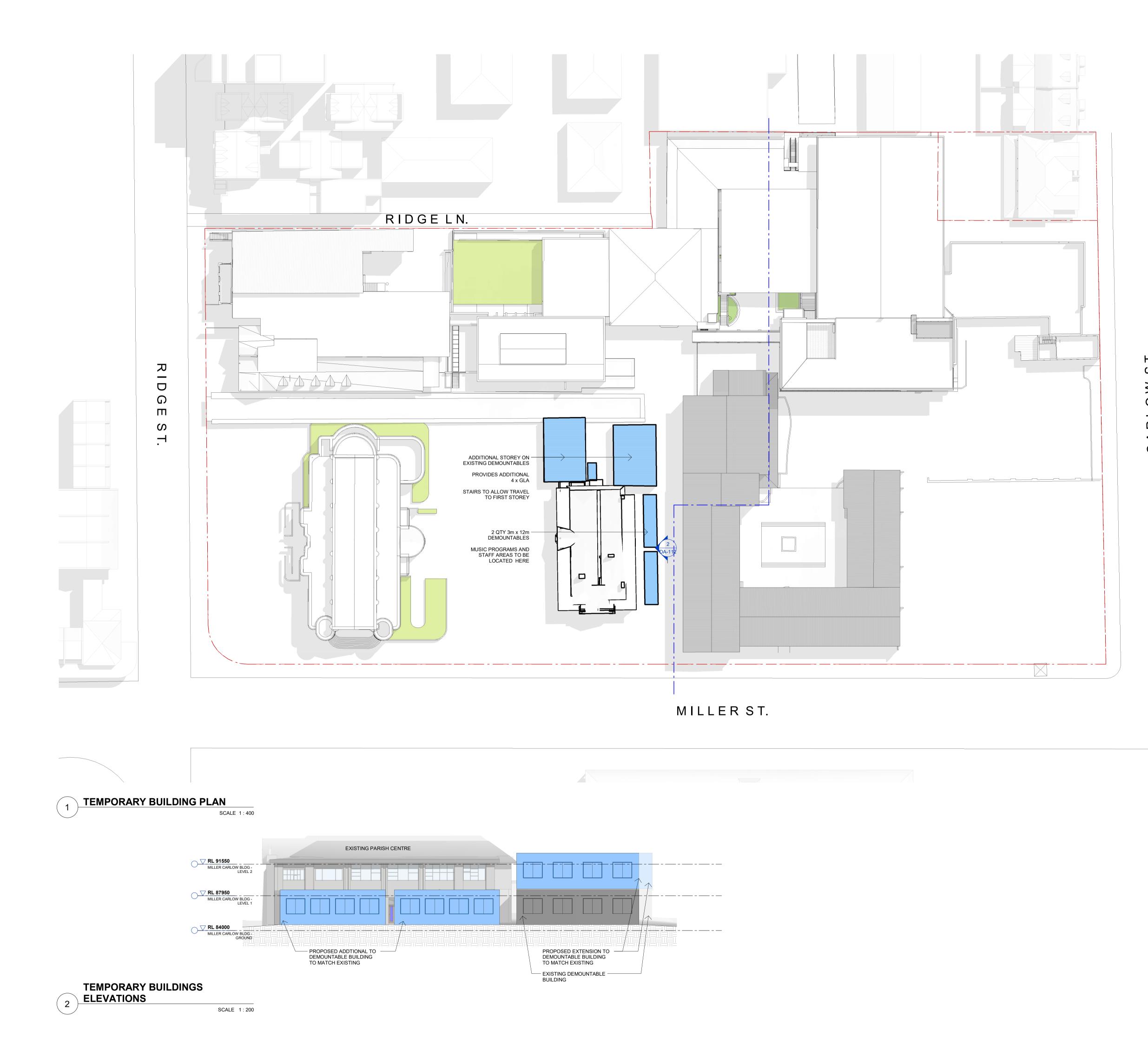


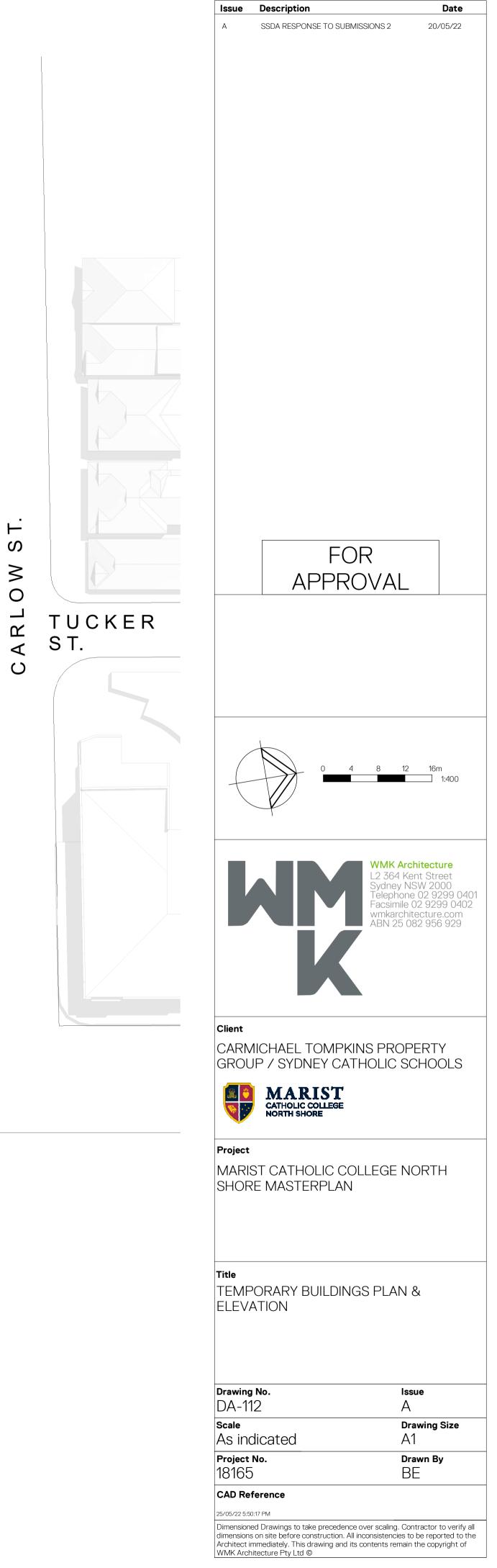


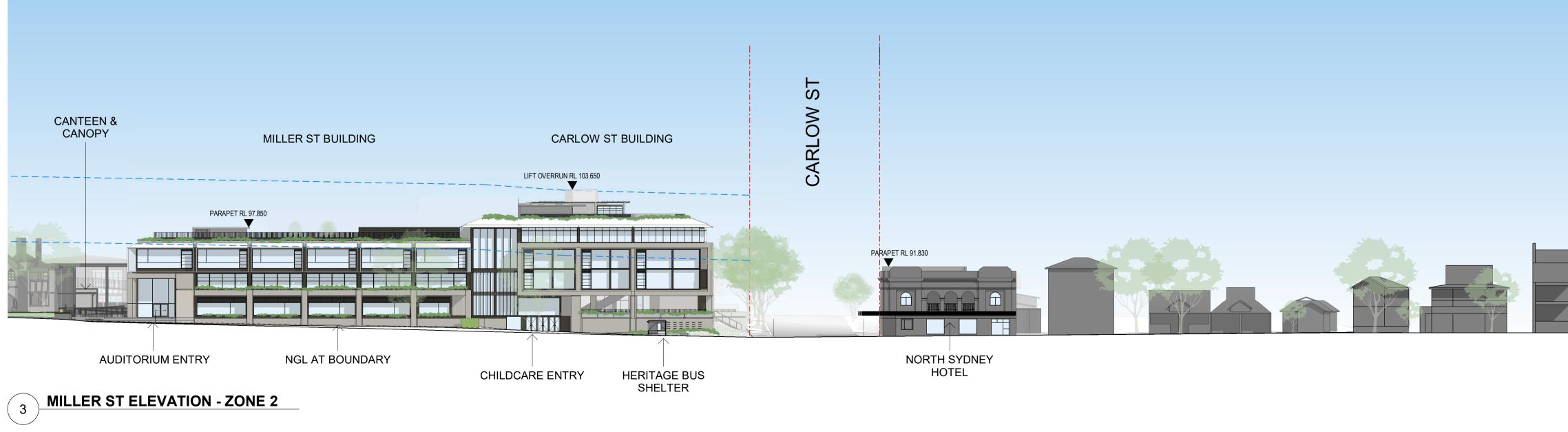


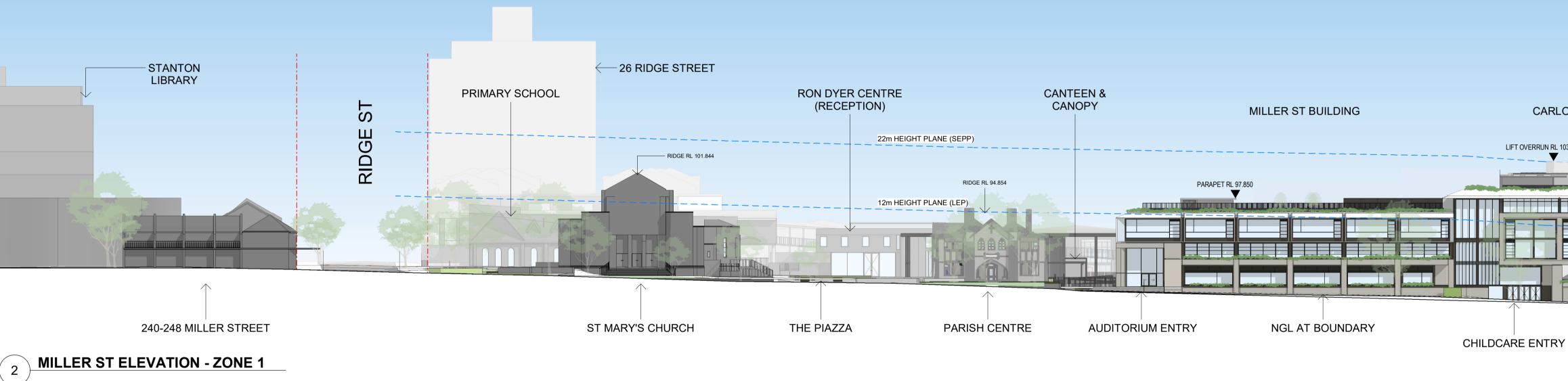


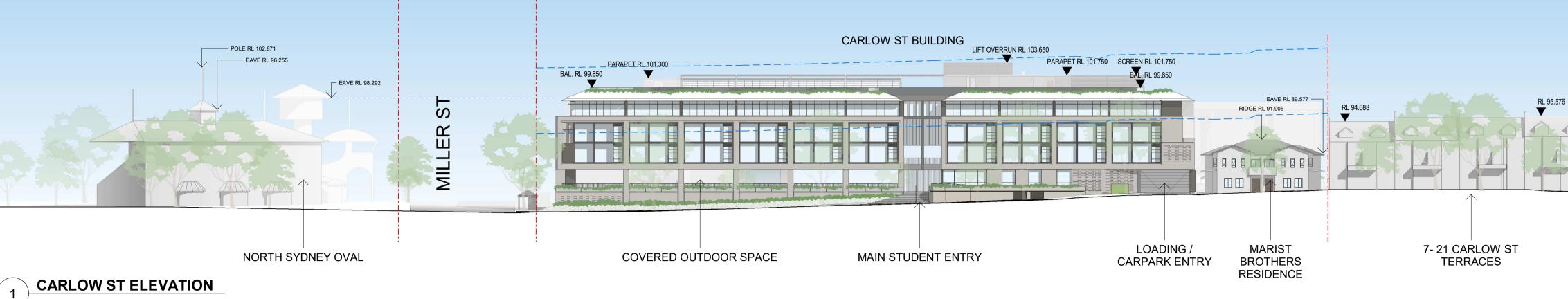


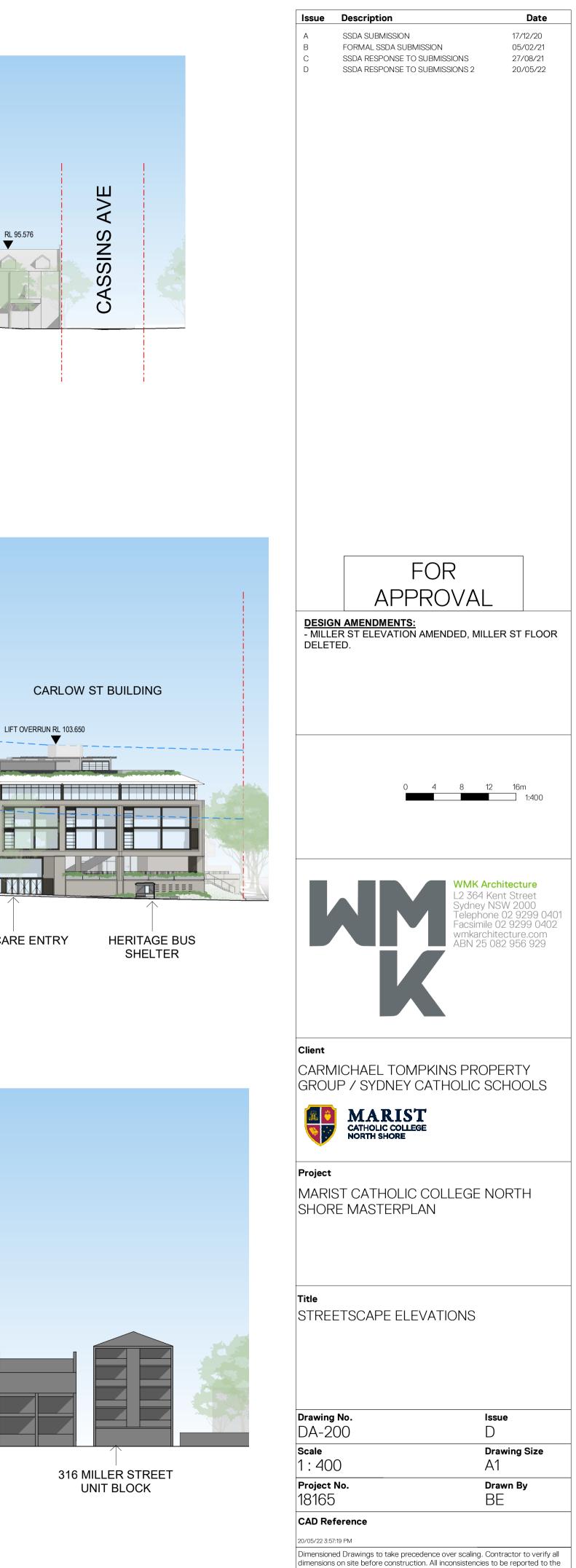




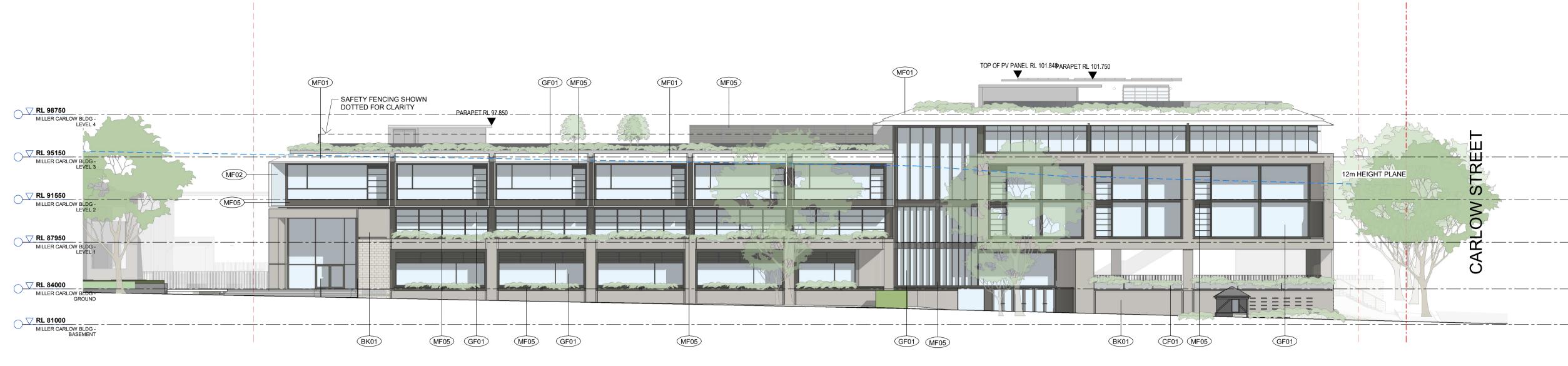








dimensions on site before construction. All inconsistencies to be reported to the Architect immediately. This drawing and its contents remain the copyright of WMK Architecture Pty Ltd ©












BK01 BRICKWORK Bowral 75 Brick Colour: Simmental Silver OR equal

MF01 METAL FINISH Colour: Off-White



METAL FINISH Colour: Light Blue Grey



MF05 METAL FINISH Colour: Dark Grey

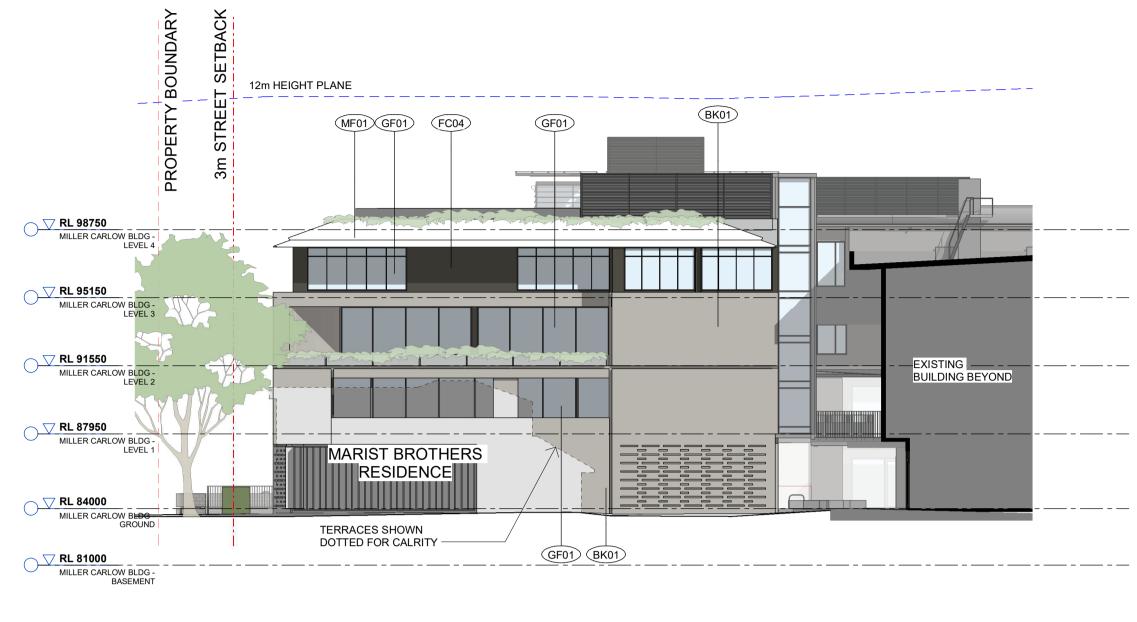


GF01 GLASS FINISH Colour:Clear



CF01 CONCRETE FINISH









BK01 BRICKWORK

Bowral 76 Brick Colour: Simmental Silver OR equal

MF01 METAL FINISH Colour: Off-White MF02 METAL FINISH Colour: Light Blue Grey

\_\_\_\_\_

\_\_\_\_

\_\_\_\_\_

\_\_\_\_\_




MF05 METAL FINISH Colour: Dark Grey

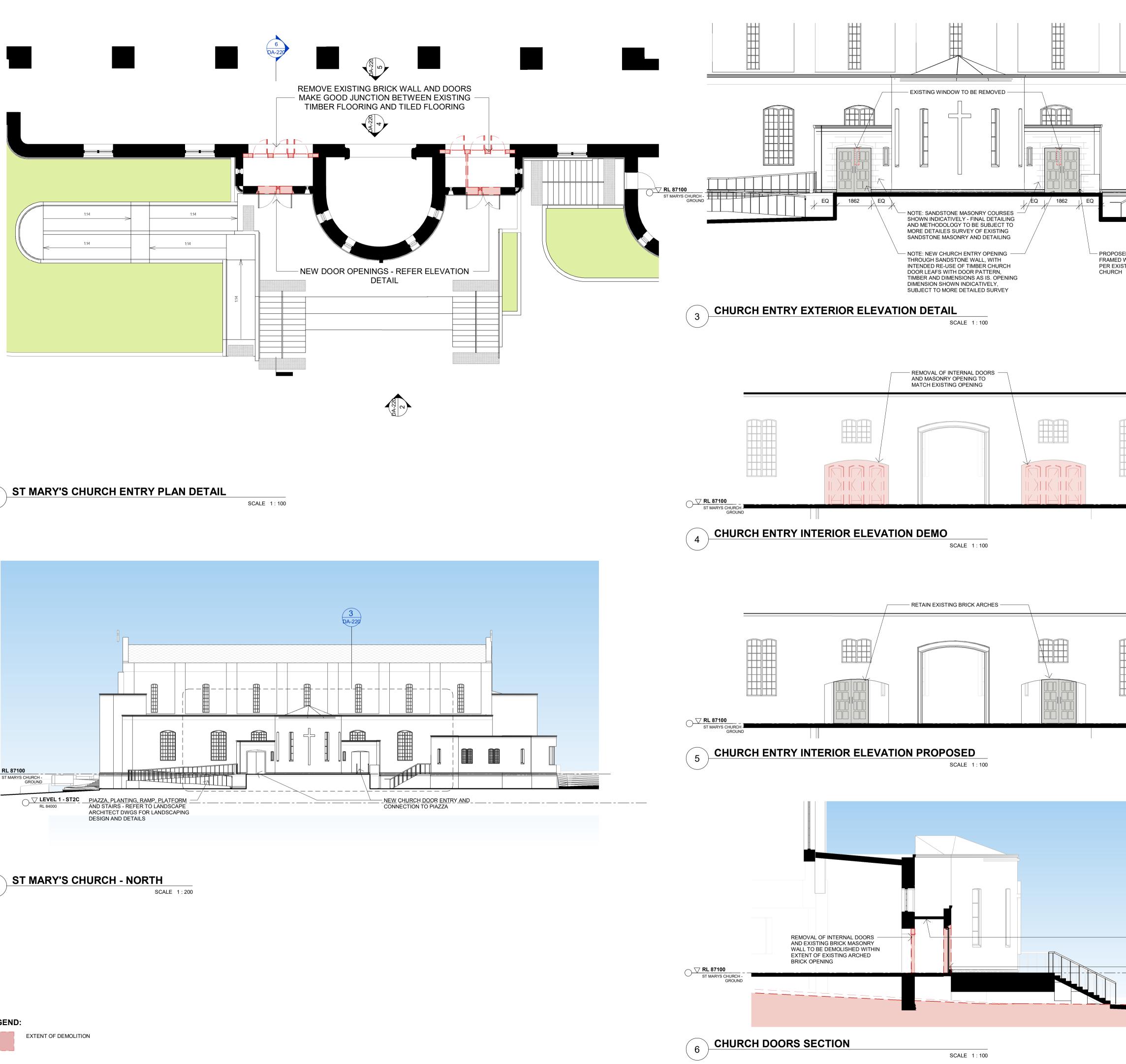


GF01 **GLASS FINISH** Colour: Clear

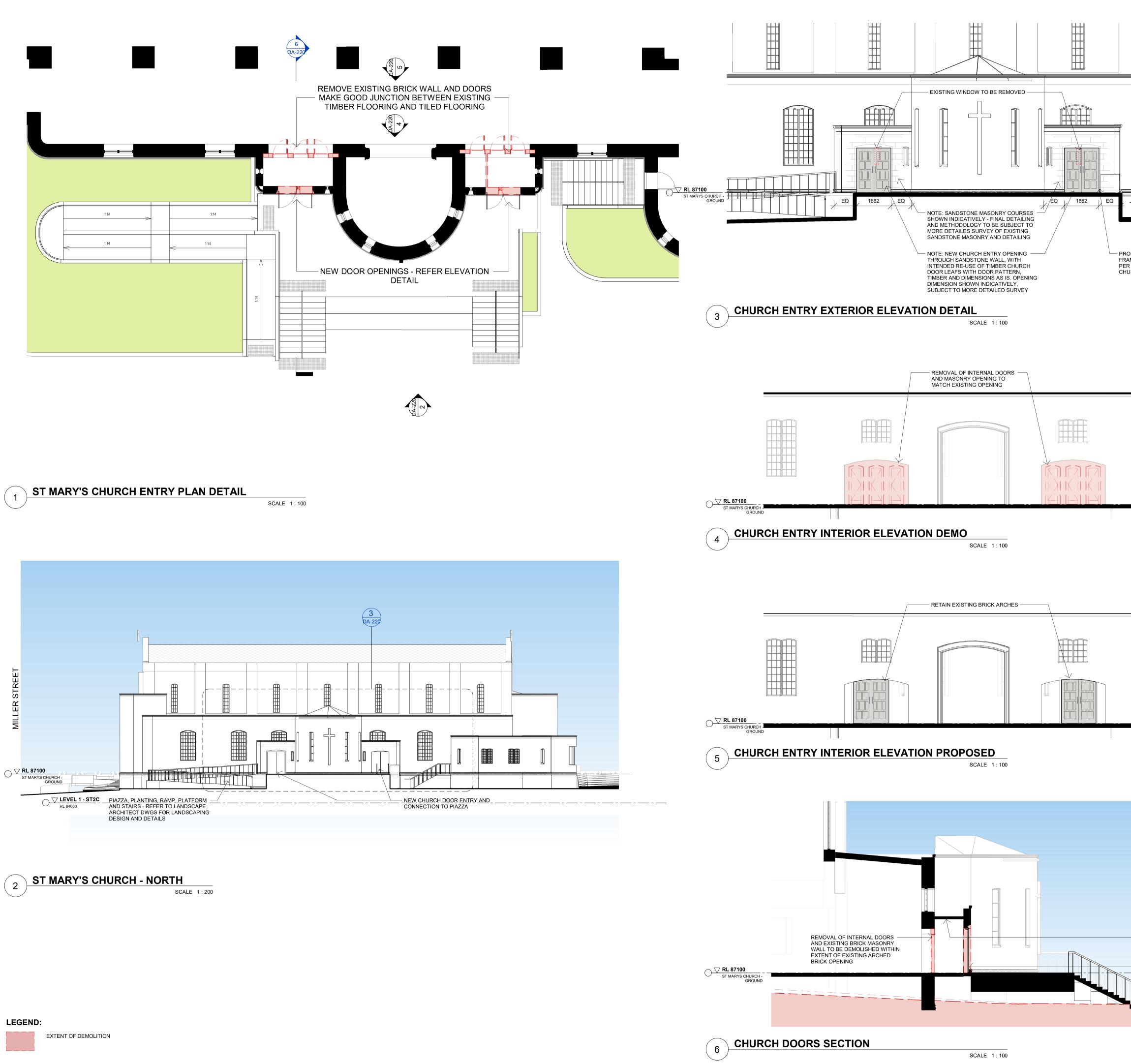


CF01 CONCRETE FINISH

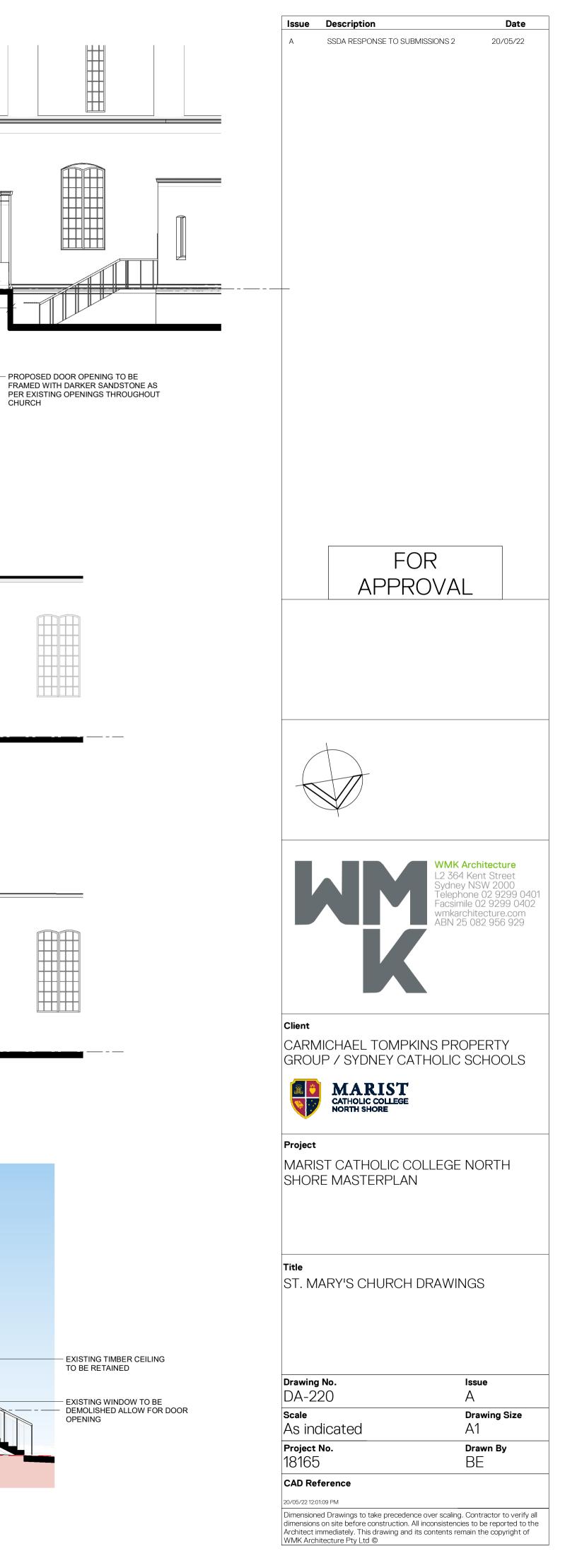


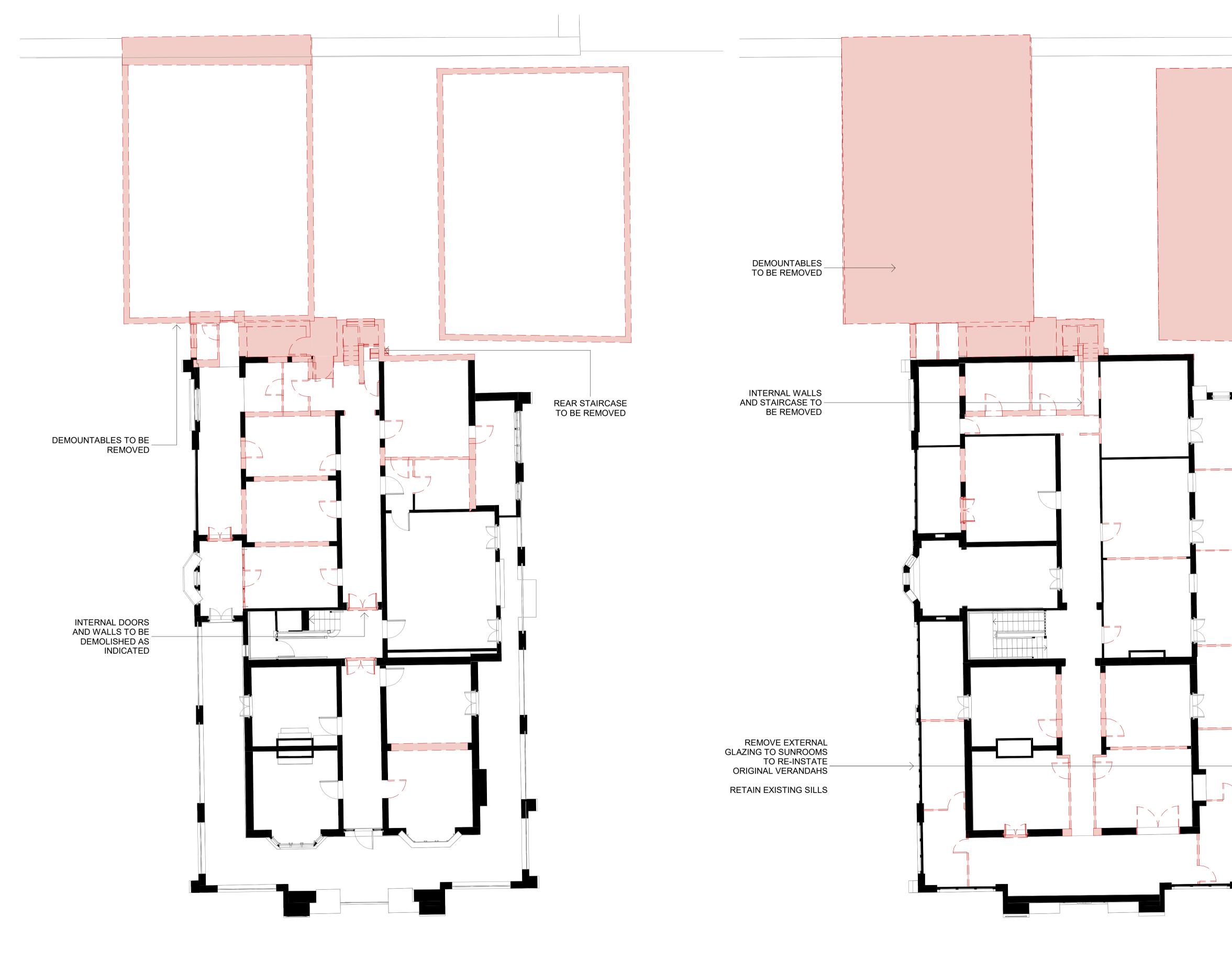













**LEVEL 1 - PARISH CENTRE/CANTEEN - DEMOLITION** 2

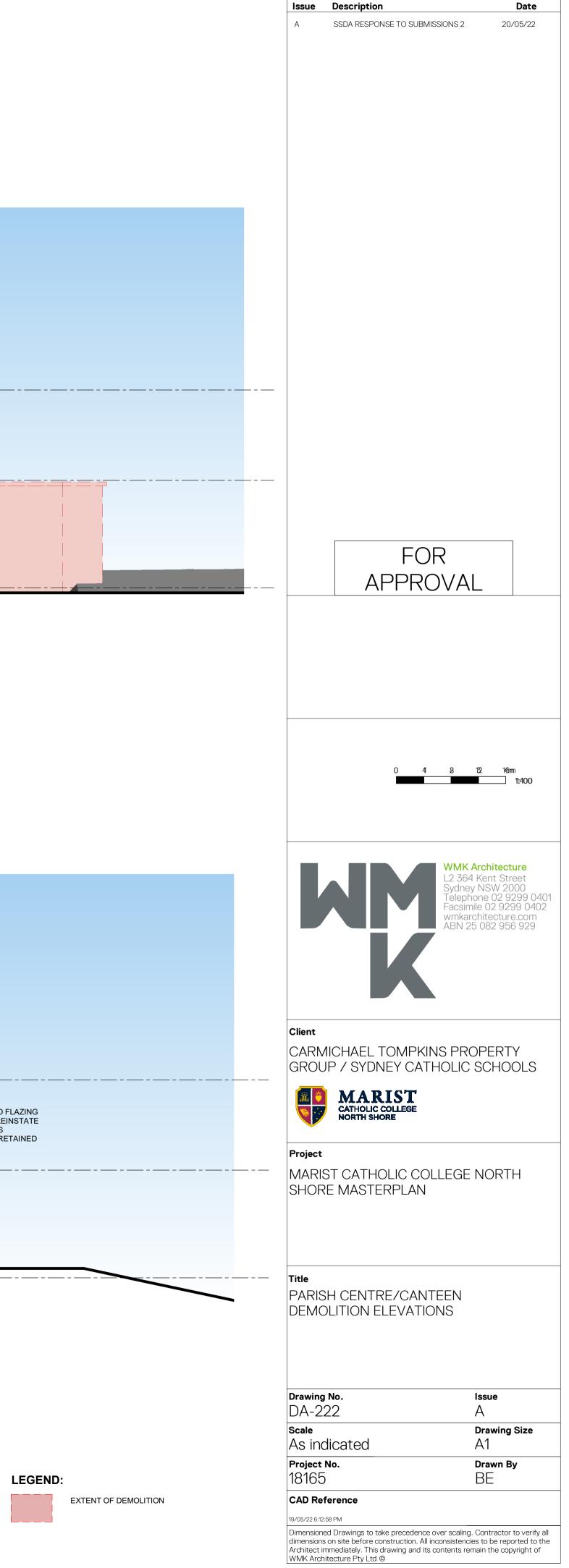


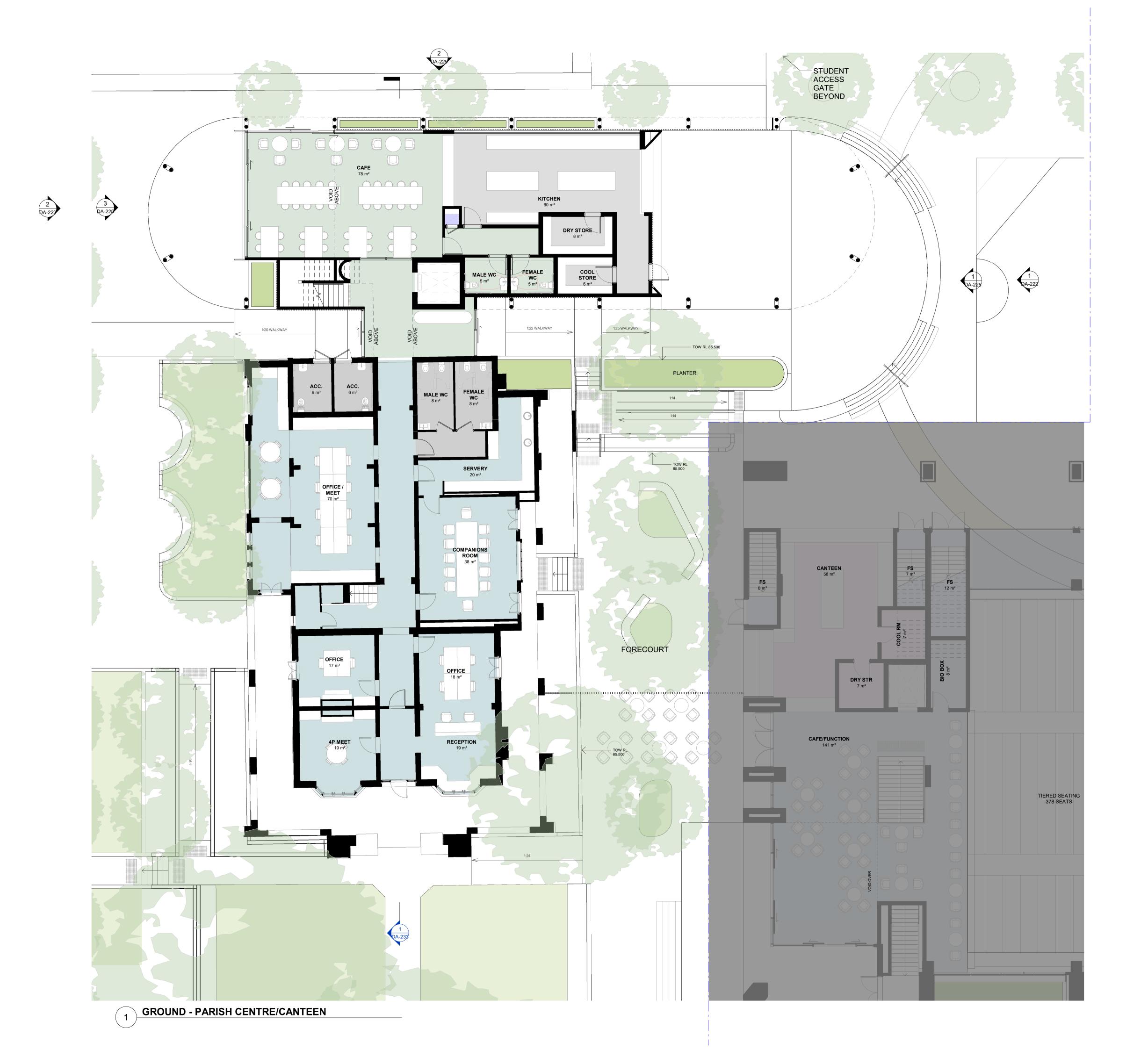





SCALE 1:100












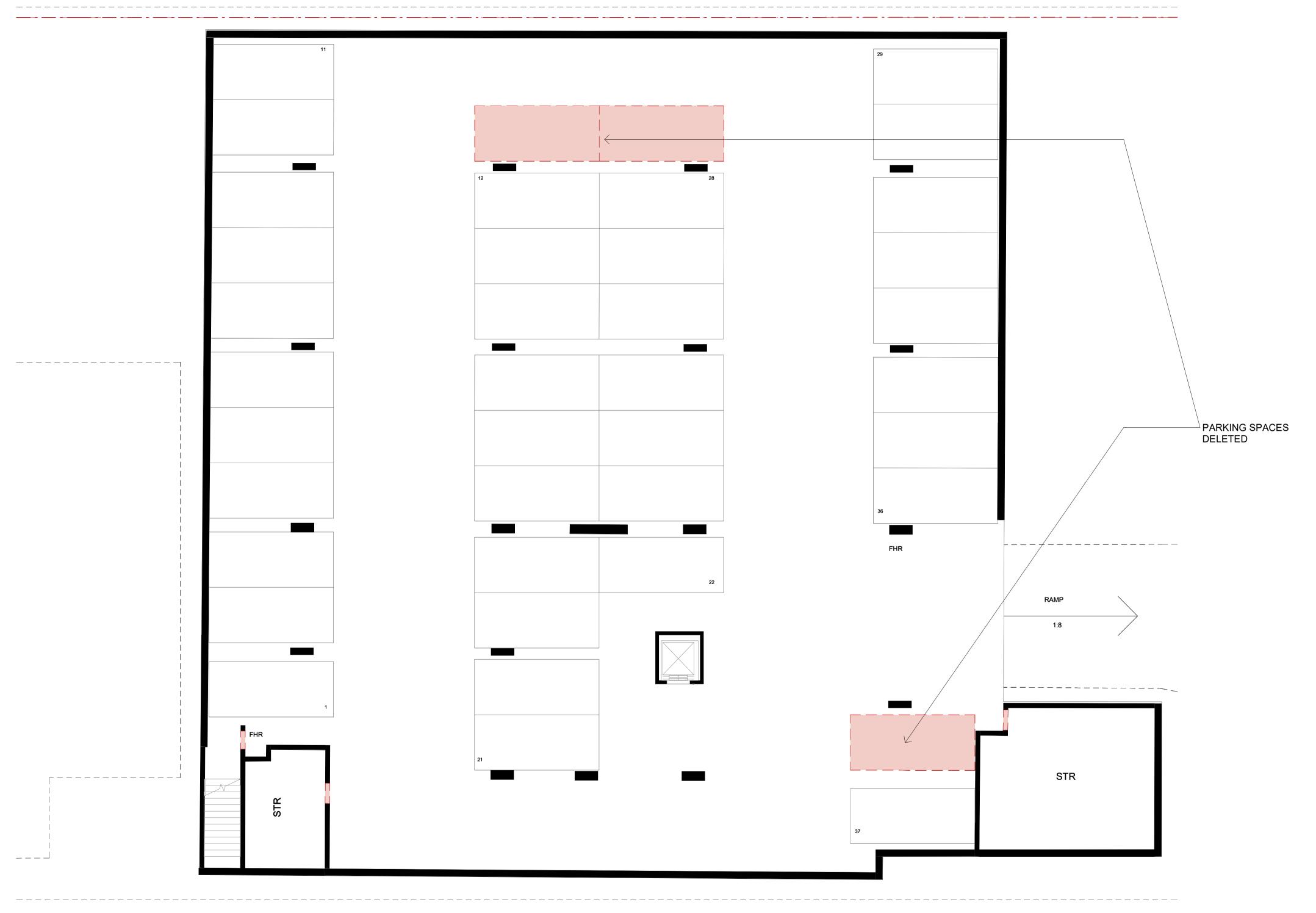








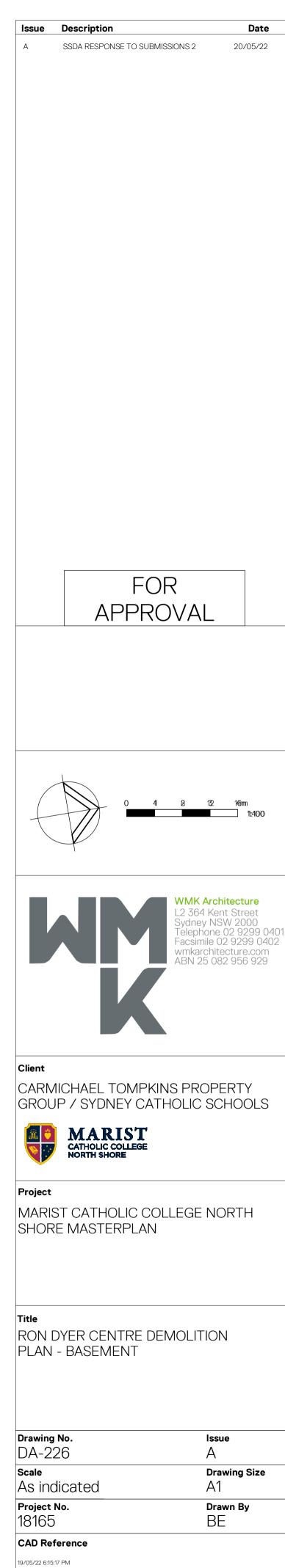


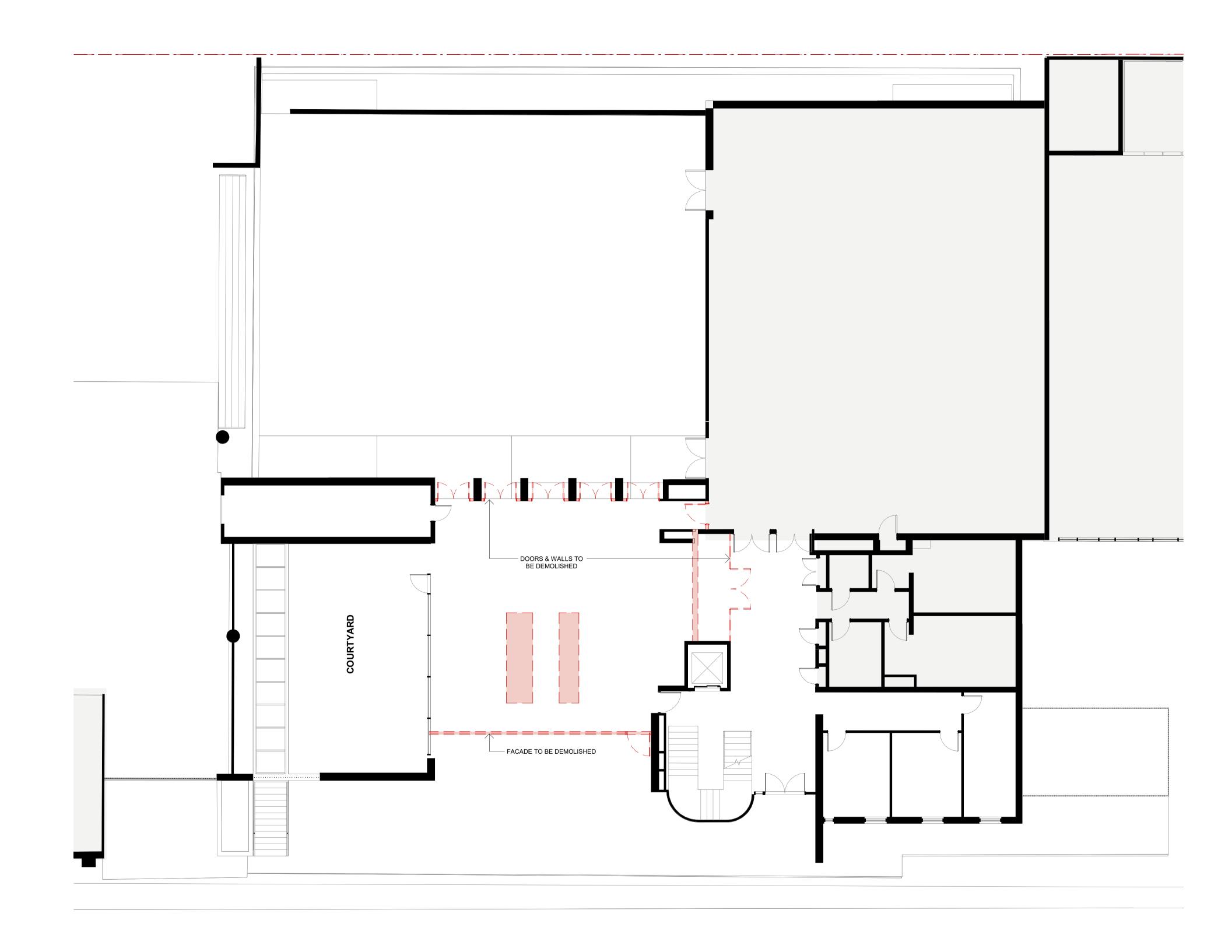


SHARED ZONE ABOVE




EXTENT OF DEMOLITION





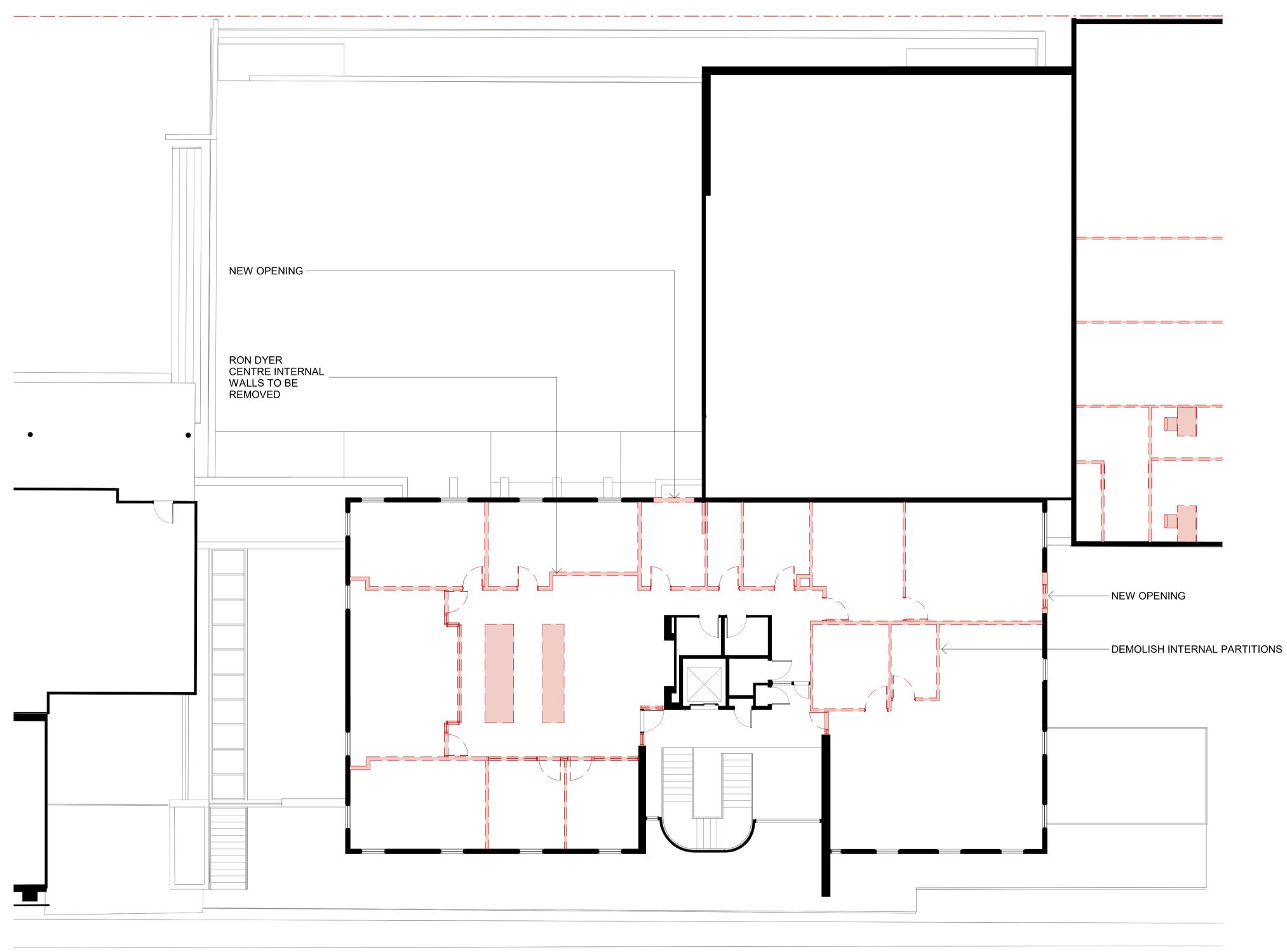
DEMOUNTABLES TO BE DEMOLISHED



LEGEND:

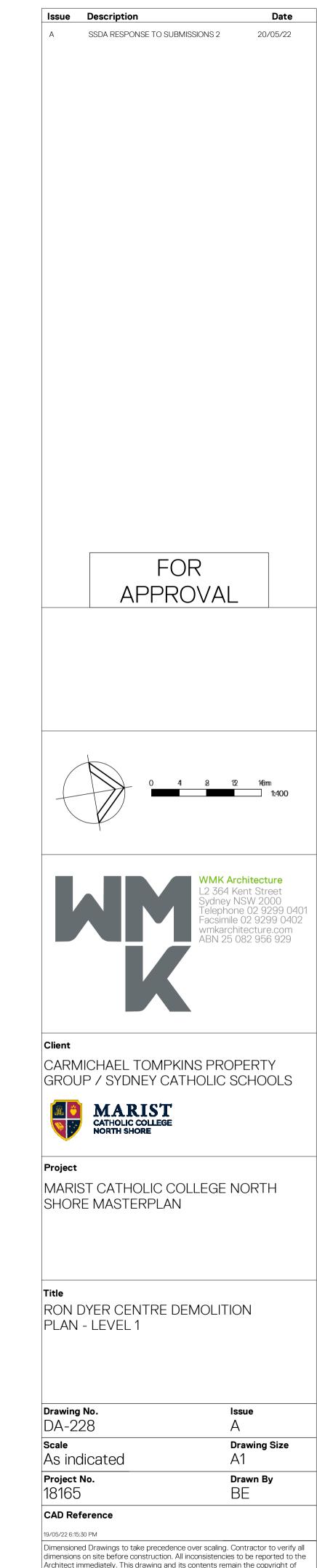
EXTENT OF DEMOLITION



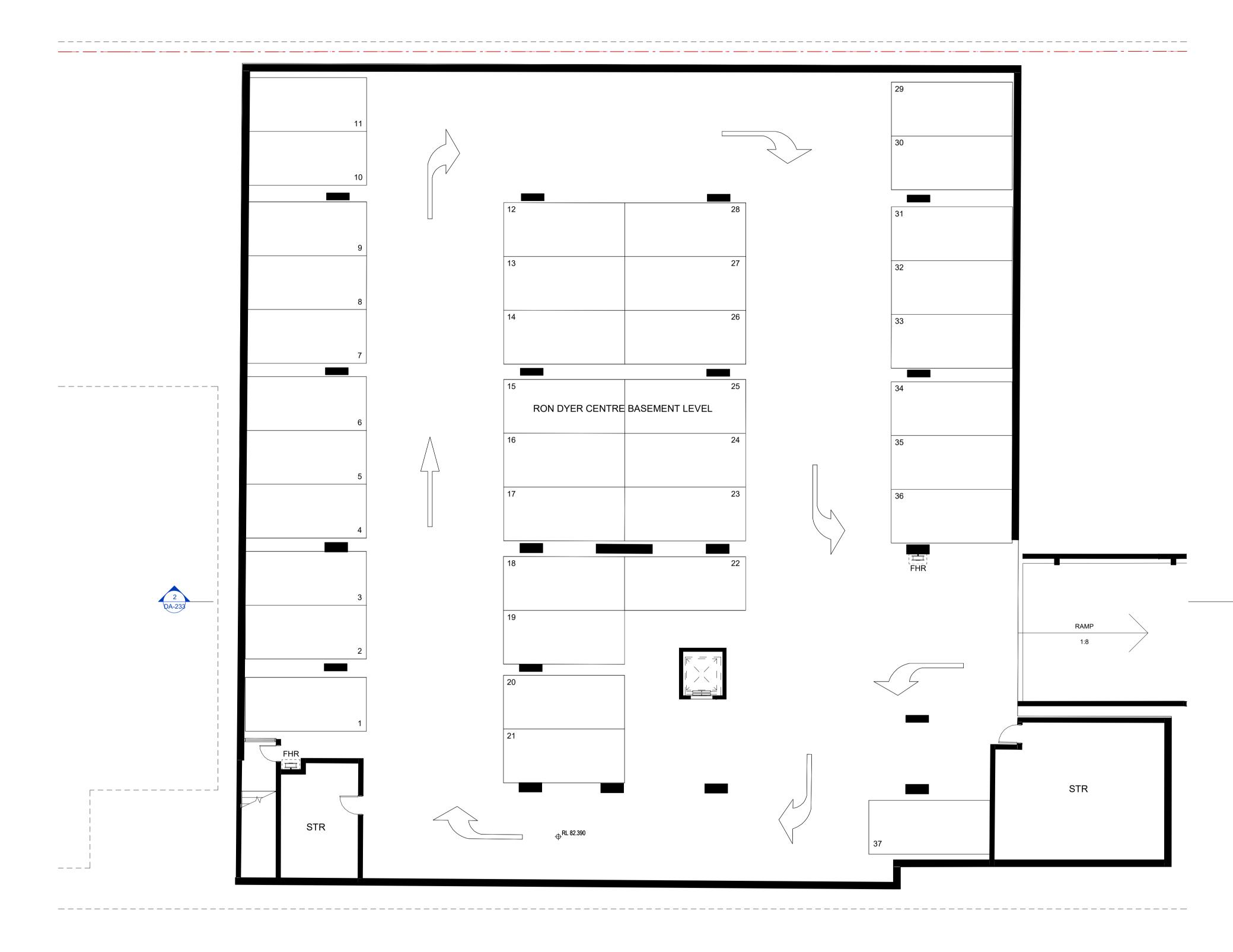


LEGEND:

\_\_\_\_\_




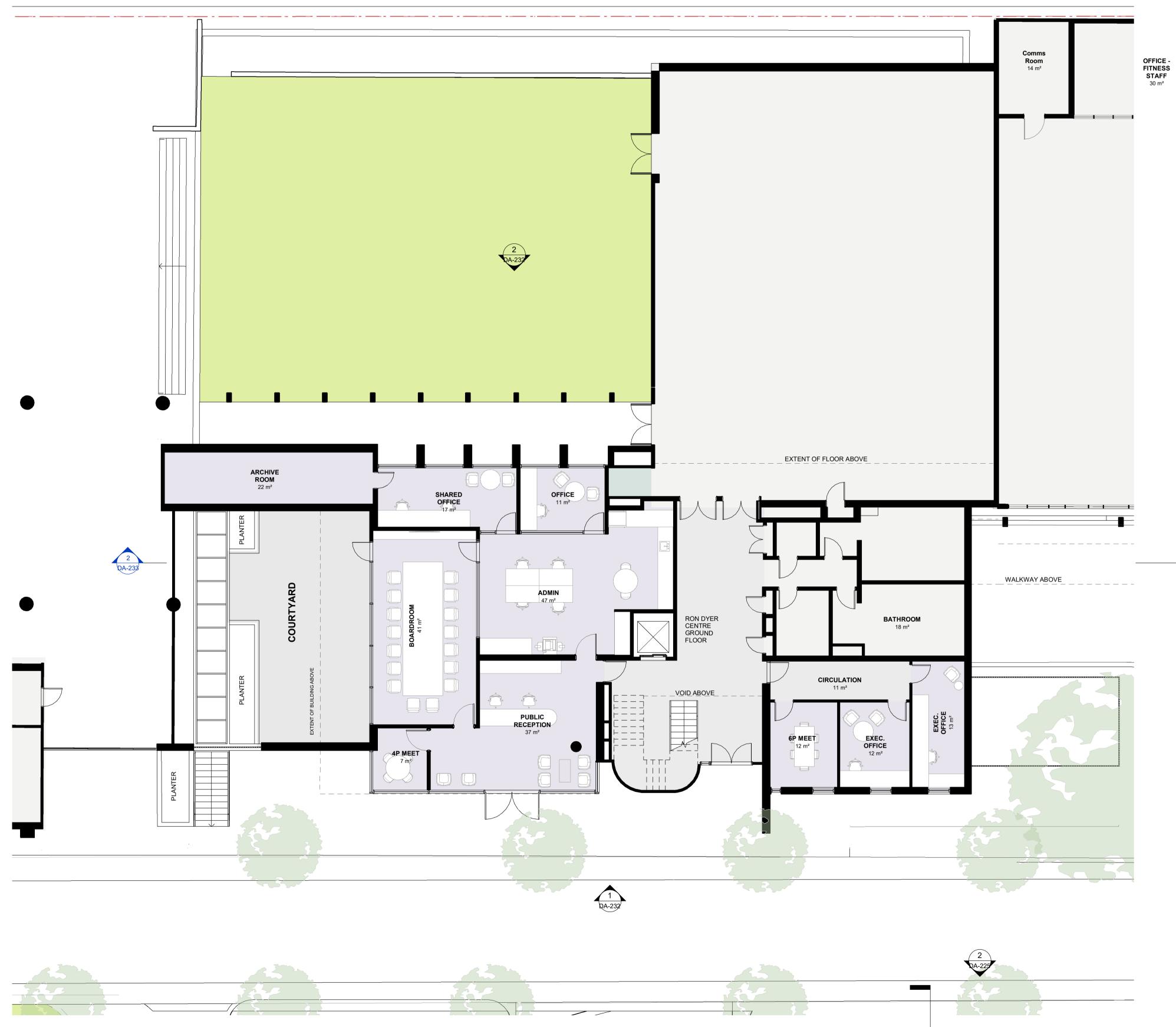
EXTENT OF DEMOLITION

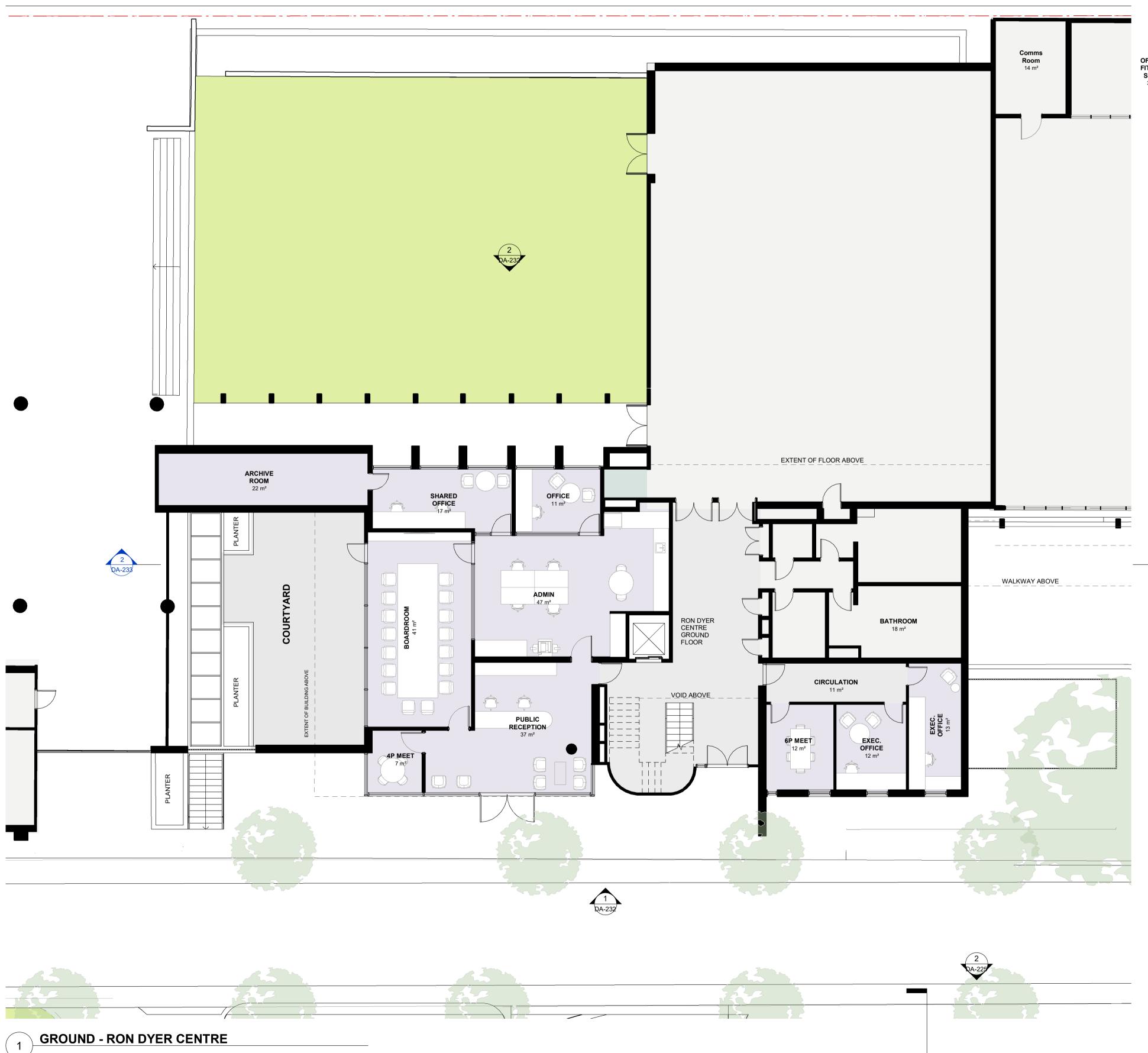


\_\_\_\_\_


SHARED ZONE ABOVE



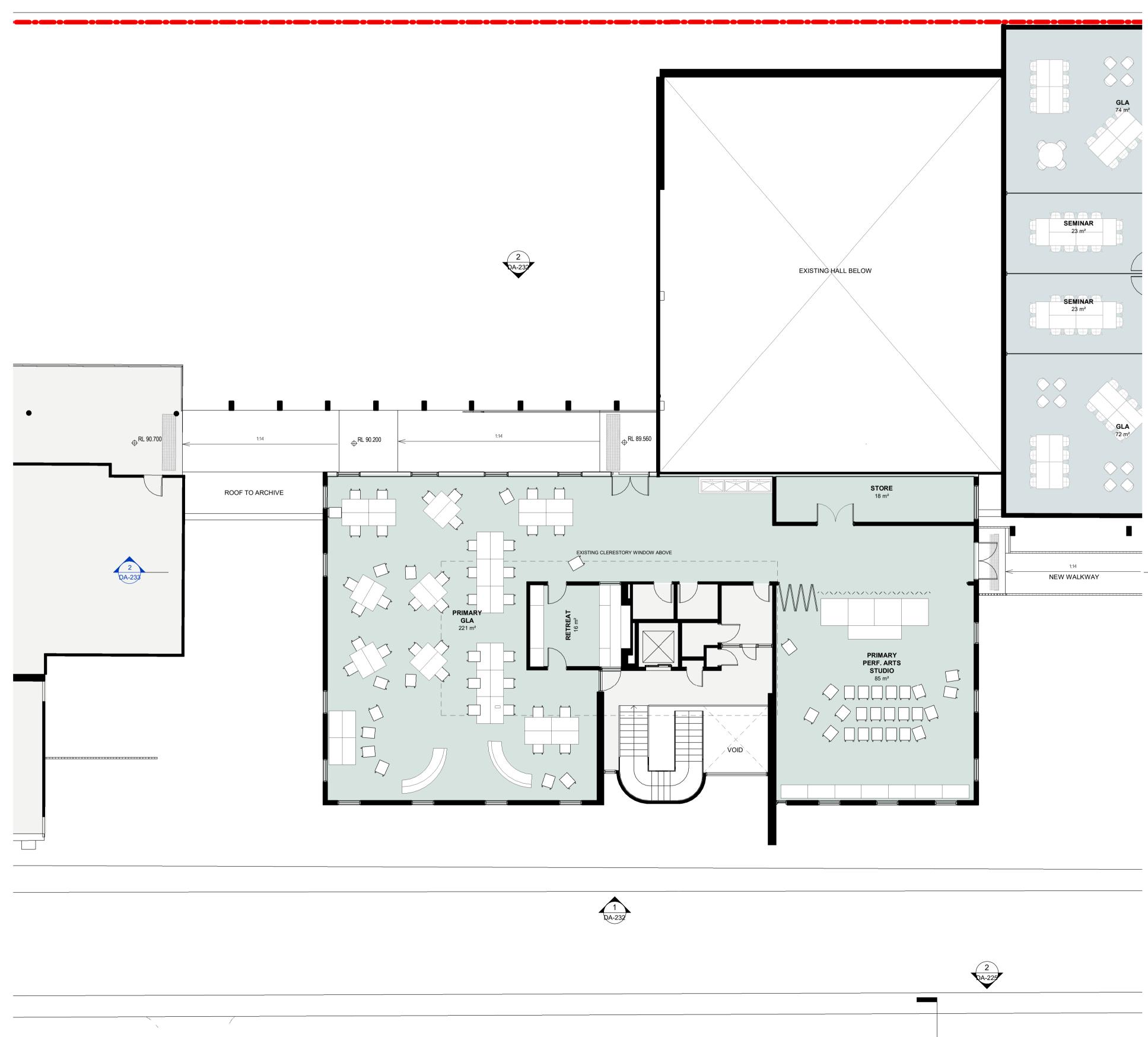





QA-233







QA-233








MF05 METAL FINISH Colour: Dark Grey



GF01 GLASS FINISH Colour: Clear



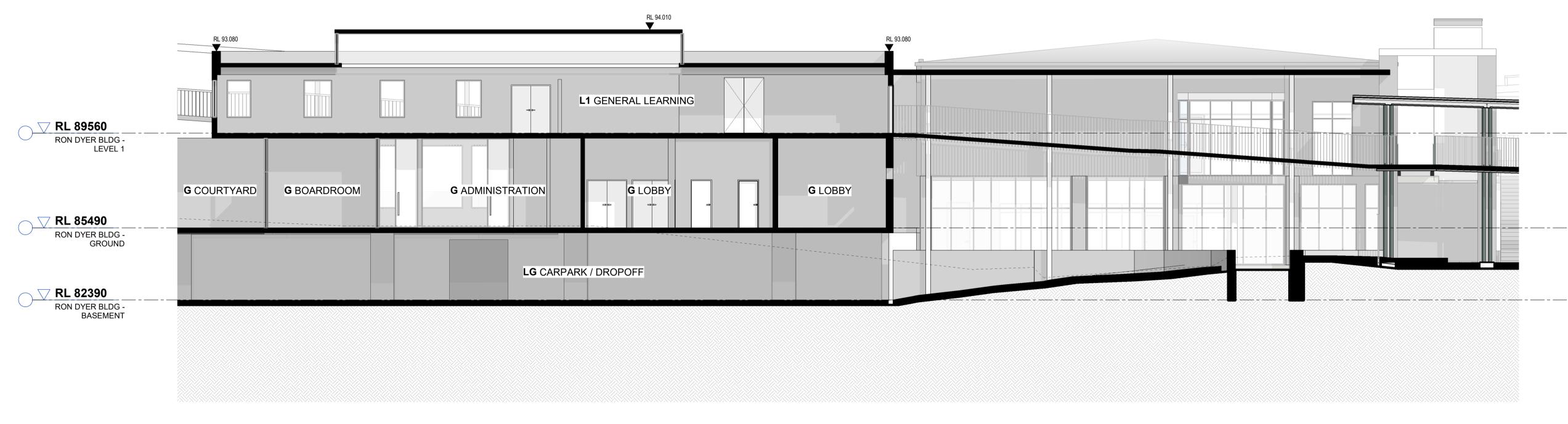
\_ \_\_\_ \_ \_ \_ \_ \_ \_

\_\_\_\_\_

\_ \_ \_ \_




1 PARISH CENTRE SECTION

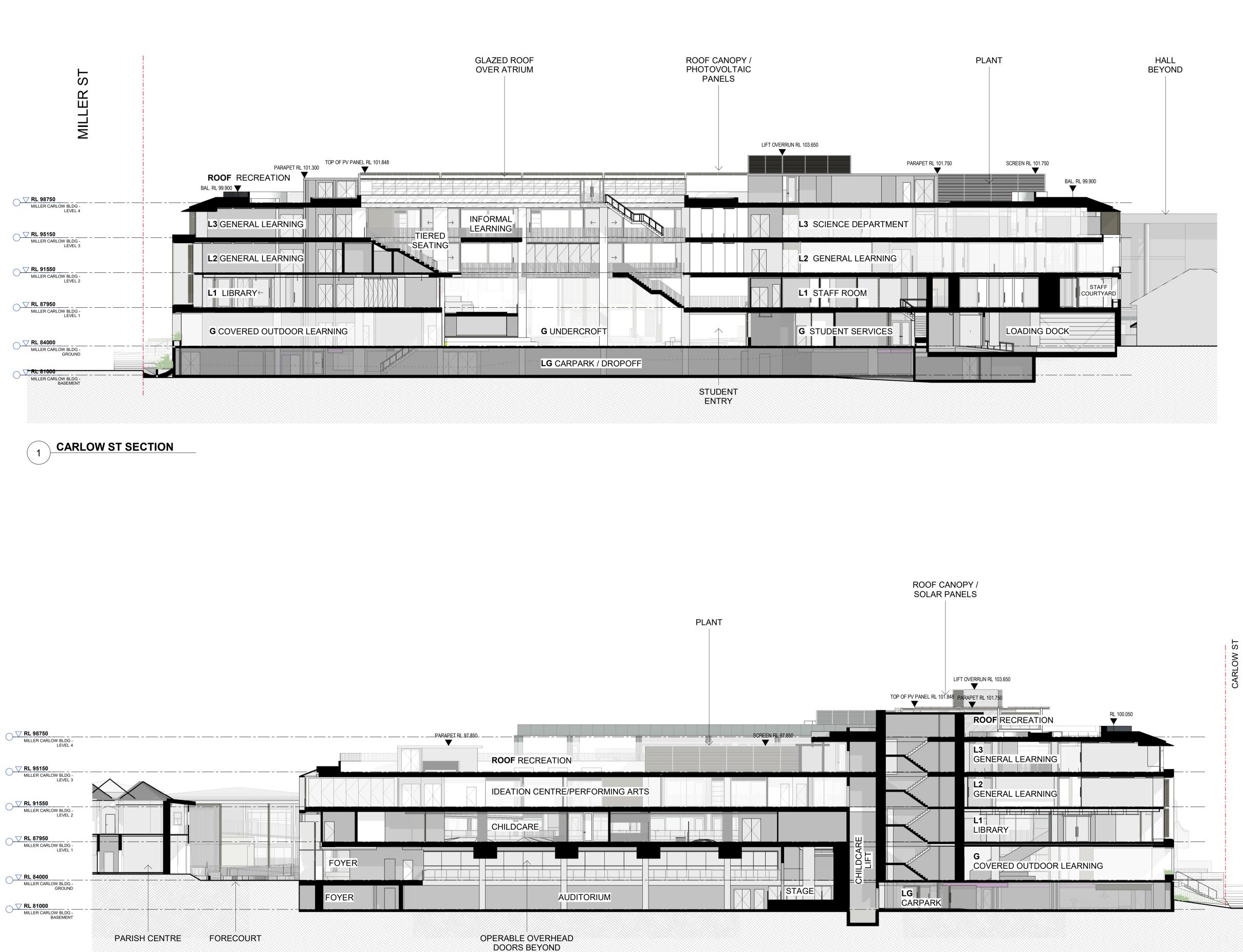




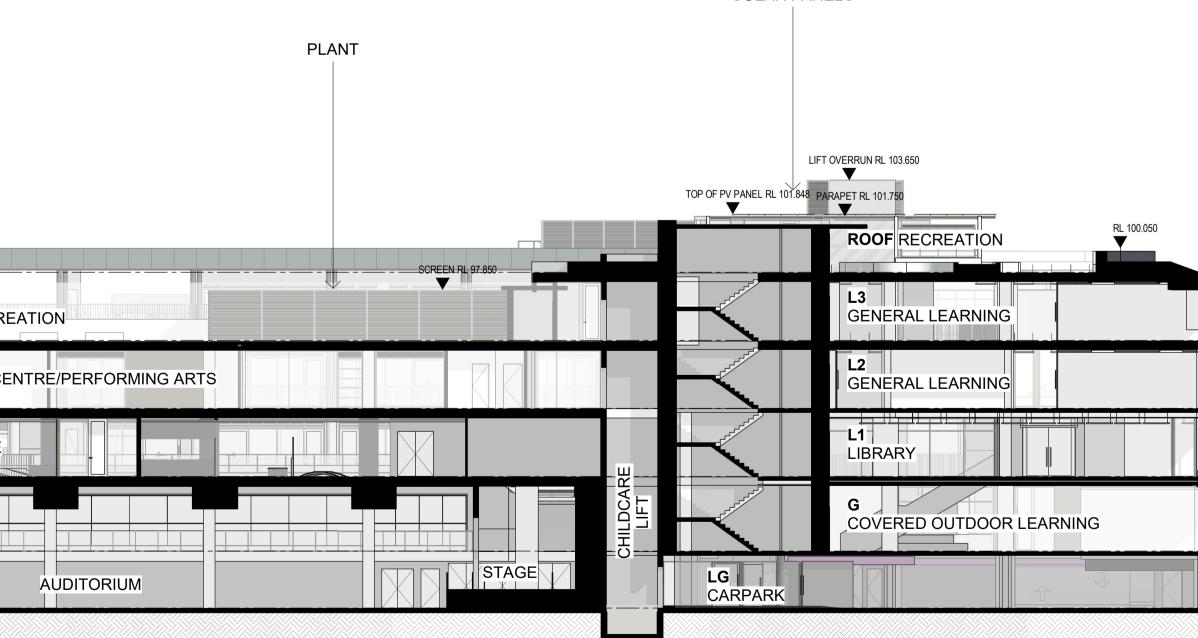
RON DYER CENTRE SECTION




			ROOF RECR
MILLER CARLOW BLDG - LEVEL 3			IDEATION C
MILLER CARLOW BLDG - LEVEL 2			CHILDCARE
MILLER CARLOW BLDG - LEVEL 1		FOYER	
RL 84000         MILLER CARLOW BLDG -         GROUND             RL 81000    MILLER CARLOW BLDG -		FOYER	
BASEMENT	PARISH CENTRE FORECOURT		OPERABLE OV DOORS BEY
2 MILLE			

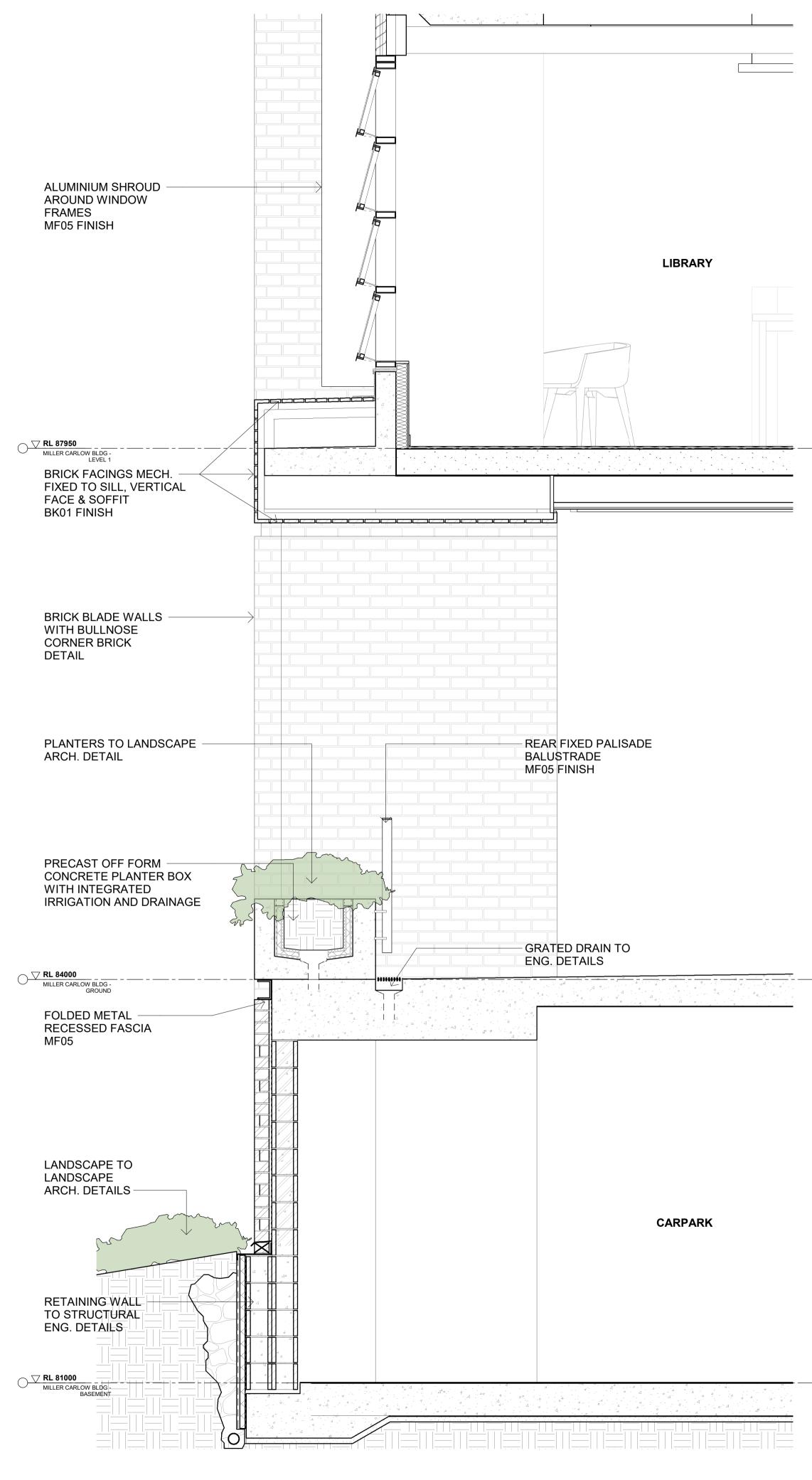








dimensions on site before construction. All inconsistencies to be reported to the Architect immediately. This drawing and its contents remain the copyright of WMK Architecture Pty Ltd ©



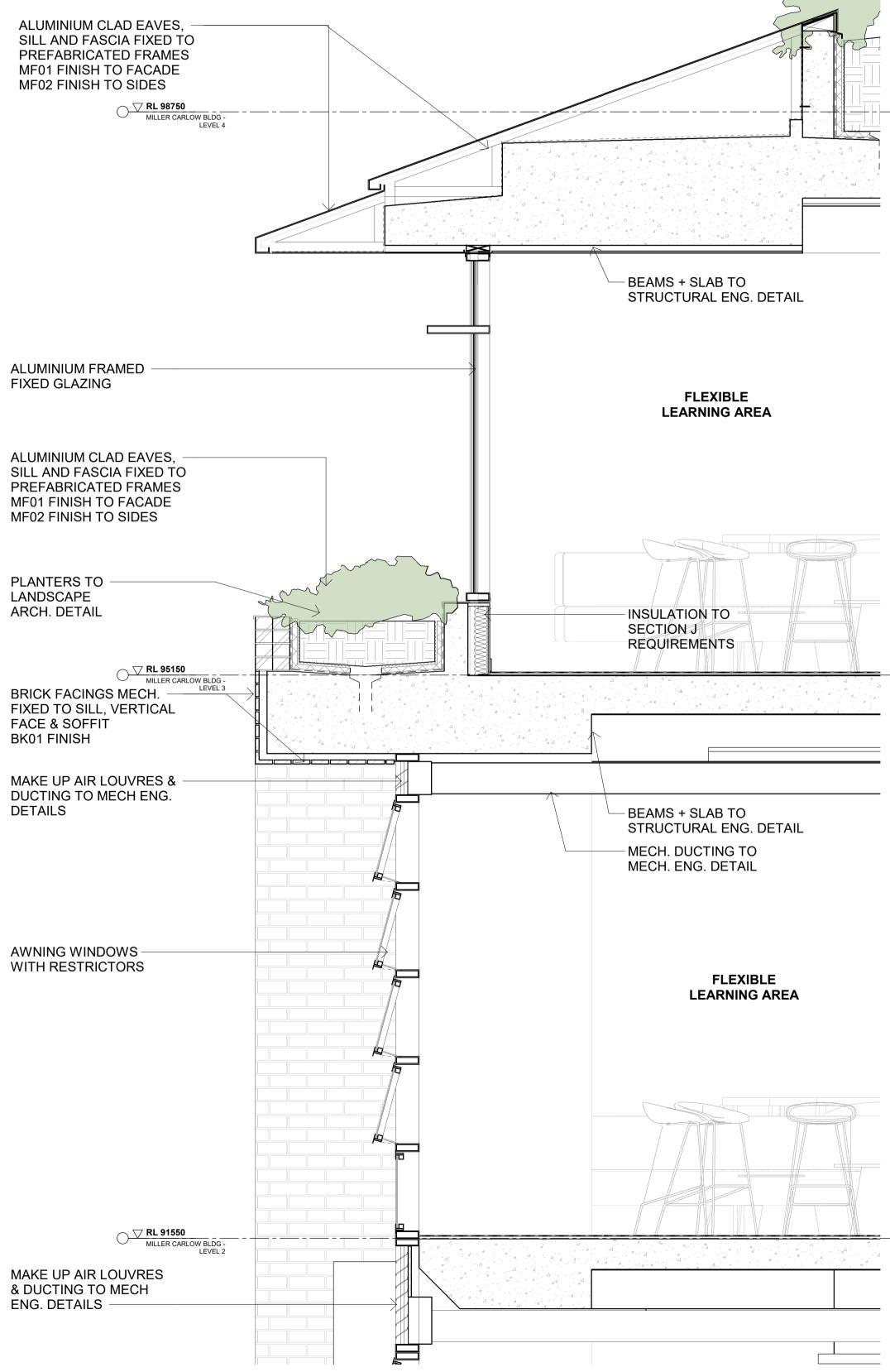
FACADE SECTION - GROUND/BASEMENT TYP DETAIL

1



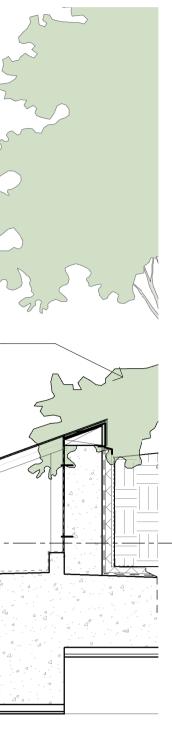
PLANTERS TO LANDSCAPE

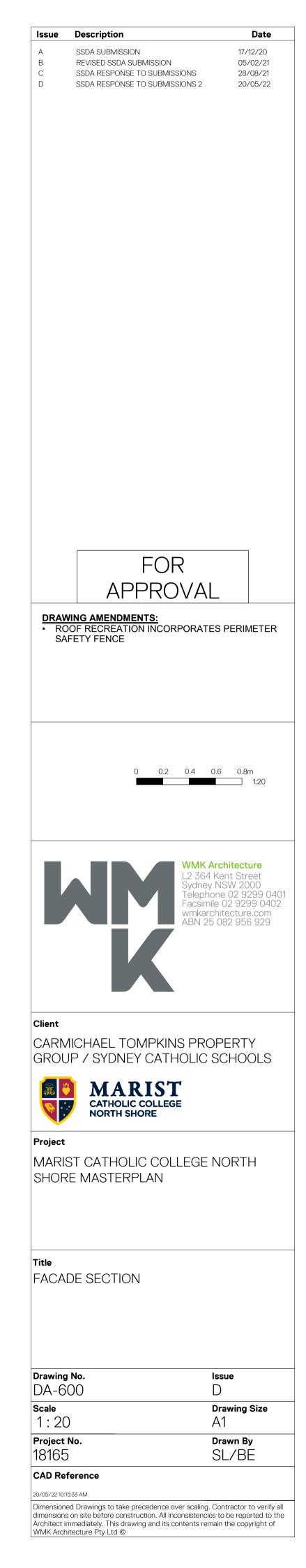
ARCH. DETAIL



FACADE SECTION - LEVEL 2-4 TYP DETAIL

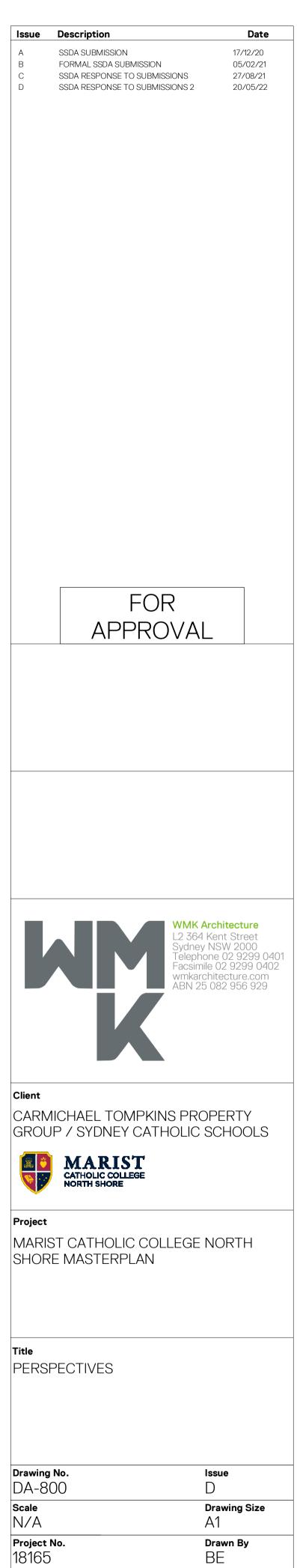
2







Marist College North Shore - 3D Perspective View (Artist's Impression)



CAD Reference

19/05/22 6:19:40 PM



Marist College North Shore - 3D Perspective View (Artist's Impression)

Date Descriptio SSDA SUBMISSION 17/12/20 FORMAL SSDA SUBMISSION 05/02/21 SSDA RESPONSE TO SUBMISSIONS SSDA RESPONSE TO SUBMISSIONS 2 27/08/21 С 20/05/22 FOR APPROVAL /IK Architecture Kent Street W 2000 mkarchitecture.com 3N 25 082 956 929 Client CARMICHAEL TOMPKINS PROPERTY GROUP / SYDNEY CATHOLIC SCHOOLS CATHOLIC COLLEGE NORTH SHORE Project MARIST CATHOLIC COLLEGE NORTH SHORE MASTERPLAN


Title PERSPECTIVES

Drawing No.IssueDA-801DScaleDrawing SizeN/AA1Project No.Drawn By18165BECAD Reference

19/05/22 6:19:46 PM



Marist College North Shore - 3D Perspective View (Artist's Impression)

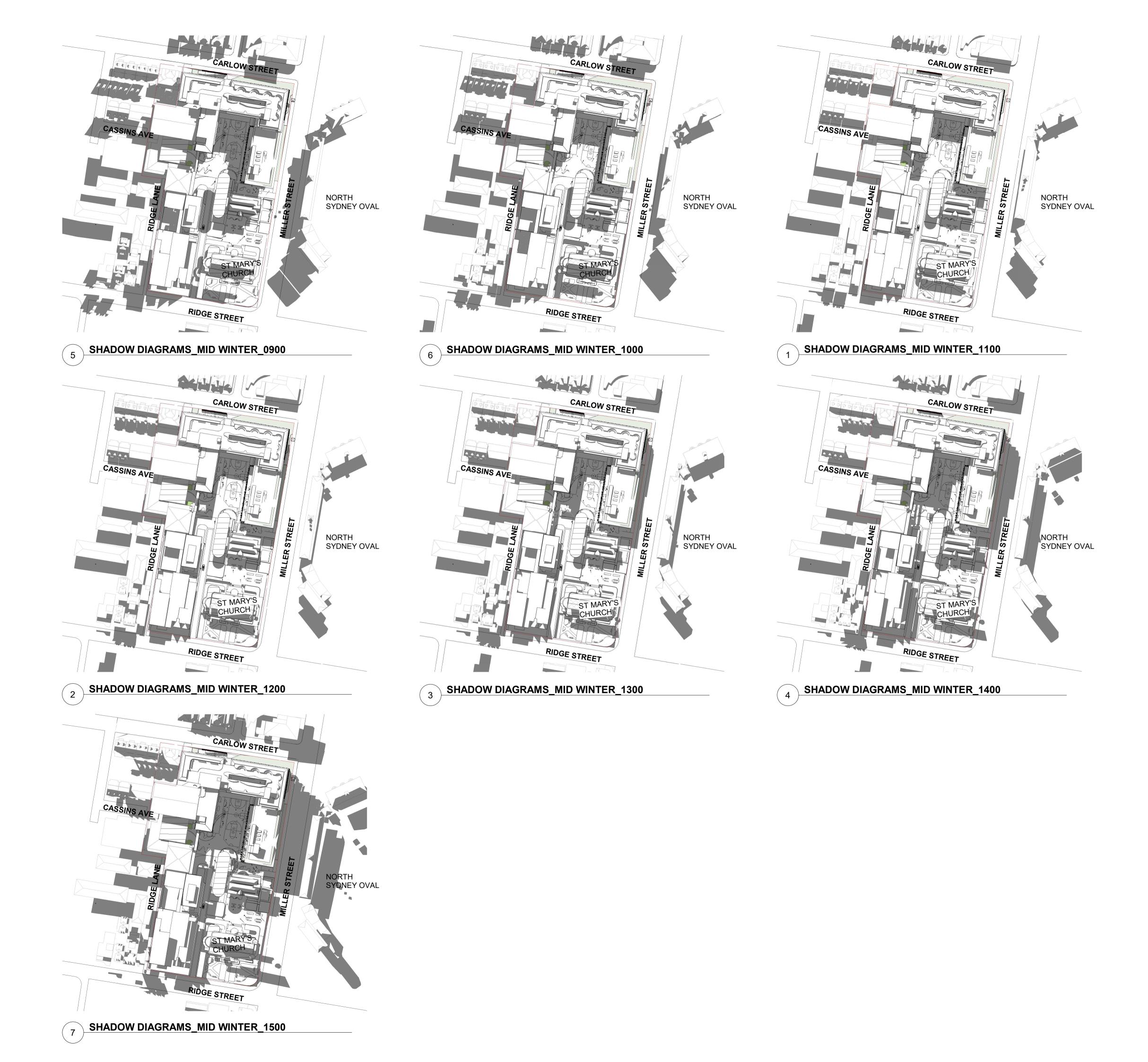


**CAD Reference** 19/05/22 6:19:52 PM

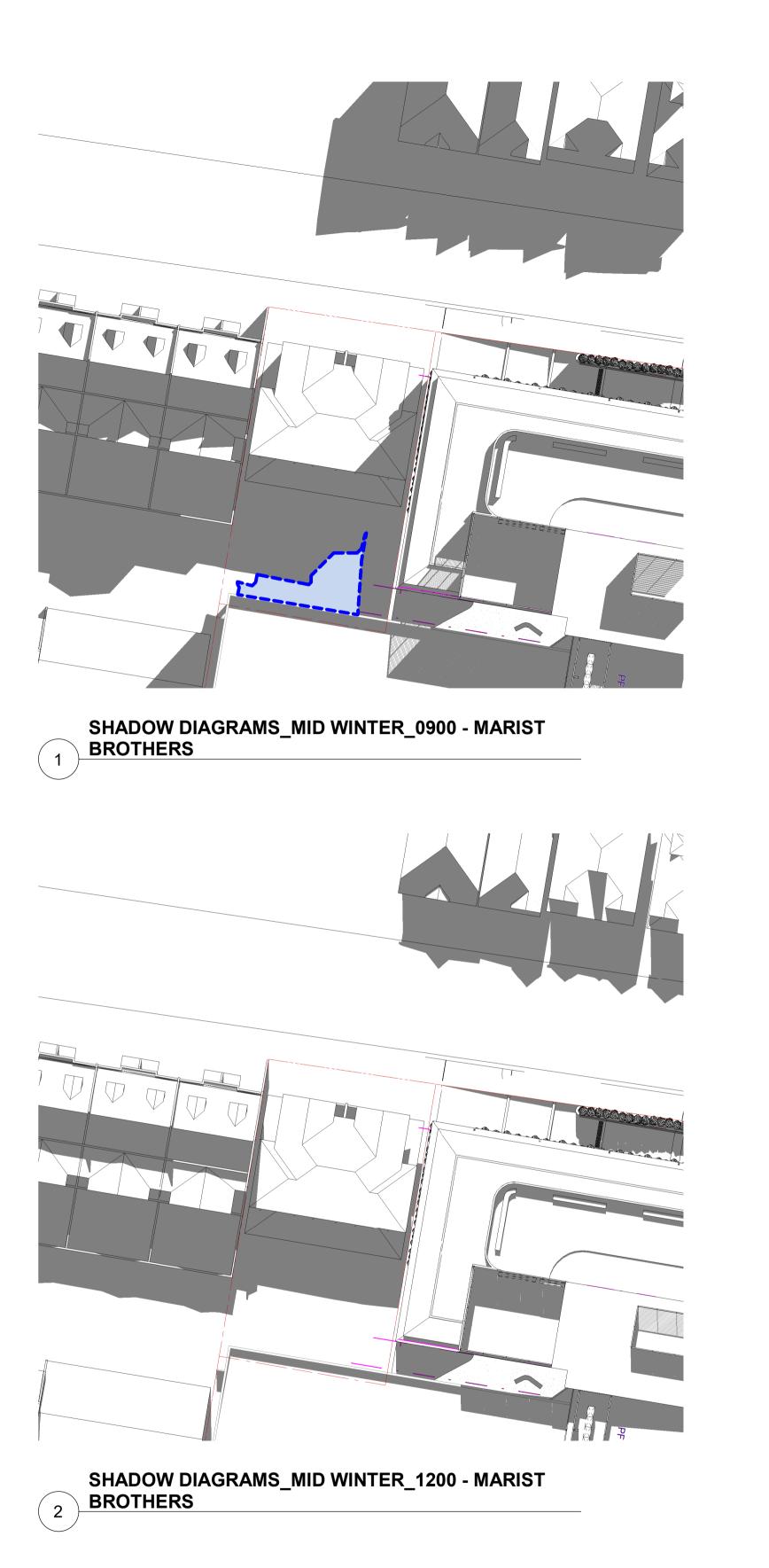
**Project No.** 18165

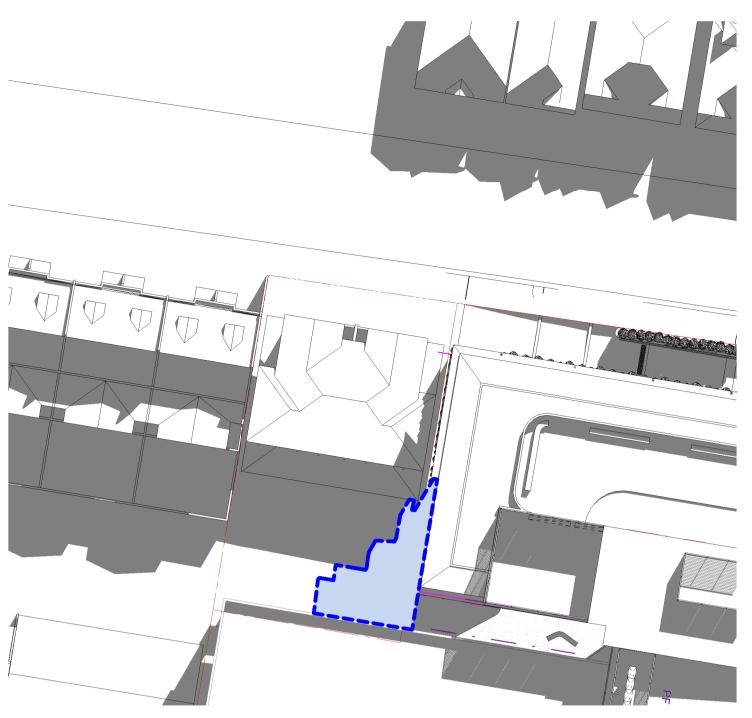
Dimensioned Drawings to take precedence over scaling. Contractor to verify all dimensions on site before construction. All inconsistencies to be reported to the Architect immediately. This drawing and its contents remain the copyright of WMK Architecture Pty Ltd ©

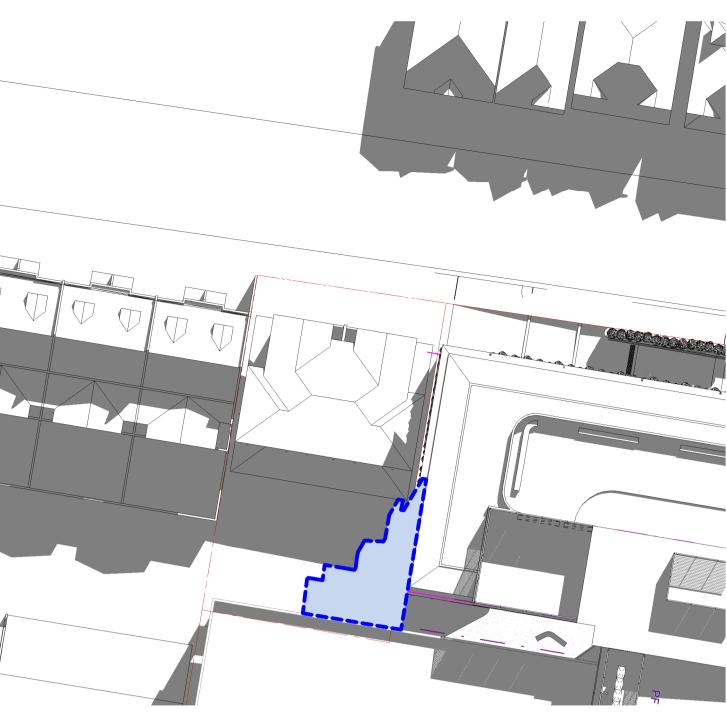
**Drawn By** BE






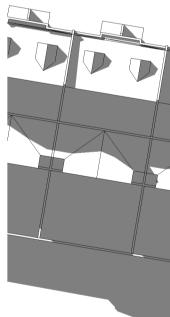


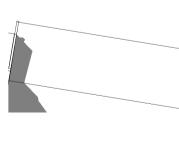






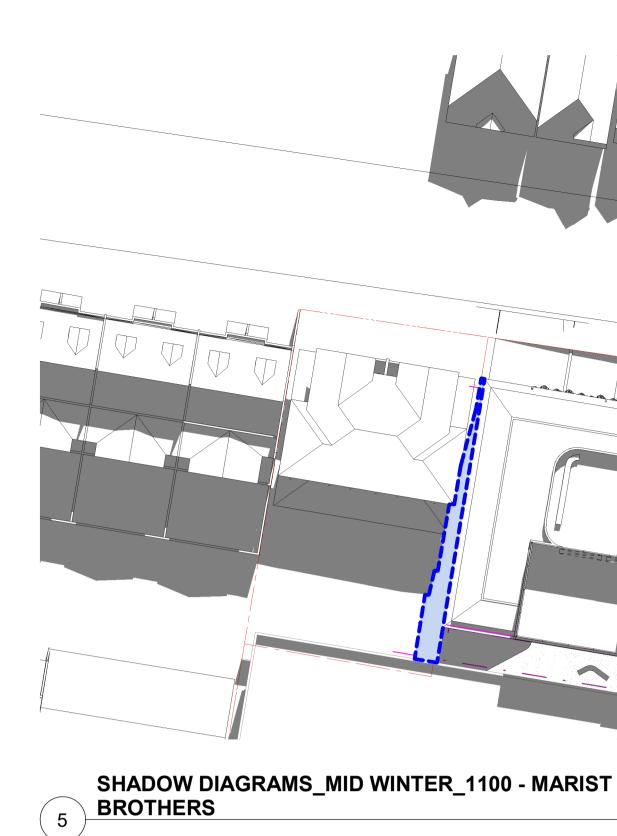






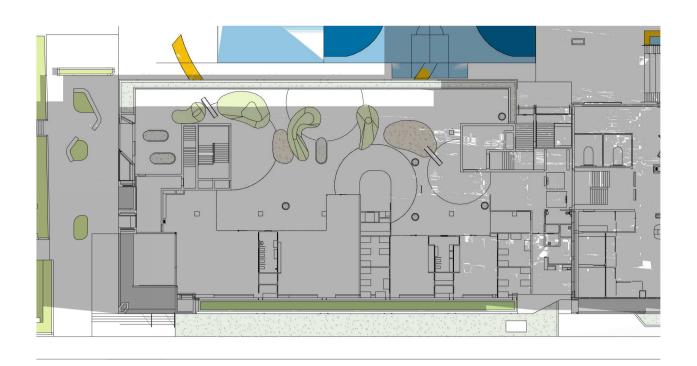
BROTHERS (3)

SHADOW DIAGRAMS\_MID WINTER\_1000 - MARIST

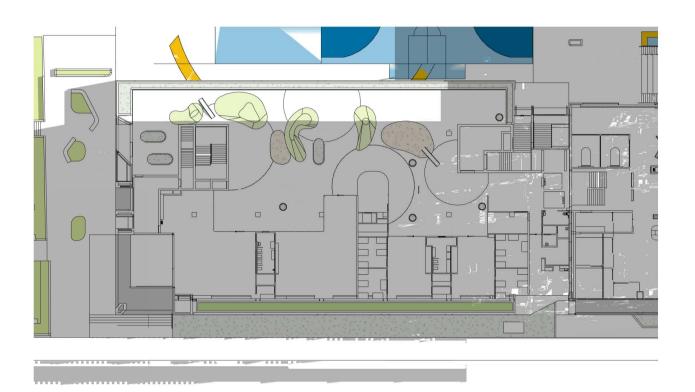


SHADOW DIAGRAMS\_MID WINTER\_1500 - MARIST

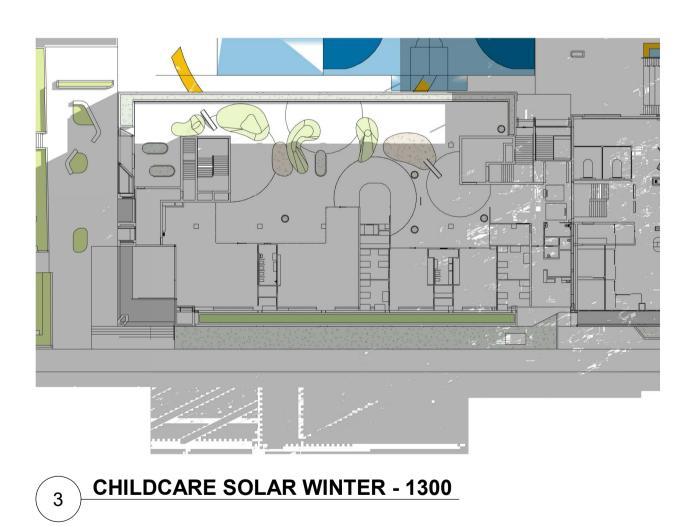








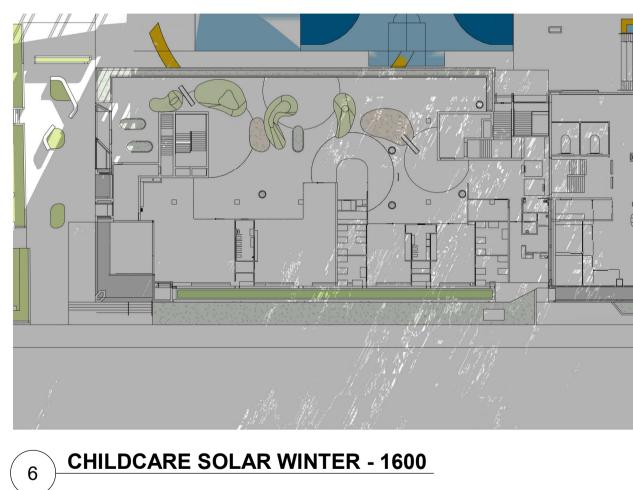
2 CHILDCARE SOLAR WINTER - 1200








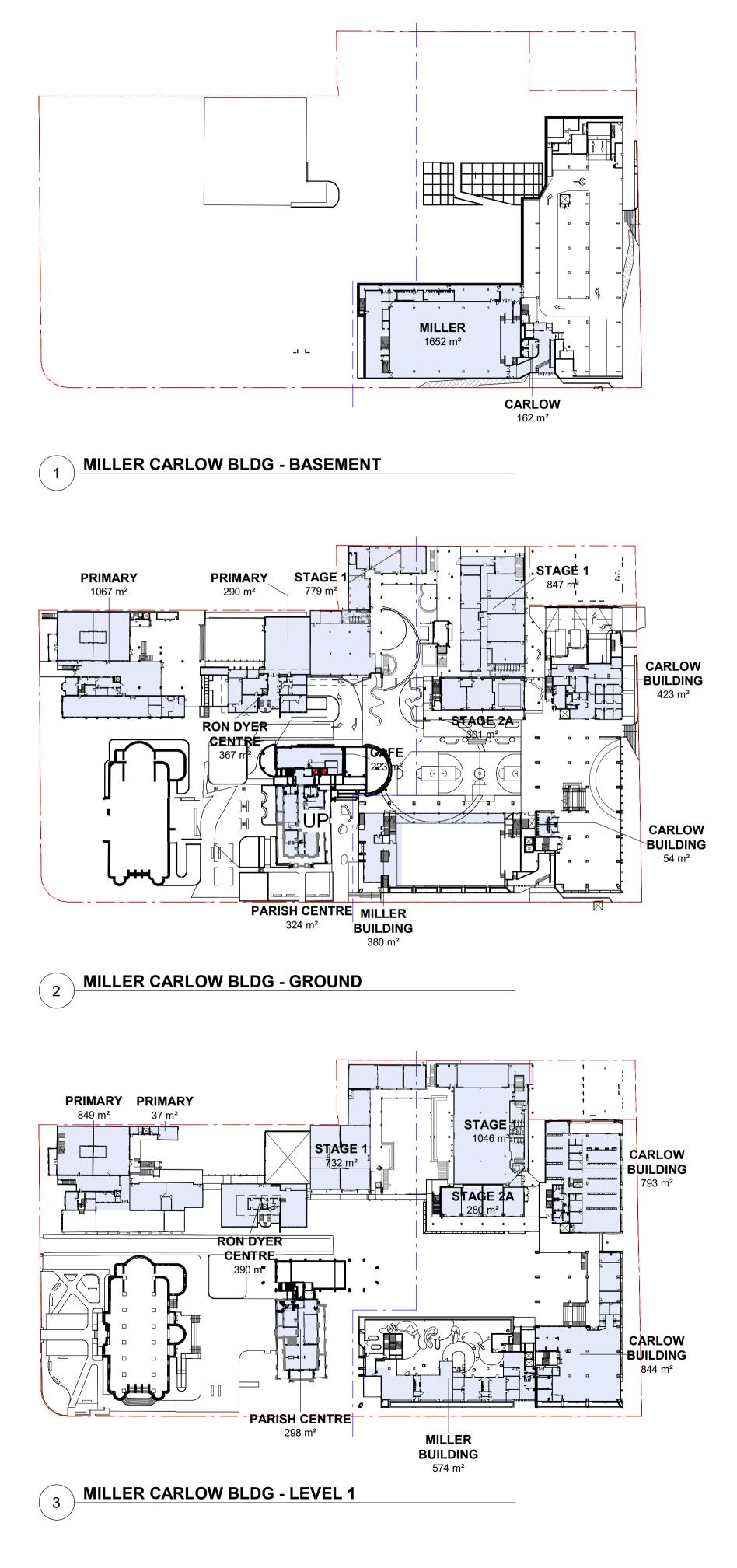




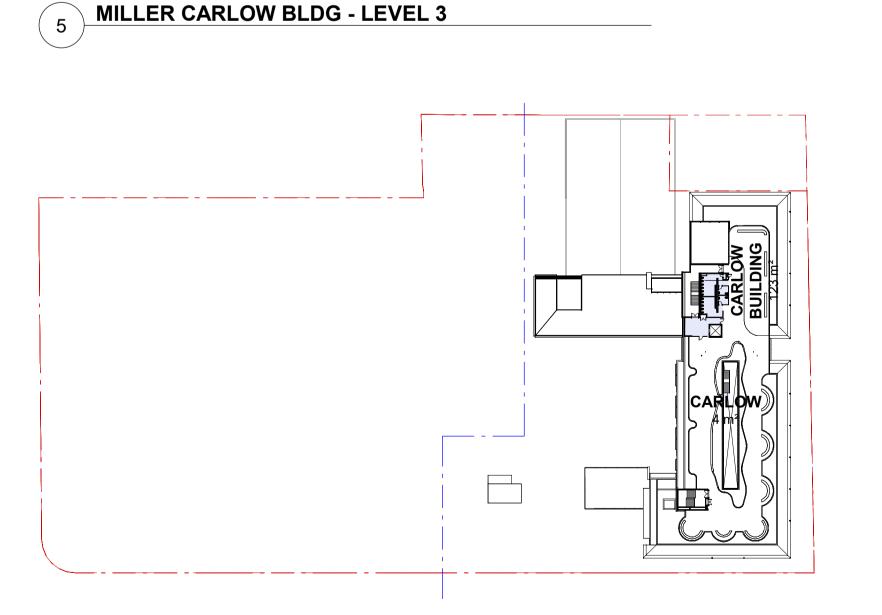
4 CHILDCARE SOLAR WINTER - 1400

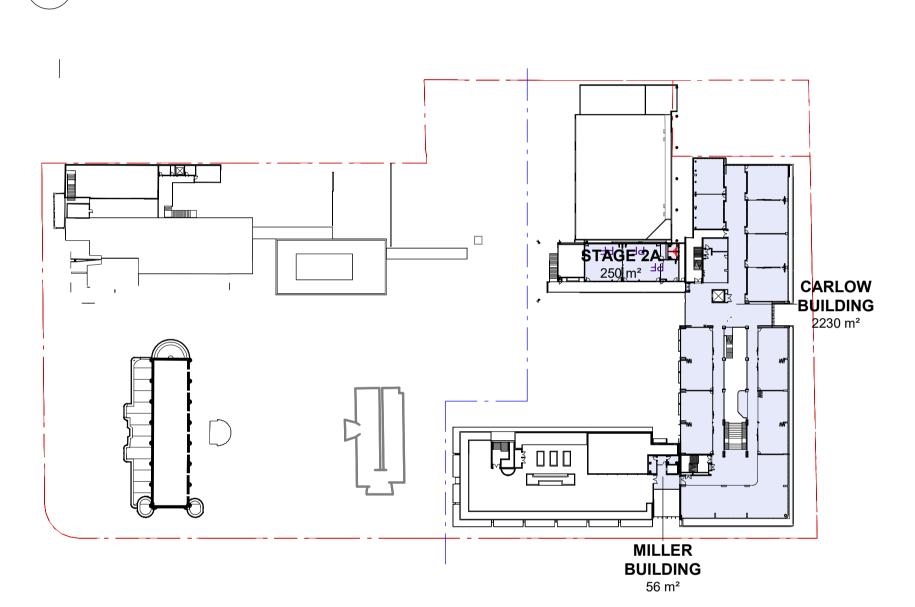
8 CHILDCARE SOLAR WINTER - 1500





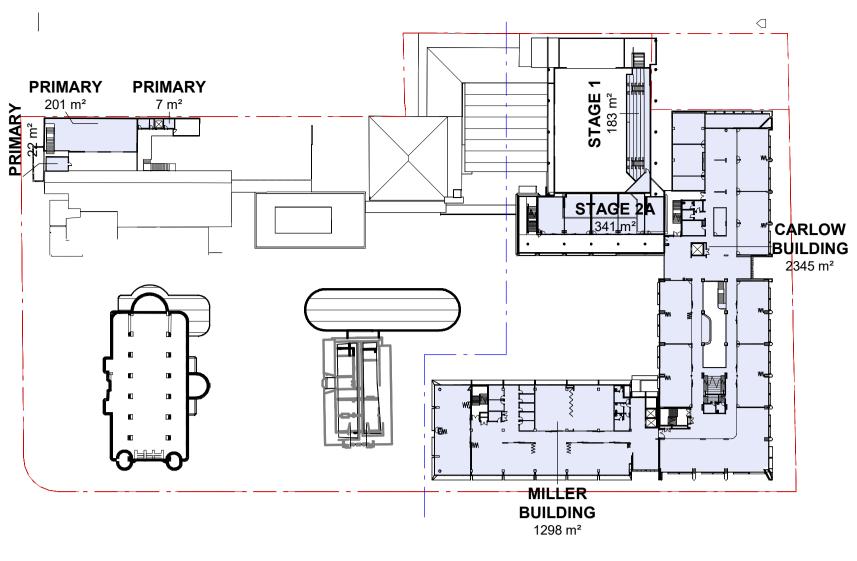






## MILLER CARLOW BLDG - LEVEL 2

4



## Name MILLER CARLOW BLDG - BAS CARLOW MILLER MILLER CARLOW BLDG - GR CAFE CARLOW BUILDING CARLOW BUILDING MILLER BUILDING PARISH CENTRE PRIMARY PRIMARY RON DYER CENTRE STAGE 1 STAGE 1 STAGE 2A MILLER CARLOW BLDG - LE CARLOW BUILDING CARLOW BUILDING MILLER BUILDING PARISH CENTRE PRIMARY PRIMARY RON DYER CENTRE STAGE 1 STAGE 1 STAGE 2A MILLER CARLOW BLDG - LE CARLOW BUILDING MILLER BUILDING PRIMARY PRIMARY PRIMARY

STAGE 1 STAGE 2A MILLER CARLOW BLDG - LE CARLOW BUILDING

MILLER BUILDING STAGE 2A

MILLER CARLOW BLDG - LEVEL 4 CARLOW CARLOW BUILDING

Grand total

Dimensioned Drawings to take precedence over scaling. Contractor to verify all dimensions on site before construction. All inconsistencies to be reported to the Architect immediately. This drawing and its contents remain the copyright of WMK Architecture Pty Ltd ©

GFA DIAGRAMS Drawing No. lssue DA-1000 D Scale Drawing Size 1:1000 A1 Project No. Drawn By 18165 ΒE CAD Reference 19/05/22 6:23:16 PM

Title

MARIST CATHOLIC COLLEGE NORTH SHORE MASTERPLAN

Project



Client CARMICHAEL TOMPKINS PROPERTY GROUP / SYDNEY CATHOLIC SCHOOLS

MK Architecture 64 Kent Street NSW 2000 ephone ()2 9299 ()4 02 9299 040 √ 25 082 956 929





Description SSDA SUBMISSION FORMAL SSDA SUBMISSION SSDA RESPONSE TO SUBMISSIONS SSDA RESPONSE TO SUBMISSIONS 2

Issue

Date

17/12/20

05/02/21

27/08/21

20/05/22

GFA CALCULATION	
ame	Area
	I
BASEMENT	
	162.01 m²
	1651.59 m²
	1813.61 m <sup>2</sup>
GROUND	
	222.78 m <sup>2</sup>
	422.53 m <sup>2</sup>
	54.19 m <sup>2</sup>
	379.60 m <sup>2</sup>
	323.71 m <sup>2</sup>
	289.83 m <sup>2</sup>
	1066.97 m <sup>2</sup>
	367.07 m <sup>2</sup>
	847.30 m <sup>2</sup>
	779.36 m <sup>2</sup>
	301.39 m <sup>2</sup>
	5054.73 m <sup>2</sup>
LEVEL 1	700.04 m2
	792.64 m <sup>2</sup>
	844.38 m <sup>2</sup>
	574.07 m <sup>2</sup>
	297.86 m <sup>2</sup>
	849.18 m <sup>2</sup>
	37.16 m <sup>2</sup>
	390.39 m <sup>2</sup>
	731.86 m <sup>2</sup>
	1046.33 m <sup>2</sup>
	280.39 m <sup>2</sup>
	5844.26 m <sup>2</sup>
LEVEL 2	2344.50 m²
	1297.96 m <sup>2</sup>
	200.85 m <sup>2</sup>
	200.85 m <sup>2</sup>
	7.01 m <sup>2</sup>
	183.49 m²
	340.98 m <sup>2</sup>
	4396.39 m <sup>2</sup>
LEVEL 3	4090.09 11
	2229.78 m²
	55.92 m <sup>2</sup>
	249.84 m <sup>2</sup>
	2535.54 m <sup>2</sup>
LEVEL 4	

4.32 m<sup>2</sup>

123.03 m²

127.35 m<sup>2</sup>

19771.87 m²