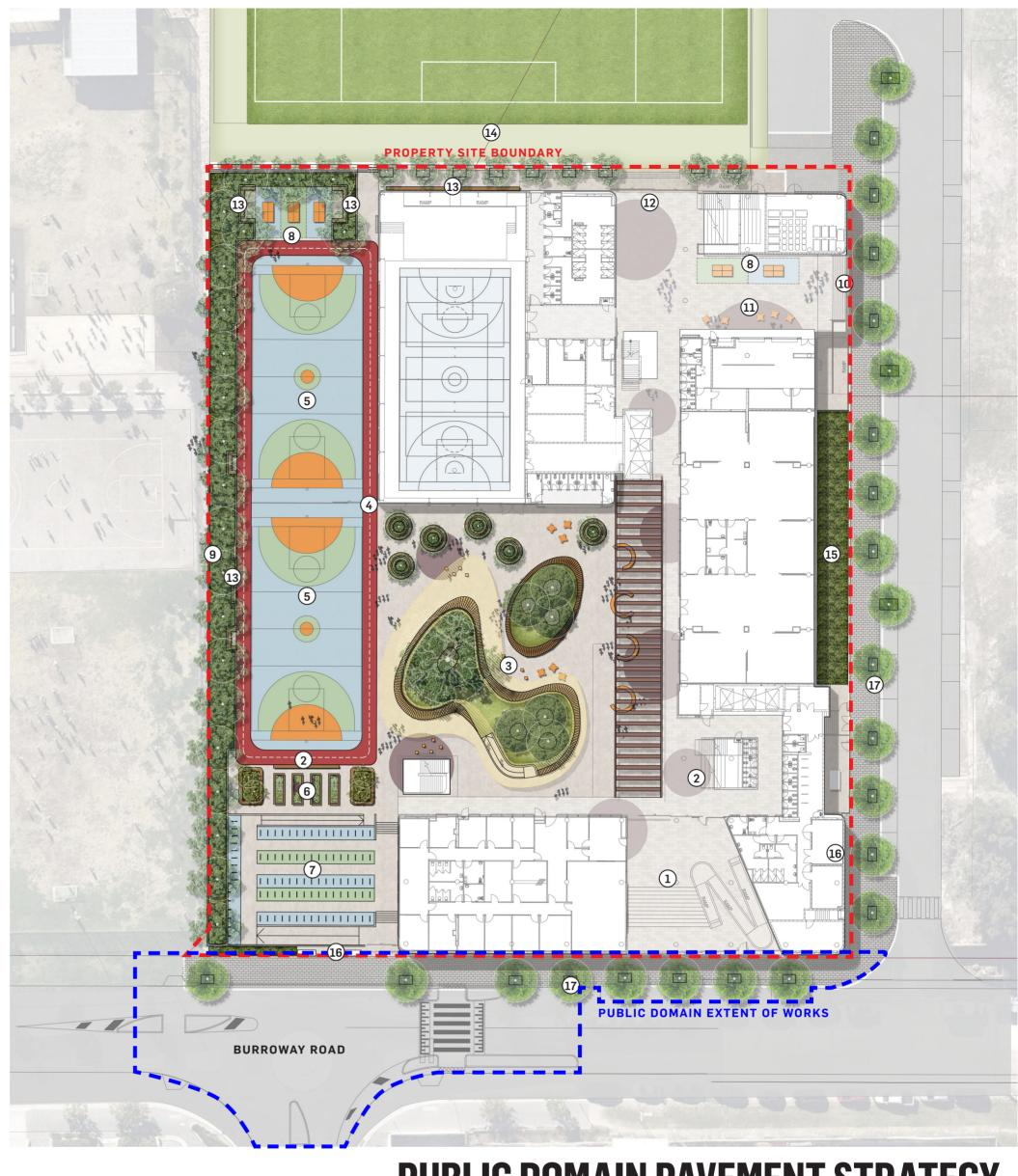
# LANDSCAPE CONCEPT **DESIGN PLAN**

### **GROUND FLOOR**

#### **LEGEND:**

- 1 Main Arrival
- 2 Amphitheatre Seating
- 3 Central Courtyard
- 4 Running Track
- 5 Sports Courts
- 6 First Nations Productive Garden
- 7 Bicycle + Scooter Stands / Parking
- 8 Table Tennis
- 9 Ecological Planting Corridor
- (10) Community Arrival
- (11) COLA Break Out Area
- (12) Northern Access
- (13) Seating Bench
- (14) Multi Purpose Sports Field
- 15 Planting Buffer
- **16** Services
- (17) Indicative Street Tree Planting



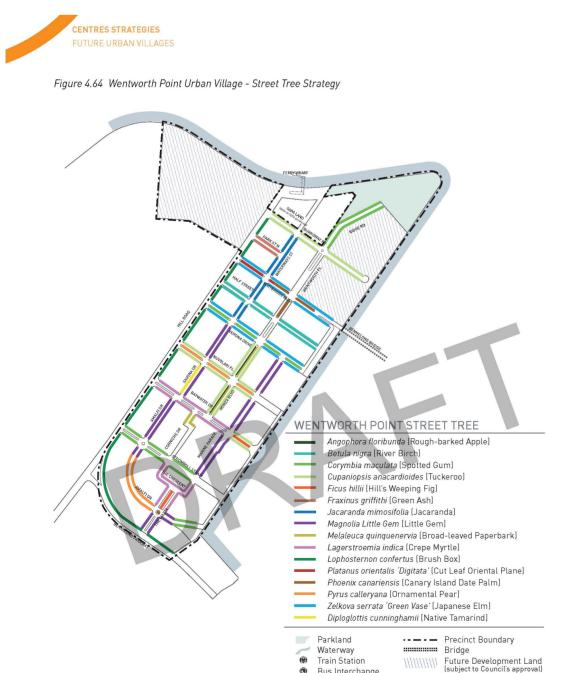


CENTRES STRATEGIES

**FUTURE URBAN VILLAGES** 

## **STREET TREES STRATEGY**

EXERT FROM DRAFT CITY OF PARRAMATTA WENTWORTH POINT PUBLIC DOMAIN GUIDELINES (JULY 2019)



### **BURROWAY ROAD**



**CUPANIOPSIS ANACARDOIDES** 

## **PROPOSED EASTERN ROAD**

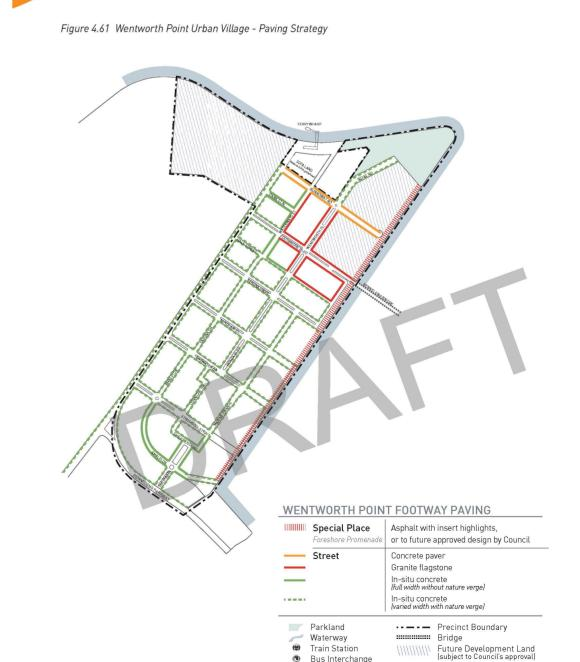


**CUPANIOPSIS ANACARDOIDES** 



**PUBLIC DOMAIN PAVEMENT STRATEGY** 

EXERT FROM DRAFT CITY OF PARRAMATTA WENTWORTH POINT PUBLIC DOMAIN GUIDELINES (JULY 2019)



### **BURROWAY ROAD + PROPOSED EASTERN ROAD**

Figure 4.63 Wentworth Point Urban Village - Paving Material Palette Main body - use of concrete pavers for consistency of appearance, high Street Footpath quality finish and durability. Use of smaller unit size concrete Concrete paver on vehicle crossing, kerb

ramp to match the footpath treatment.

Paver







